APPENDIX F EDR Radius Map (October 6, 2021)

Heacock Parking Lot

Heacock St/Perris Valley Channel Moreno Valley, CA 92551

Inquiry Number: 6691976.2s

October 06, 2021

The EDR Radius Map™ Report with GeoCheck®



6 Armstrong Road, 4th floor Shelton, CT 06484 Toll Free: 800.352.0050 www.edrnet.com

TABLE OF CONTENTS

SECTION	PAGE
Executive Summary	ES1
Overview Map.	2
Detail Map.	3
Map Findings Summary	4
Map Findings.	9
Orphan Summary	86
Government Records Searched/Data Currency Tracking	GR-1
GEOCHECK ADDENDUM	
Physical Setting Source Addendum	A-1
Physical Setting Source Summary	A-2
Physical Setting SSURGO Soil Map.	A-5
Physical Setting Source Map	A-13
Physical Setting Source Map Findings.	A-15
Physical Setting Source Records Searched	PSGR-1

Thank you for your business.Please contact EDR at 1-800-352-0050 with any questions or comments.

Disclaimer - Copyright and Trademark Notice

This Report contains certain information obtained from a variety of public and other sources reasonably available to Environmental Data Resources, Inc. It cannot be concluded from this Report that coverage information for the target and surrounding properties does not exist from other sources. NO WARRANTY EXPRESSED OR IMPLIED, IS MADE WHATSOEVER IN CONNECTION WITH THIS REPORT. ENVIRONMENTAL DATA RESOURCES, INC. SPECIFICALLY DISCLAIMS THE MAKING OF ANY SUCH WARRANTIES, INCLUDING WITHOUT LIMITATION, MERCHANTABILITY OR FITNESS FOR A PARTICULAR USE OR PURPOSE. ALL RISK IS ASSUMED BY THE USER. IN NO EVENT SHALL ENVIRONMENTAL DATA RESOURCES, INC. BE LIABLE TO ANYONE, WHETHER ARISING OUT OF ERRORS OR OMISSIONS, NEGLIGENCE, ACCIDENT OR ANY OTHER CAUSE, FOR ANY LOSS OF DAMAGE, INCLUDING, WITHOUT LIMITATION, SPECIAL, INCIDENTAL, CONSEQUENTIAL, OR EXEMPLARY DAMAGES. ANY LIABILITY ON THE PART OF ENVIRONMENTAL DATA RESOURCES, INC. IS STRICTLY LIMITED TO A REFUND OF THE AMOUNT PAID FOR THIS REPORT. Purchaser accepts this Report "AS IS". Any analyses, estimates, ratings, environmental risk levels or risk codes provided in this Report are provided for illustrative purposes only, and are not intended to provide, nor should they be interpreted as providing any facts regarding, or prediction or forecast of, any environmental risk for any property. Only a Phase I Environmental Site Assessment performed by an environmental professional can provide information regarding the environmental risk for any property. Additionally, the information provided in this Report is not to be construed as legal advice.

Copyright 2020 by Environmental Data Resources, Inc. All rights reserved. Reproduction in any media or format, in whole or in part, of any report or map of Environmental Data Resources, Inc., or its affiliates, is prohibited without prior written permission.

EDR and its logos (including Sanborn and Sanborn Map) are trademarks of Environmental Data Resources, Inc. or its affiliates. All other trademarks used herein are the property of their respective owners.

A search of available environmental records was conducted by Environmental Data Resources, Inc (EDR). The report was designed to assist parties seeking to meet the search requirements of EPA's Standards and Practices for All Appropriate Inquiries (40 CFR Part 312), the ASTM Standard Practice for Environmental Site Assessments (E 1527-13), the ASTM Standard Practice for Environmental Site Assessments for Forestland or Rural Property (E 2247-16), the ASTM Standard Practice for Limited Environmental Due Diligence: Transaction Screen Process (E 1528-14) or custom requirements developed for the evaluation of environmental risk associated with a parcel of real estate.

TARGET PROPERTY INFORMATION

ADDRESS

HEACOCK ST/PERRIS VALLEY CHANNEL MORENO VALLEY, CA 92551

COORDINATES

Latitude (North): 33.8597830 - 33° 51' 35.21" Longitude (West): 117.2434000 - 117° 14' 36.24"

Universal Tranverse Mercator: Zone 11 UTM X (Meters): 477485.2 UTM Y (Meters): 3746441.8

Elevation: 1476 ft. above sea level

USGS TOPOGRAPHIC MAP ASSOCIATED WITH TARGET PROPERTY

Target Property Map: 5641330 PERRIS, CA

Version Date: 2012

Northeast Map: 5641326 SUNNYMEAD, CA

Version Date: 2012

Southwest Map: 5641324 STEELE PEAK, CA

Version Date: 2012

Northwest Map: 5641312 RIVERSIDE EAST, CA

Version Date: 2012

AERIAL PHOTOGRAPHY IN THIS REPORT

Portions of Photo from: 20140527, 20140603

Source: USDA

MAPPED SITES SUMMARY

Target Property Address:
HEACOCK ST/PERRIS VALLEY CHANNEL
MORENO VALLEY, CA 92551

Click on Map ID to see full detail.

MAP ID	SITE NAME	ADDRESS	DATABASE ACRONYMS	RELATIVE ELEVATION	DIST (ft. & mi.) DIRECTION
Reg	MARCH AIR FORCE BASE		DOD	Same	132, 0.025, West
Reg	MARCH AIR FORCE BASE	22 CSG/CC	NPL, SEMS, RCRA-LQG, US ENG CONTROLS, US INST	Same	145, 0.027, West
A1	MARCH AIR FORCE BASE		CA BOND EXP. PLAN	Higher	3208, 0.608, North
A2	MARCH AIR RESERVE BA	3,545 ACRES; EAST OF	ENVIROSTOR, HIST Cal-Sites	Higher	3208, 0.608, North

TARGET PROPERTY SEARCH RESULTS

The target property was not listed in any of the databases searched by EDR.

DATABASES WITH NO MAPPED SITES

No mapped sites were found in EDR's search of available ("reasonably ascertainable ") government records either on the target property or within the search radius around the target property for the following databases:

STANDARD ENVIRONMENTAL RECORDS

Federal NPL site list	
	Proposed National Priority List Sites
NPL LIENS	- Federal Superfund Liens
Federal Delisted NPL site li	st
Delisted NPL	National Priority List Deletions
Federal CERCLIS list	
FEDERAL FACILITY	Federal Facility Site Information listing
Federal CERCLIS NFRAP s	ite list
SEMS-ARCHIVE	Superfund Enterprise Management System Archive
Federal RCRA CORRACTS	footblee lief
CORRACTS	Corrective Action Report
Federal RCRA non-CORRA	CTS TSD facilities list
RCRA-TSDF	RCRA - Treatment, Storage and Disposal
Federal RCRA generators li	ist
_	
	RCRA - Small Quantity Generators RCRA - Very Small Quantity Generators (Formerly Conditionally Exempt Small Quantity
NONA-VOQO	Generators)
Federal institutional contro	Is / engineering controls registries
LUCIO	Land Use Control Information System
Federal ERNS list	
ERNS	Emergency Response Notification System

State- and tribal - equivalent NPL

RESPONSE...... State Response Sites

State and tribal landfill and/or solid waste disposal site lists

SWF/LF..... Solid Waste Information System

State and tribal leaking storage tank lists

LUST...... Geotracker's Leaking Underground Fuel Tank Report INDIAN LUST..... Leaking Underground Storage Tanks on Indian Land

CPS-SLIC..... Statewide SLIC Cases

State and tribal registered storage tank lists

FEMA UST..... Underground Storage Tank Listing

UST..... Active UST Facilities

AST..... Aboveground Petroleum Storage Tank Facilities

INDIAN UST...... Underground Storage Tanks on Indian Land

State and tribal voluntary cleanup sites

..... Voluntary Cleanup Program Properties

INDIAN VCP..... Voluntary Cleanup Priority Listing

State and tribal Brownfields sites

BROWNFIELDS..... Considered Brownfieds Sites Listing

ADDITIONAL ENVIRONMENTAL RECORDS

Local Brownfield lists

US BROWNFIELDS..... A Listing of Brownfields Sites

Local Lists of Landfill / Solid Waste Disposal Sites

WMUDS/SWAT..... Waste Management Unit Database

SWRCY...... Recycler Database

HAULERS...... Registered Waste Tire Haulers Listing

INDIAN ODI...... Report on the Status of Open Dumps on Indian Lands

ODI Open Dump Inventory
DEBRIS REGION 9. Torres Martinez Reservation Illegal Dump Site Locations

IHS OPEN DUMPS..... Open Dumps on Indian Land

Local Lists of Hazardous waste / Contaminated Sites

US HIST CDL..... Delisted National Clandestine Laboratory Register

SCH..... School Property Evaluation Program

CDL...... Clandestine Drug Labs Toxic Pits...... Toxic Pits Cleanup Act Sites CERS HAZ WASTE...... CERS HAZ WASTE

Local Lists of Registered Storage Tanks

SWEEPS UST..... SWEEPS UST Listing

HIST UST Hazardous Substance Storage Container Database

CERS TANKS...... California Environmental Reporting System (CERS) Tanks

CA FID UST..... Facility Inventory Database

Local Land Records

LIENS Environmental Liens Listing
LIENS 2 CERCLA Lien Information
DEED Deed Restriction Listing

Records of Emergency Release Reports

HMIRS..... Hazardous Materials Information Reporting System CHMIRS..... California Hazardous Material Incident Report System

Other Ascertainable Records

RCRA NonGen / NLR....... RCRA - Non Generators / No Longer Regulated

FUDS..... Formerly Used Defense Sites

SCRD DRYCLEANERS...... State Coalition for Remediation of Drycleaners Listing

US FIN ASSUR_____ Financial Assurance Information

EPA WATCH LIST..... EPA WATCH LIST

2020 COR ACTION....... 2020 Corrective Action Program List

TSCA...... Toxic Substances Control Act

TRIS...... Toxic Chemical Release Inventory System

RAATS...... RCRA Administrative Action Tracking System

ICIS...... Integrated Compliance Information System

Act)/TSCA (Toxic Substances Control Act)
Material Licensing Tracking System

COAL ASH DOE...... Steam-Electric Plant Operation Data

COAL ASH EPA..... Coal Combustion Residues Surface Impoundments List

PCB TRANSFORMER...... PCB Transformer Registration Database

RADINFO...... Radiation Information Database

HIST FTTS..... FIFRA/TSCA Tracking System Administrative Case Listing

DOT OPS..... Incident and Accident Data

CONSENT..... Superfund (CERCLA) Consent Decrees

INDIAN RESERV..... Indian Reservations

FUSRAP..... Formerly Utilized Sites Remedial Action Program

UMTRA..... Uranium Mill Tailings Sites

LEAD SMELTERS..... Lead Smelter Sites

US AIRS...... Aerometric Information Retrieval System Facility Subsystem

US MINES..... Mines Master Index File ABANDONED MINES..... Abandoned Mines

FINDS_____Facility Index System/Facility Registry System

UXO...... Unexploded Ordnance Sites

DOCKET HWC..... Hazardous Waste Compliance Docket Listing ECHO..... Enforcement & Compliance History Information

FUELS PROGRAM...... EPA Fuels Program Registered Listing
Cortese....... "Cortese" Hazardous Waste & Substances Sites List
CUPA Listings....... CUPA Resources List DRYCLEANERS..... Cleaner Facilities

EMI..... Emissions Inventory Data ENF..... Enforcement Action Listing

Financial Assurance Information Listing

HAZNET..... Facility and Manifest Data

ICE.....ICE

HIST CORTESE..... Hazardous Waste & Substance Site List HWP..... EnviroStor Permitted Facilities Listing

HWT...... Registered Hazardous Waste Transporter Database

MINES..... Mines Site Location Listing

MWMP..... Medical Waste Management Program Listing

NPDES Permits Listing

PEST LIC..... Pesticide Regulation Licenses Listing PROC..... Certified Processors Database

Notify 65..... Proposition 65 Records

UIC Listing

WDS...... Waste Discharge System

WIP..... Well Investigation Program Case List MILITARY PRIV SITES..... MILITARY PRIV SITES (GEOTRACKER)

PROJECT.....PROJECT (GEOTRACKER)

WDR...... Waste Discharge Requirements Listing CIWQS_____California Integrated Water Quality System

CERS..... CERS

NON-CASE INFO...... NON-CASE INFO (GEOTRACKER) OTHER OIL GAS...... OTHER OIL & GAS (GEOTRACKER)
PROD WATER PONDS...... PROD WATER PONDS (GEOTRACKER) SAMPLING POINT..... SAMPLING POINT (GEOTRACKER) WELL STIM PROJ...... Well Stimulation Project (GEOTRACKER)

MINES MRDS..... Mineral Resources Data System HWTS..... Hazardous Waste Tracking System

EDR HIGH RISK HISTORICAL RECORDS

EDR Exclusive Records

EDR MGP..... EDR Proprietary Manufactured Gas Plants EDR Hist Auto_____ EDR Exclusive Historical Auto Stations EDR Hist Cleaner EDR Exclusive Historical Cleaners

EDR RECOVERED GOVERNMENT ARCHIVES

Exclusive Recovered Govt. Archives

RGA LF...... Recovered Government Archive Solid Waste Facilities List

RGA LUST...... Recovered Government Archive Leaking Underground Storage Tank

SURROUNDING SITES: SEARCH RESULTS

Surrounding sites were identified in the following databases.

Elevations have been determined from the USGS Digital Elevation Model and should be evaluated on a relative (not an absolute) basis. Relative elevation information between sites of close proximity should be field verified. Sites with an elevation equal to or higher than the target property have been differentiated below from sites with an elevation lower than the target property.

Page numbers and map identification numbers refer to the EDR Radius Map report where detailed data on individual sites can be reviewed.

Sites listed in **bold italics** are in multiple databases.

Unmappable (orphan) sites are not considered in the foregoing analysis.

STANDARD ENVIRONMENTAL RECORDS

Federal NPL site list

NPL: Also known as Superfund, the National Priority List database is a subset of CERCLIS and identifies over 1,200 sites for priority cleanup under the Superfund program. The source of this database is the U.S. EPA.

A review of the NPL list, as provided by EDR, and dated 07/29/2021 has revealed that there is 1 NPL site within approximately 1 mile of the target property.

Equal/Higher Elevation	Address	Direction / Distance	Map ID	Page
MARCH AIR FORCE BASE Cerclis ID:: 902761 EPA Id: CA4570024527	22 CSG/CC	W 0 - 1/8 (0.027 mi.)	0	9

Federal CERCLIS list

SEMS: SEMS (Superfund Enterprise Management System) tracks hazardous waste sites, potentially hazardous waste sites, and remedial activities performed in support of EPA's Superfund Program across the United States. The list was formerly know as CERCLIS, renamed to SEMS by the EPA in 2015. The list contains data on potentially hazardous waste sites that have been reported to the USEPA by states, municipalities, private companies and private persons, pursuant to Section 103 of the Comprehensive Environmental Response, Compensation, and Liability Act (CERCLA). This dataset also contains sites which are either proposed to or on the National Priorities List (NPL) and the sites which are in the screening and assessment phase for possible inclusion on the NPL.

A review of the SEMS list, as provided by EDR, and dated 07/29/2021 has revealed that there is 1 SEMS site within approximately 0.5 miles of the target property.

Equal/Higher Elevation	Address	Direction / Distance	Map ID	Page
MARCH AIR FORCE BASE Site ID: 0902761	22 CSG/CC	W 0 - 1/8 (0.027 mi.)	0	9
EPA Id: CA4570024527				

Federal RCRA generators list

RCRA-LQG: RCRAInfo is EPA's comprehensive information system, providing access to data supporting the Resource Conservation and Recovery Act (RCRA) of 1976 and the Hazardous and Solid Waste Amendments (HSWA) of 1984. The database includes selective information on sites which generate, transport, store, treat and/or dispose of hazardous waste as defined by the Resource Conservation and Recovery Act (RCRA). Large quantity generators (LQGs) generate over 1,000 kilograms (kg) of hazardous waste, or over 1 kg of acutely hazardous waste per month.

A review of the RCRA-LQG list, as provided by EDR, and dated 03/22/2021 has revealed that there is 1 RCRA-LQG site within approximately 0.25 miles of the target property.

Equal/Higher Elevation	Address	Direction / Distance	Map ID	Page
MARCH AIR FORCE BASE	22 CSG/CC	W 0 - 1/8 (0.027 mi.)	0	9

Federal institutional controls / engineering controls registries

US ENG CONTROLS: A listing of sites with engineering controls in place.

A review of the US ENG CONTROLS list, as provided by EDR, and dated 05/17/2021 has revealed that there is 1 US ENG CONTROLS site within approximately 0.5 miles of the target property.

Equal/Higher Elevation	Address	Direction / Distance	Map ID	Page
MARCH AIR FORCE BASE	22 CSG/CC	W 0 - 1/8 (0.027 mi.)	0	9
EPA ID:: CA4570024527				
FPA ID:: CA4570024527				

US INST CONTROLS: A listing of sites with institutional controls in place. Institutional controls include administrative measures, such as groundwater use restrictions, construction restrictions, property use restrictions, and post remediation care requirements intended to prevent exposure to contaminants remaining on site. Deed restrictions are generally required as part of the institutional controls.

A review of the US INST CONTROLS list, as provided by EDR, and dated 05/17/2021 has revealed that there is 1 US INST CONTROLS site within approximately 0.5 miles of the target property.

Equal/Higher Elevation	Address	Direction / Distance	Map ID	Page
MARCH AIR FORCE BASE	22 CSG/CC	W 0 - 1/8 (0.027 mi.)	0	9
EPA ID:: CA4570024527				

State- and tribal - equivalent CERCLIS

ENVIROSTOR: The Department of Toxic Substances Control's (DTSC's) Site Mitigation and Brownfields Reuse Program's (SMBRP's) EnviroStor database identifies sites that have known contamination or sites for which there may be reasons to investigate further. The database includes the following site types: Federal Superfund sites (National Priorities List (NPL)); State Response, including Military Facilities and State

Superfund; Voluntary Cleanup; and School sites. EnviroStor provides similar information to the information that was available in CalSites, and provides additional site information, including, but not limited to, identification of formerly-contaminated properties that have been released for reuse, properties where environmental deed restrictions have been recorded to prevent inappropriate land uses, and risk characterization information that is used to assess potential impacts to public health and the environment at contaminated sites.

A review of the ENVIROSTOR list, as provided by EDR, and dated 04/23/2021 has revealed that there is 1 ENVIROSTOR site within approximately 1 mile of the target property.

Equal/Higher Elevation	Address	Direction / Distance	Map ID	Page
MARCH AIR RESERVE BA	3,545 ACRES; EAST OF	N 1/2 - 1 (0.608 mi.)	A2	47
Facility Id: 33970004 Status: Active				

ADDITIONAL ENVIRONMENTAL RECORDS

Local Lists of Hazardous waste / Contaminated Sites

HIST Cal-Sites: Formerly known as ASPIS, this database contains both known and potential hazardous substance sites. The source is the California Department of Toxic Substance Control. No longer updated by the state agency. It has been replaced by ENVIROSTOR.

A review of the HIST Cal-Sites list, as provided by EDR, and dated 08/08/2005 has revealed that there is 1 HIST Cal-Sites site within approximately 1 mile of the target property.

Equal/Higher Elevation	Address	Direction / Distance	Map ID	Page
MARCH AIR RESERVE BA	3,545 ACRES; EAST OF	N 1/2 - 1 (0.608 mi.)	A2	47

Other Ascertainable Records

DOD: Consists of federally owned or administered lands, administered by the Department of Defense, that have any area equal to or greater than 640 acres of the United States, Puerto Rico, and the U.S. Virgin Islands.

A review of the DOD list, as provided by EDR, and dated 12/31/2005 has revealed that there is 1 DOD site within approximately 1 mile of the target property.

Equal/Higher Elevation	Address	Direction / Distance	Map ID	Page
MARCH AIR FORCE BASE		W 0 - 1/8 (0.025 mi.)	0	9

ROD: Record of Decision. ROD documents mandate a permanent remedy at an NPL (Superfund) site containing technical and health information to aid the cleanup.

A review of the ROD list, as provided by EDR, and dated 07/29/2021 has revealed that there is 1 ROD site within approximately 1 mile of the target property.

Equal/Higher Elevation	Address	Direction / Distance	Map ID	Page
MARCH AIR FORCE BASE	22 CSG/CC	W 0 - 1/8 (0.027 mi.)	0	9

EPA ID:: CA4570024527


CA BOND EXP. PLAN: Department of Health Services developed a site-specific expenditure plan as the basis for an appropriation of Hazardous Substance Cleanup Bond Act funds. It is not updated.

A review of the CA BOND EXP. PLAN list, as provided by EDR, and dated 01/01/1989 has revealed that there is 1 CA BOND EXP. PLAN site within approximately 1 mile of the target property.

Equal/Higher Elevation	Address	Direction / Distance	Map ID	Page
MARCH AIR FORCE BASE		N 1/2 - 1 (0.608 mi.)	A1	46

Due to poor or inadequate address information, the following sites were not mapped. Count: 1 records.						
Site Name	Database(s)					
FUTURE TRUCK TERMINAL	CPS-SLIC					

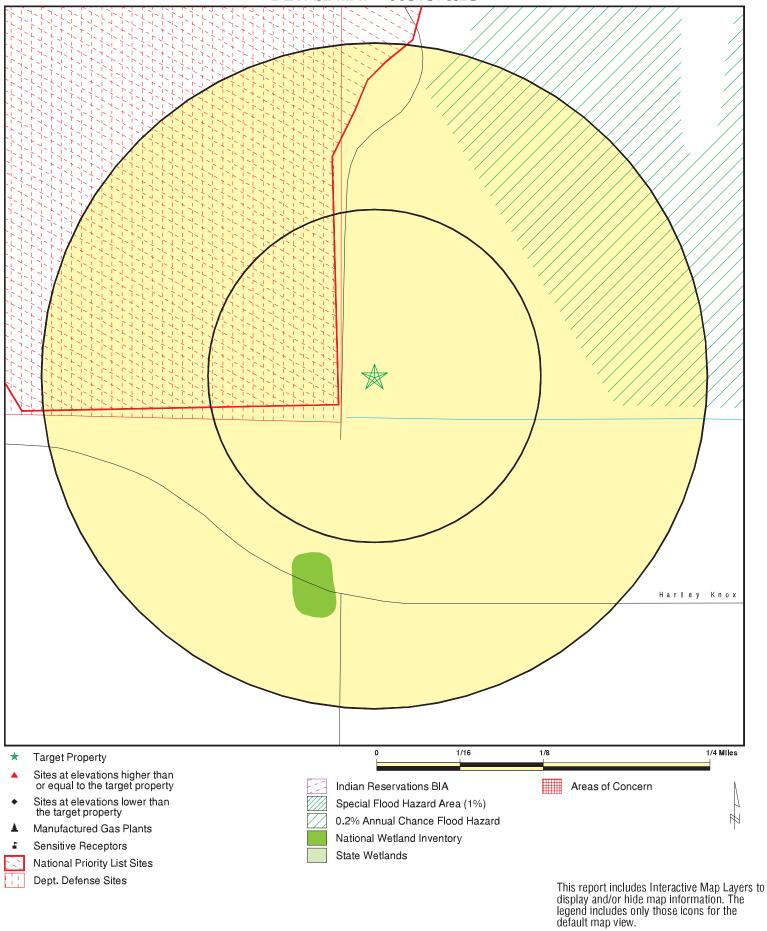
OVERVIEW MAP - 6691976.2S



SITE NAME: Heacock Parking Lot
ADDRESS: Heacock St/Perris Valley Channel
Moreno Velley CA 92551 CLIENT: CASC Engineering and Consulting CONTACT: Chris Sidor

INQUIRY#: 6691976.2s LAT/LONG: 33.859783 / 117.2434 DATE: October 06, 2021 1:47 pm

DETAIL MAP - 6691976.2S



SITE NAME: Heacock Parking Lot
ADDRESS: Heacock St/Perris Valley Channel
Moreno Valley CA 92551
LAT/LONG: 33.859783 / 117.2434

CLIENT: CASC Engineering and Consulting
CONTACT: Chris Sidor
INQUIRY #: 6691976.2s
DATE: October 06, 2021 1:49 pm

Database	Search Distance (Miles)	Target Property	< 1/8	1/8 - 1/4	1/4 - 1/2	1/2 - 1	> 1	Total Plotted
STANDARD ENVIRONMENT	TAL RECORDS							
Federal NPL site list								
NPL Proposed NPL NPL LIENS	1.000 1.000 1.000		1 0 0	0 0 0	0 0 0	0 0 0	NR NR NR	1 0 0
Federal Delisted NPL sit	e list							
Delisted NPL	1.000		0	0	0	0	NR	0
Federal CERCLIS list								
FEDERAL FACILITY SEMS	0.500 0.500		0 1	0 0	0 0	NR NR	NR NR	0 1
Federal CERCLIS NFRA	P site list							
SEMS-ARCHIVE	0.500		0	0	0	NR	NR	0
Federal RCRA CORRAC	TS facilities li	st						
CORRACTS	1.000		0	0	0	0	NR	0
Federal RCRA non-COR	RACTS TSD f	acilities list						
RCRA-TSDF	0.500		0	0	0	NR	NR	0
Federal RCRA generator	rs list							
RCRA-LQG RCRA-SQG RCRA-VSQG	0.250 0.250 0.250		1 0 0	0 0 0	NR NR NR	NR NR NR	NR NR NR	1 0 0
Federal institutional con engineering controls reg								
LUCIS US ENG CONTROLS US INST CONTROLS	0.500 0.500 0.500		0 1 1	0 0 0	0 0 0	NR NR NR	NR NR NR	0 1 1
Federal ERNS list								
ERNS	TP		NR	NR	NR	NR	NR	0
State- and tribal - equiva	lent NPL							
RESPONSE	1.000		0	0	0	0	NR	0
State- and tribal - equiva	lent CERCLIS	3						
ENVIROSTOR	1.000		0	0	0	1	NR	1
State and tribal landfill a solid waste disposal site								
SWF/LF	0.500		0	0	0	NR	NR	0
State and tribal leaking	storage tank l	ists						
LUST	0.500		0	0	0	NR	NR	0

Database	Search Distance (Miles)	Target Property	< 1/8	1/8 - 1/4	1/4 - 1/2	1/2 - 1	> 1	Total Plotted
INDIAN LUST CPS-SLIC	0.500 0.500		0 0	0	0	NR NR	NR NR	0
State and tribal registere		nk lists	Ü	Ü	Ü	1411	1411	Ü
FEMA UST UST AST INDIAN UST	0.250 0.250 0.250 0.250 0.250		0 0 0 0	0 0 0 0	NR NR NR NR	NR NR NR NR	NR NR NR NR	0 0 0
State and tribal voluntary		es						
VCP INDIAN VCP	0.500 0.500		0 0	0 0	0 0	NR NR	NR NR	0 0
State and tribal Brownfie	elds sites							
BROWNFIELDS	0.500		0	0	0	NR	NR	0
ADDITIONAL ENVIRONMEN	TAL RECORDS	<u>s</u>						
Local Brownfield lists								
US BROWNFIELDS	0.500		0	0	0	NR	NR	0
Local Lists of Landfill / S Waste Disposal Sites	Solid							
WMUDS/SWAT SWRCY HAULERS INDIAN ODI ODI DEBRIS REGION 9 IHS OPEN DUMPS	0.500 0.500 TP 0.500 0.500 0.500 0.500		0 0 NR 0 0 0	0 0 NR 0 0 0	0 0 NR 0 0 0	NR NR NR NR NR NR	NR NR NR NR NR NR	0 0 0 0 0 0
Local Lists of Hazardous Contaminated Sites	s waste /							
US HIST CDL HIST Cal-Sites SCH CDL Toxic Pits CERS HAZ WASTE US CDL PFAS	TP 1.000 0.250 TP 1.000 0.250 TP 0.500		NR 0 0 NR 0 0 NR 0	NR 0 0 NR 0 0 NR	NR 0 NR NR 0 NR NR	NR 1 NR NR 0 NR NR NR	NR NR NR NR NR NR NR	0 1 0 0 0 0 0
Local Lists of Registered	l Storage Tar	iks						
SWEEPS UST HIST UST CERS TANKS CA FID UST	0.250 0.250 0.250 0.250		0 0 0 0	0 0 0 0	NR NR NR NR	NR NR NR NR	NR NR NR NR	0 0 0 0
Local Land Records								
LIENS	TP		NR	NR	NR	NR	NR	0

Database	Search Distance (Miles)	Target Property	< 1/8	1/8 - 1/4	1/4 - 1/2	1/2 - 1	> 1	Total Plotted
LIENS 2 DEED	TP 0.500		NR 0	NR 0	NR 0	NR NR	NR NR	0 0
Records of Emergency I	Release Repo	rts						
HMIRS CHMIRS LDS MCS SPILLS 90	TP TP TP TP TP		NR NR NR NR NR	NR NR NR NR NR	NR NR NR NR NR	NR NR NR NR NR	NR NR NR NR NR	0 0 0 0
Other Ascertainable Rec	ords							
RCRA NonGen / NLR FUDS DOD SCRD DRYCLEANERS US FIN ASSUR EPA WATCH LIST 2020 COR ACTION TSCA TRIS SSTS ROD RMP RAATS PRP PADS ICIS FTTS MLTS COAL ASH DOE COAL ASH EPA PCB TRANSFORMER RADINFO HIST FTTS DOT OPS CONSENT INDIAN RESERV FUSRAP UMTRA LEAD SMELTERS US MINES ABANDONED MINES	0.250 1.000 1.000 0.500 TP TP 0.250 TP TP TP 1.000 TP		0 0 1 0 RR 0 RR 1 RR RR RR RR NR 0 RR NR 0 0 0 0 RR 0 0 0 0	0 0 0 0 RR 0 RR 0 RR RR RR RR RR O RR RR O O O O	NROOORR RROR OR RRRRRRR NROOOORRR NROOONRRR NR	NR O O NR NR NR NR O O R R R R R R R R R	NR	0 0 1 0 0 0 0 0 0 0 0 0 0 0 0 0 0 0 0 0
FINDS UXO DOCKET HWC ECHO FUELS PROGRAM CA BOND EXP. PLAN Cortese CUPA Listings	TP 1.000 TP TP 0.250 1.000 0.500 0.250		NR 0 NR NR 0 0	NR 0 NR NR 0 0	NR 0 NR NR NR 0 0	NR 0 NR NR NR 1 NR	NR NR NR NR NR NR NR	0 0 0 0 0 0 1

		Property	< 1/8	1/8 - 1/4	1/4 - 1/2	1/2 - 1	> 1	Total Plotted
DRYCLEANERS	0.250		0	0	NR	NR	NR	0
EMI	TP		NR	NR	NR	NR	NR	0
ENF	TP		NR	NR	NR	NR	NR	0
Financial Assurance	TP		NR	NR	NR	NR	NR	0
HAZNET	TP		NR	NR	NR	NR	NR	0
ICE	TP		NR	NR	NR	NR	NR	0
HIST CORTESE	0.500		0	0	0	NR	NR	0
HWP HWT	1.000 0.250		0 0	0 0	0 NR	0 NR	NR NR	0 0
MINES	0.250		0	0	NR	NR	NR	0
MWMP	0.250		0	0	NR	NR	NR	0
NPDES	TP		NR	NR	NR	NR	NR	Ö
PEST LIC	TP		NR	NR	NR	NR	NR	Ö
PROC	0.500		0	0	0	NR	NR	0
Notify 65	1.000		0	0	0	0	NR	0
UIC	TP			NR	NR		NR	0
UIC GEO								0
								0
_								0
								0
								0
								0 0
								0
								0
	TP		NR		NR			Ö
OTHER OIL GAS	TP		NR	NR	NR	NR	NR	0
PROD WATER PONDS	TP		NR	NR	NR	NR	NR	0
SAMPLING POINT	TP		NR	NR	NR	NR	NR	0
WELL STIM PROJ			NR		NR	NR		0
								0
HWTS	TP		NR	NR	NR	NR	NR	0
EDR HIGH RISK HISTORICA	AL RECORDS							
EDR Exclusive Records								
EDR MGP	1.000		0	0	0	0	NR	0
EDR Hist Auto	0.125		0	NR	NR	NR	NR	0
EDR Hist Cleaner	0.125		0	NR	NR	NR	NR	0
EDR RECOVERED GOVERN	IMENT ARCHIV	/ES						
Exclusive Recovered Go	vt. Archives							
			NID	ND	ND	NID	ND	0
_								0 0
NGA LUST	IF		INL	INIX	INE	INE	INIX	U
- Totals		0	7	0	0	3	0	10
PROC Notify 65 UIC UIC GEO WASTEWATER PITS WDS WIP MILITARY PRIV SITES PROJECT WDR CIWQS CERS NON-CASE INFO OTHER OIL GAS PROD WATER PONDS SAMPLING POINT WELL STIM PROJ MINES MRDS HWTS EDR HIGH RISK HISTORICA EDR Exclusive Records EDR MGP EDR Hist Auto EDR Hist Cleaner EDR RECOVERED GOVERN EXClusive Recovered Go RGA LF RGA LUST	0.500 1.000 TP TP 0.500 TP 0.250 TP		0 0 NR NR O RR NR	O O NR O NO NR	O O NR O NR NR R R R R R R R R R R R R R	NR O R R R R R R R R R R R R R R R R R R	NR N	

Search

Distance (Miles)

Target Property

< 1/8 1/8 - 1/4

1/4 - 1/2

1/2 - 1

> 1

Total Plotted

NOTES:

Database

TP = Target Property

NR = Not Requested at this Search Distance

Sites may be listed in more than one database

Direction Distance

Elevation Site Database(s) EPA ID Number

DOD MARCH AIR FORCE BASE (CLOSED) DOD CUSA143538
Region N/A

West < 1/8 132 ft.

MARCH AIR FORCE BASE (CLO (County), CA

DOD:
Feature 1: Air Force DOD
Feature 2: Not reported
Feature 3: Not reported

URL: Not reported

Name 1: March Air Force Base (Closed)

Name 2: Not reported Name 3: Not reported

State: CA DOD Site: Yes

Tile name: CARIVERSIDE

 NPL
 MARCH AIR FORCE BASE
 NPL
 1000169261

 Region
 22 CSG/CC
 SEMS
 CA4570024527

West RIVERSIDE, CA 92518 RCRA-LQG < 1/8 US ENG CONTROLS 145 ft. US INST CONTROLS

JS INST CONTROLS ROD PRP **EDR ID Number**

NPL:

EPA Region: 9

EPA ID: CA4570024527

Site ID: 902761

Name: MARCH AIR FORCE BASE

Address: 22 CSG/CC

City,State,Zip: RIVERSIDE, CA 92518

Federal:

Final Date: 1989-11-21 00:00:00

Latitude: 33.906389 Longitude: -117.2557

Site Score: 31.94000000000001

NPL:

NPL Status: Currently on the Final NPL

Substance ID: Not reported CAS Number: Not reported Substance: Not reported Pathway: Not reported Scoring: Not reported

NPL Status: Currently on the Final NPL

Substance ID: A046 CAS Number: 1336-36-3

Substance: POLYCHLORINATED BIPHENYLS Pathway: GROUND WATER PATHWAY

Scoring: 3

NPL Status: Currently on the Final NPL

Substance ID: U210 CAS Number: 127-18-4

Substance: TETRACHLOROETHENE Pathway: GROUND WATER PATHWAY

Scoring: 2

Direction Distance Elevation

on Site Database(s) EPA ID Number

MARCH AIR FORCE BASE (Continued)

1000169261

EDR ID Number

NPL Status: Currently on the Final NPL

Substance ID: U228 CAS Number: 79-01-6

Substance: TRICHLOROETHYLENE (TCE)
Pathway: GROUND WATER PATHWAY

Scoring: 2

Summary Details:

Conditions at proposal July 14, 1989): March Air Force Base MAFB) covers approximately 7,000 acres near Riverside in the Moreno Valley in Riverside County, California. MAFB is adjacent to light industrial, agricultural, and residential areas. Established in 1918 as the Alessandro Aviation Field, MAFB has served as a training base and refueling operations base. Industrial operations including aircraft maintenance and repair) involved use of solvents and disposal of solvent wastes. MAFB is participating in the Installation Restoration Program IRP), established in 1978. Under this program, the Department of Defense seeks to identify, investigate, and clean up contamination from ha ardous materials. As part of IRP, the Air Force investigated 28 potentially contaminated disposal areas. MAFB Well No. 1 on-base was found to be contaminated with trichloroethylene, tetrachloroethylene, and cis-1,2-dichloroethylene at levels that exceed State drinking water standards. It was taken out of service. Soils on the base are contaminated with toluene and ben ene. An estimated 11,600 people obtain drinking water from municipal wells within 3 miles of ha ardous substances on MAFB. The Air Forceis conducting a remedial investigation/ feasibility study RI/FS) to determine the type and extent of contamination at the base and identify alternatives for remedial action. Status November 21. 1989): Field work continues on the RI/FS.

NPL:

NPL Status: Currently on the Final NPL

Category Description: Depth To Aquifer-> 50 And <= 100 Feet

Category Value: 65

NPL Status: Currently on the Final NPL

Category Description: Distance To Nearest Population-> 0 And <= 1/4 Mile

Category Value: 10

NPL:

NPL Name: MARCH AIR FORCE BASE

NPL:

 EPA Region:
 09

 Site ID:
 0902761

 Site Status:
 F

 Federal Site:
 Y

Date Deleted: Not reported
Date Finalized: 11/21/89
Date Proposed: 07/14/89

NPL:

Proposed Date: 07/14/1989
Final Date: 11/21/1989
Deleted Date: Not reported
NPL Status: Final

Direction Distance

Elevation Site Database(s) EPA ID Number

MARCH AIR FORCE BASE (Continued)

1000169261

EDR ID Number

SEMS:

 Site ID:
 0902761

 EPA ID:
 CA4570024527

 Name:
 MARCH AIR FORCE BASE

Address: 22 CSG/CC Address 2: Not reported

City, State, Zip: RIVERSIDE, CA 92518

 Cong District:
 41,43

 FIPS Code:
 06065

 Latitude:
 33.906389

 Longitude:
 -117.255700

FF: Y

NPL: Currently on the Final NPL

Non NPL Status: Not reported

SEMS Detail:

 Region:
 09

 Site ID:
 0902761

 EPA ID:
 CA4570024527

Site Name: MARCH AIR FORCE BASE

 NPL:
 F

 FF:
 Y

 OU:
 00

 Action Code:
 NF

 Action Name:
 NPL FINL

SEQ:

Start Date: 1989-11-21 05:00:00 Finish Date: 11/21/1989 5:00:00 AM

Qual: Not reported Current Action Lead: EPA Perf

 Region:
 09

 Site ID:
 0902761

 EPA ID:
 CA4570024527

Site Name: MARCH AIR FORCE BASE

 NPL:
 F

 FF:
 Y

 OU:
 00

 Action Code:
 NP

Action Name: PROPOSED

SEQ:

Start Date: 1989-07-14 04:00:00 Finish Date: 7/14/1989 4:00:00 AM

Qual: Not reported Current Action Lead: EPA Perf

 Region:
 09

 Site ID:
 0902761

 EPA ID:
 CA4570024527

Site Name: MARCH AIR FORCE BASE

 NPL:
 F

 FF:
 Y

 OU:
 00

 Action Code:
 HR

 Action Name:
 HAZRANK

SEQ:

Start Date: 1987-06-01 04:00:00

Direction Distance

EDR ID Number Elevation Site Database(s) **EPA ID Number**

MARCH AIR FORCE BASE (Continued)

1000169261

6/1/1987 4:00:00 AM Finish Date: Not reported Qual: **Current Action Lead:** EPA Perf

Region: 09 Site ID: 0902761 EPA ID: CA4570024527 Site Name: MARCH AIR FORCE BASE

NPL: FF: 00 OU: Action Code: AR

Action Name: ADMIN REC

SEQ:

Start Date: 2000-10-24 04:00:00 Finish Date: Not reported Not reported Qual: **Current Action Lead: EPA Perf**

Region: 09 Site ID: 0902761 EPA ID: CA4570024527

Site Name: MARCH AIR FORCE BASE

NPL: FF: OU: 02 Action Code: RO Action Name: ROD SEQ:

2004-05-11 04:00:00 Start Date: 5/11/2004 4:00:00 AM Finish Date: Qual:

Not reported **Current Action Lead:** Fed Fac

09 Region: Site ID: 0902761 EPA ID: CA4570024527

MARCH AIR FORCE BASE Site Name:

NPL: FF: OU: 02 Action Code: RO Action Name: ROD SEQ:

Start Date: 2005-09-30 04:00:00 Finish Date: 9/30/2005 4:00:00 AM

Qual: Not reported Current Action Lead: Fed Fac

Region: 09 Site ID: 0902761 CA4570024527 EPA ID:

Site Name: MARCH AIR FORCE BASE

NPL: FF: Υ OU: 00 Action Code: SI

Direction Distance

EDR ID Number Elevation Site Database(s) **EPA ID Number**

MARCH AIR FORCE BASE (Continued)

1000169261

Action Name: SI SEQ: 1

Start Date: 1987-06-01 04:00:00 Finish Date: 6/1/1987 4:00:00 AM

Qual: **Current Action Lead:** Fed Fac

Region: 09 Site ID: 0902761 EPA ID: CA4570024527

MARCH AIR FORCE BASE Site Name:

NPL: FF: OU: 01 Action Code: LX FF RD Action Name: SEQ:

Start Date: 1996-04-07 05:00:00 Finish Date: 4/18/1996 4:00:00 AM

Not reported Qual: Current Action Lead: Fed Fac

Region: 09 Site ID: 0902761 EPA ID: CA4570024527

Site Name: MARCH AIR FORCE BASE

NPL: FF: Υ OU: 04 Action Code: LW Action Name: FF RI/FS SEQ:

Start Date: 1990-09-27 04:00:00 Finish Date: 9/29/2005 4:00:00 AM

Not reported Qual: Current Action Lead: Fed Fac

Region: 09 Site ID: 0902761 EPA ID: CA4570024527

MARCH AIR FORCE BASE Site Name:

NPL: F FF: Υ OU: 04 Action Code: RO Action Name: ROD SEQ:

2005-09-29 04:00:00 Start Date: 9/29/2005 4:00:00 AM Finish Date:

Qual: Not reported **Current Action Lead:** Fed Fac

09 Region: Site ID: 0902761 EPA ID: CA4570024527

Site Name: MARCH AIR FORCE BASE

NPL:

Direction Distance Elevation

ce EDR ID Number ion Site Database(s) EPA ID Number

MARCH AIR FORCE BASE (Continued)

1000169261

 FF:
 Y

 OU:
 00

 Action Code:
 DS

 Action Name:
 DISCVRY

 SEQ:
 1

 Start Date:
 1985-02-01 06:00:00

 Finish Date:
 2/1/1985 6:00:00 AM

 Qual:
 Not reported

 Current Action Lead:
 Fed Fac

 Region:
 09

 Site ID:
 0902761

 EPA ID:
 CA4570024527

Site Name: MARCH AIR FORCE BASE NPL: F

FF: Y
OU: 02
Action Code: LW
Action Name: FF RI/FS
SEQ: 6

 Start Date:
 1995-07-01 04:00:00

 Finish Date:
 7/1/1997 4:00:00 AM

 Qual:
 Not reported

 Current Action Lead:
 Fed Fac

 Region:
 09

 Site ID:
 0902761

 EPA ID:
 CA4570024527

Site Name: MARCH AIR FORCE BASE

 NPL:
 F

 FF:
 Y

 OU:
 01

 Action Code:
 LW

 Action Name:
 FF RI/FS

 SEQ:
 1

Start Date: 1990-09-27 04:00:00 Finish Date: 6/20/1996 4:00:00 AM

Qual: Not reported Current Action Lead: Fed Fac

 Region:
 09

 Site ID:
 0902761

 EPA ID:
 CA4570024527

Site Name: MARCH AIR FORCE BASE

 NPL:
 F

 FF:
 Y

 OU:
 01

 Action Code:
 RO

 Action Name:
 ROD

 SEQ:
 1

Start Date: 1996-06-20 04:00:00 Finish Date: 6/20/1996 4:00:00 AM

Qual: Not reported Current Action Lead: Fed Fac

Region: 09 Site ID: 0902761

Direction Distance

Elevation Site Database(s) EPA ID Number

MARCH AIR FORCE BASE (Continued)

1000169261

EDR ID Number

EPA ID: CA4570024527

Site Name: MARCH AIR FORCE BASE

 NPL:
 F

 FF:
 Y

 OU:
 00

 Action Code:
 PA

 Action Name:
 PA

 SEQ:
 1

Start Date: 1987-02-01 05:00:00 Finish Date: 2/1/1987 5:00:00 AM

Qual: L
Current Action Lead: Fed Fac

 Region:
 09

 Site ID:
 0902761

 EPA ID:
 CA4570024527

Site Name: MARCH AIR FORCE BASE

 NPL:
 F

 FF:
 Y

 OU:
 02

 Action Code:
 LW

 Action Name:
 FF RI/FS

 SEQ:
 4

Start Date: 1992-01-24 05:00:00 Finish Date: 4/30/1995 4:00:00 AM

Qual: Not reported Current Action Lead: Fed Fac

 Region:
 09

 Site ID:
 0902761

 EPA ID:
 CA4570024527

Site Name: MARCH AIR FORCE BASE

 NPL:
 F

 FF:
 Y

 OU:
 01

 Action Code:
 EE

 Action Name:
 EE/CA

 SEQ:
 1

Start Date: 2018-11-12 06:00:00 Finish Date: 11/12/2018 6:00:00 AM

Qual: Not reported Current Action Lead: Fed Fac

 Region:
 09

 Site ID:
 0902761

 EPA ID:
 CA4570024527

Site Name: MARCH AIR FORCE BASE

 NPL:
 F

 FF:
 Y

 OU:
 01

 Action Code:
 LY

 Action Name:
 FF RA

 SEQ:
 1

Start Date: 1996-03-05 05:00:00
Finish Date: Not reported
Qual: Not reported
Current Action Lead: Fed Fac

MAP FINDINGS Map ID

Direction Distance

EDR ID Number Elevation Site Database(s) **EPA ID Number**

MARCH AIR FORCE BASE (Continued)

1000169261

Region: 09 Site ID: 0902761 EPA ID: CA4570024527 Site Name: MARCH AIR FORCE BASE

NPL: F FF: Υ OU: 05 Action Code: LW Action Name: FF RI/FS SEQ:

Start Date: 2005-10-30 04:00:00 Finish Date: 5/21/2015 5:00:00 AM

Not reported Qual: **Current Action Lead:** Fed Fac

09 Region: Site ID: 0902761 EPA ID: CA4570024527

Site Name: MARCH AIR FORCE BASE

NPL: FF: Υ OU: 05 Action Code: RO Action Name: ROD SEQ:

Start Date: 2019-04-22 05:00:00 Finish Date: 4/22/2019 5:00:00 AM

Qual: **Current Action Lead:** Fed Fac

Region: 09 Site ID: 0902761 EPA ID: CA4570024527

Site Name: MARCH AIR FORCE BASE

NPL: FF: Υ OU: 02 Action Code: RO Action Name: ROD SEQ:

2004-04-01 05:00:00 Start Date: Finish Date: 4/1/2004 5:00:00 AM Qual: Not reported **Current Action Lead:** Fed Fac

RCRA-LQG:

Date Form Received by Agency: 2020-07-08 00:00:00.0

Handler Name: MARCH AIR RESERVE BASE

Handler Address: 610 MEYER DR Handler City, State, Zip: MARCH ARB, CA 92518 EPA ID: CA4570024527 Contact Name: SEAN LEE

Contact Address: MEYER DR

Contact City, State, Zip: MARCH ARB, CA 92518

Contact Telephone: 951-655-5082 Contact Fax: Not reported

MAP FINDINGS Map ID Direction

Distance

EDR ID Number Elevation Site Database(s) **EPA ID Number**

MARCH AIR FORCE BASE (Continued)

1000169261

Contact Email: SEAN.LEE.19@US.AF.MIL

HAZARDOUS MATERIALS / WASTE MANAGER Contact Title:

EPA Region: 09 Land Type: Federal

Federal Waste Generator Description: Large Quantity Generator

Not reported Non-Notifier: Biennial Report Cycle: 2019 Accessibility: Not reported Active Site Indicator: Handler Activities State District Owner: Not reported State District: Not reported Mailing Address: MEYER DR

Mailing City, State, Zip: MARCH ARB, CA 92518

Owner Name: **US AIR FORCE** Owner Type: Federal

Operator Name: BRIG. GEN MELISSA COBURN

Operator Type: Federal

Short-Term Generator Activity: No Importer Activity: No Mixed Waste Generator: No Transporter Activity: No Transfer Facility Activity: No Recycler Activity with Storage: No Small Quantity On-Site Burner Exemption: No

Smelting Melting and Refining Furnace Exemption: No **Underground Injection Control:** Nο Off-Site Waste Receipt: Nο Universal Waste Indicator: No Universal Waste Destination Facility: No Federal Universal Waste: No

Active Site Fed-Reg Treatment Storage and Disposal Facility: Not reported Active Site Converter Treatment storage and Disposal Facility: Not reported Active Site State-Reg Treatment Storage and Disposal Facility: Not reported

Active Site State-Reg Handler:

Federal Facility Indicator: The land is federally-owned, The site is federally-owned, The site is

federally-operated Hazardous Secondary Material Indicator:

Sub-Part K Indicator: Not reported

Commercial TSD Indicator: No

Treatment Storage and Disposal Type: Not reported 2018 GPRA Permit Baseline: Not on the Baseline 2018 GPRA Renewals Baseline: Not on the Baseline Permit Renewals Workload Universe: Not reported Permit Workload Universe: Not reported Permit Progress Universe: Not reported Post-Closure Workload Universe: Not reported Closure Workload Universe: Not reported

202 GPRA Corrective Action Baseline: No Corrective Action Workload Universe: No Subject to Corrective Action Universe: Nο Non-TSDFs Where RCRA CA has Been Imposed Universe: No TSDFs Potentially Subject to CA Under 3004 (u)/(v) Universe: No TSDFs Only Subject to CA under Discretionary Auth Universe: No

Corrective Action Priority Ranking: No NCAPS ranking

Environmental Control Indicator: No Institutional Control Indicator: No Human Exposure Controls Indicator: N/A

Direction Distance Elevation

tance EDR ID Number vation Site Database(s) EPA ID Number

MARCH AIR FORCE BASE (Continued)

1000169261

Groundwater Controls Indicator: N/A
Operating TSDF Universe: Not reported

Full Enforcement Universe:

Significant Non-Complier Universe:

Not reported

No reported

No

Unaddressed Significant Non-Complier Universe:

No
Addressed Significant Non-Complier Universe:

No
Significant Non-Complier With a Compliance Schedule Universe:

No

Financial Assurance Required: Not reported

Handler Date of Last Change: 2020-09-28 14:20:58.0

Recognized Trader-Importer:

Recognized Trader-Exporter:

No
Importer of Spent Lead Acid Batteries:

No
Exporter of Spent Lead Acid Batteries:

No
Recycler Activity Without Storage:

No
Manifest Broker:

No
Sub-Part P Indicator:

No

Biennial: List of Years

Year: 2019

Click Here for Biennial Reporting System Data: Year: 2015

Click Here for Biennial Reporting System Data: Year: 2013

Click Here for Biennial Reporting System Data: Year: 2011

Click Here for Biennial Reporting System Data: Year: 2009

Click Here for Biennial Reporting System Data: Year: 2007

Click Here for Biennial Reporting System Data: Year: 2005

Click Here for Biennial Reporting System Data: Year: 2003

Click Here for Biennial Reporting System Data: Year: 2001

Click Here for Biennial Reporting System Data:

Hazardous Waste Summary:

Waste Code: D001

Waste Description: IGNITABLE WASTE

Waste Code: D002

Waste Description: CORROSIVE WASTE

Waste Code: D003

Waste Description: REACTIVE WASTE

Map ID MAP FINDINGS
Direction

Distance Elevation Site

on Site Database(s) EPA ID Number

MARCH AIR FORCE BASE (Continued)

1000169261

EDR ID Number

Waste Code: D004
Waste Description: ARSENIC

Waste Code: D005 Waste Description: BARIUM

Waste Code: D006
Waste Description: CADMIUM

Waste Code: D007
Waste Description: CHROMIUM

Waste Code: D008
Waste Description: LEAD

Waste Code: D009
Waste Description: MERCURY

Waste Code: D011
Waste Description: SILVER

Waste Code: D018
Waste Description: BENZENE

Waste Code: D021

Waste Description: CHLOROBENZENE

Waste Code: D035

Waste Description: METHYL ETHYL KETONE

Waste Code: D039

Waste Description: TETRACHLOROETHYLENE

Waste Code: D040

Waste Description: TRICHLORETHYLENE

Waste Code: F001

Waste Description: THE FOLLOWING SPENT HALOGENATED SOLVENTS USED IN DEGREASING:

TETRACHLOROETHYLENE, TRICHLORETHYLENE, METHYLENE CHLORIDE, 1,1,1-TRICHLOROETHANE, CARBON TETRACHLORIDE AND CHLORINATED

FLUOROCARBONS; ALL SPENT SOLVENT MIXTURES/BLENDS USED IN DEGREASING CONTAINING, BEFORE USE, A TOTAL OF TEN PERCENT OR MORE (BY VOLUME) OF ONE OR MORE OF THE ABOVE HALOGENATED SOLVENTS OR THOSE SOLVENTS LISTED IN F002, F004, AND F005; AND STILL BOTTOMS FROM THE RECOVERY OF THESE

SPENT SOLVENTS AND SPENT SOLVENT MIXTURES.

Waste Code: F002

Waste Description: THE FOLLOWING SPENT HALOGENATED SOLVENTS: TETRACHLOROETHYLENE,

METHYLENE CHLORIDE, TRICHLOROETHYLENE, 1,1,1-TRICHLOROETHANE,

CHLOROBENZENE, 1,1,2-TRICHLORO-1,2,2-TRIFLUOROETHANE,

ORTHO-DICHLOROBENZENE, TRICHLOROFLUOROMETHANE, AND 1,1,2,

TRICHLOROETHANE; ALL SPENT SOLVENT MIXTURES/BLENDS CONTAINING, BEFORE USE, A TOTAL OF TEN PERCENT OR MORE (BY VOLUME) OF ONE OR MORE OF THE ABOVE HALOGENATED SOLVENTS OR THOSE SOLVENTS LISTED IN F001, F004, AND F005: AND STILL BOTTOMS FROM THE RECOVERY OF THESE SPENT SOLVENTS AND

SPENT SOLVENT MIXTURES.

Direction Distance

Elevation Site Database(s) EPA ID Number

MARCH AIR FORCE BASE (Continued)

1000169261

EDR ID Number

Waste Code: F003

Waste Description: THE FOLLOWING SPENT NONHALOGENATED SOLVENTS: XYLENE, ACETONE, ETHYL ACETATE, ETHYL BENZENE, ETHYL ETHER, METHYL ISOBUTYL KETONE, N-BUTYL

ALCOHOL, CYCLOHEXANONE, AND METHANOL; ALL SPENT SOLVENT MIXTURES/BLENDS CONTAINING, BEFORE USE, ONLY THE ABOVE SPENT NONHALOGENATED SOLVENTS; AND ALL SPENT SOLVENT MIXTURES/BLENDS CONTAINING, BEFORE USE, ONE OR MORE OF THE ABOVE NONHALOGENATED SOLVENTS, AND A TOTAL OF TEN PERCENT OR MORE (BY VOLUME) OF ONE OR MORE OF THOSE SOLVENTS LISTED IN F001, F002, F004, AND F005; AND STILL BOTTOMS FROM THE RECOVERY OF THESE SPENT SOLVENTS AND SPENT SOLVENT

MIXTURES.

Waste Code: F005

Waste Description: THE FOLLOWING SPENT NONHALOGENATED SOLVENTS: TOLUENE, METHYL ETHYL

KETONE, CARBON DISULFIDE, ISOBUTANOL, PYRIDINE, BENZENE,

2-ETHOXYETHANOL, AND 2-NITROPROPANE; ALL SPENT SOLVENT MIXTURES/BLENDS CONTAINING, BEFORE USE, A TOTAL OF TEN PERCENT OR MORE (BY VOLUME) OF ONE OR MORE OF THE ABOVE NONHALOGENATED SOLVENTS OR THOSE SOLVENTS LISTED IN F001, F002, OR F004; AND STILL BOTTOMS FROM THE RECOVERY OF

THESE SPENT SOLVENTS AND SPENT SOLVENT MIXTURES.

Waste Code: P098

Waste Description: POTASSIUM CYANIDE (OR) POTASSIUM CYANIDE K(CN)

Waste Code: U188
Waste Description: PHENOL

Waste Code: U227

Waste Description: 1,1,2-TRICHLOROETHANE (OR) ETHANE, 1,1,2-TRICHLORO-

Handler - Owner Operator:

Owner/Operator Indicator: Owner

Owner/Operator Name: USAF RESERVE COMMAND

Legal Status: Federal

Date Became Current: 2006-07-23 00:00:00.

Date Ended Current: Not reported

Owner/Operator Address: 2145 GRAEBER STREET, ST 117
Owner/Operator City, State, Zip: MARCH AIR RESERVE BASE, CA 92518

Owner/Operator Telephone: 951-655-4520
Owner/Operator Telephone Ext: Not reported
Owner/Operator Fax: Not reported
Owner/Operator Email: Not reported

Owner/Operator Indicator: Operator

Owner/Operator Name: GEN. RUSSELL A. MUNCY

Legal Status: Federal

Date Became Current: 2013-11-01 00:00:00.

Date Ended Current:

Owner/Operator Address:

Owner/Operator City, State, Zip:

Owner/Operator Telephone:

Owner/Operator Telephone Ext:

Owner/Operator Telephone Ext:

Owner/Operator Fax:

Owner/Operator Fax:

Owner/Operator Email:

Not reported

Not reported

Owner/Operator Indicator: Operator

Owner/Operator Name: MULTIPLE OPS - ALL USAF COMMANDS

Direction Distance Elevation

e EDR ID Number on Site Database(s) EPA ID Number

MARCH AIR FORCE BASE (Continued)

1000169261

Legal Status:FederalDate Became Current:Not reportedDate Ended Current:Not reportedOwner/Operator Address:22 CSG/CC

Owner/Operator City, State, Zip: CITY NOT REPORTED, CA 99999

Owner/Operator Telephone: 714-655-4735
Owner/Operator Telephone Ext: Not reported
Owner/Operator Fax: Not reported
Owner/Operator Email: Not reported

Owner/Operator Indicator: Owner

Owner/Operator Name: UNITED STATES AIR FORCE

Legal Status: Private

Date Became Current: 1918-01-01 00:00:00.

Date Ended Current: Not reported

Owner/Operator Address: 2145 GRAEBER STREET, ST 117
Owner/Operator City, State, Zip: MARCH AIR RESERVE BASE, CA 92518

Owner/Operator Telephone:

Owner/Operator Telephone Ext:

Owner/Operator Fax:

Owner/Operator Email:

Not reported

Not reported

Not reported

Owner/Operator Indicator: Owner

Owner/Operator Name: UNITED STATES AIR FORCE

Legal Status: Federal

Date Became Current: 1918-01-01 00:00:00.

Date Ended Current: Not reported

Owner/Operator Address: 2145 GRAEBER STREET, SUITE 117
Owner/Operator City, State, Zip: MARCH AIR RESERVE BASE, CA 92518

Owner/Operator Telephone:

Owner/Operator Telephone Ext:

Owner/Operator Fax:

Owner/Operator Email:

Not reported

Not reported

Not reported

Owner/Operator Indicator: Operator

Owner/Operator Name: GENERAL JAMES L. MELIN

Legal Status: Private

Date Became Current: 2006-07-23 00:00:00.

Date Ended Current:

Owner/Operator Address:

Owner/Operator City,State,Zip:

Owner/Operator Telephone:

Owner/Operator Telephone Ext:

Owner/Operator Telephone Ext:

Owner/Operator Fax:

Owner/Operator Fax:

Owner/Operator Email:

Not reported

Not reported

Owner/Operator Indicator: Operator

Owner/Operator Name: COL. RUSSELL A MUNCY

Legal Status: Federal

Date Became Current: 2013-11-01 00:00:00.

Date Ended Current:

Owner/Operator Address:

Not reported
Owner/Operator City, State, Zip:

Owner/Operator Telephone:

Owner/Operator Telephone Ext:

Owner/Operator Telephone Ext:

Owner/Operator Fax:

Owner/Operator Fax:

Not reported
Owner/Operator Email:

Not reported

Direction Distance Elevation

nce EDR ID Number ation Site Database(s) EPA ID Number

MARCH AIR FORCE BASE (Continued)

1000169261

Owner/Operator Indicator: Operator

Owner/Operator Name: BRIG. GEN MELISSA COBURN

Legal Status: Federal

Date Became Current: 2019-01-01 00:00:00.

Date Ended Current: Not reported

Owner/Operator Address: 2145 GRAEBER ST., STE 117

Owner/Operator City, State, Zip: MARCH AIR RESERVE BASE, CA 92518

Owner/Operator Telephone: 951-655-4520
Owner/Operator Telephone Ext: Not reported
Owner/Operator Fax: Not reported

Owner/Operator Email: MELISSA.COBURN@US.AF.MIL

Owner/Operator Indicator: Owner

Owner/Operator Name: US AIR FORCE

Legal Status: Federal

Date Became Current: 1918-01-01 00:00:00.

Date Ended Current: Not reported

Owner/Operator Address: 2145 GRAEBER ST., SUITE 117

Owner/Operator City, State, Zip: MARCH AIR RESERVE BASE, CA 92518-1667

Owner/Operator Telephone:

Owner/Operator Telephone Ext:

Owner/Operator Fax:

Owner/Operator Email:

Not reported

Not reported

Not reported

Owner/Operator Indicator: Owner

Owner/Operator Name: USAF RESERVE COMMAND

Legal Status: Federal

Date Became Current: 1918-01-01 00:00:00.

Date Ended Current: Not reported

Owner/Operator Address: 2145 GRABER STREET SUITE 117
Owner/Operator City, State, Zip: MARCH ARB, CA 92518-2166

Owner/Operator Telephone: 951-655-4520
Owner/Operator Telephone Ext: Not reported
Owner/Operator Fax: Not reported
Owner/Operator Email: Not reported

Owner/Operator Indicator: Owner

Owner/Operator Name: US AIR FORCE Legal Status: Federal

Date Became Current: 1945-01-01 00:00:00.
Date Ended Current: Not reported
Owner/Operator Address: 2145 GRAEBER

Owner/Operator City,State,Zip: MARCH ARB, CA 92518

Owner/Operator Telephone: 951-655-4665
Owner/Operator Telephone Ext: Not reported
Owner/Operator Fax: Not reported
Owner/Operator Email: Not reported

Owner/Operator Indicator: Operator

Owner/Operator Name: GENERAL JAMES T. RUBEOR

Legal Status: Federal

Date Became Current: 2003-07-19 00:00:00.

Date Ended Current:

Owner/Operator Address:

Owner/Operator City,State,Zip:

Owner/Operator Telephone:

Owner/Operator Telephone Ext:

Not reported

Not reported

MAP FINDINGS Map ID

Direction Distance Elevation

Site Database(s) **EPA ID Number**

MARCH AIR FORCE BASE (Continued)

1000169261

EDR ID Number

Owner/Operator Fax: Not reported Not reported Owner/Operator Email:

Owner/Operator Indicator: Operator

Owner/Operator Name: GENERAL JAMES L. MELIN

Legal Status: Federal

Date Became Current: 2006-07-23 00:00:00.

Date Ended Current: Not reported Owner/Operator Address: Not reported Owner/Operator City, State, Zip: CA 92518 Owner/Operator Telephone: Not reported Owner/Operator Telephone Ext: Not reported Owner/Operator Fax: Not reported Owner/Operator Email: Not reported

Owner/Operator Indicator: Owner

Owner/Operator Name: US AIR FORCE

Legal Status: Federal

Date Became Current: 1945-01-01 00:00:00. Date Ended Current: Not reported Owner/Operator Address: 2145 GRAEBER

Owner/Operator City, State, Zip: MARCH ARB, CA 92518

Owner/Operator Telephone: 951-655-4665 Owner/Operator Telephone Ext: Not reported Owner/Operator Fax: Not reported Owner/Operator Email: Not reported

Owner/Operator Indicator: Operator Owner/Operator Name: **COL MARY ARB** Legal Status: Federal

Date Became Current:

2010-01-01 00:00:00.

Date Ended Current: Not reported

Owner/Operator Address: 2145 GRABER STREET SUITE 117 MARCH ARB, CA 92518-2166 Owner/Operator City, State, Zip:

Owner/Operator Telephone: Not reported Owner/Operator Telephone Ext: Not reported Owner/Operator Fax: Not reported Owner/Operator Email: Not reported

Owner/Operator Indicator: Owner

Owner/Operator Name: **US AIR FORCE**

Legal Status: Federal

Date Became Current: 1947-01-01 00:00:00.

Date Ended Current: Not reported

2145 GRAEBER ST, BLDG 470 Owner/Operator Address: MARCH ARB, CA 92518 Owner/Operator City, State, Zip:

Owner/Operator Telephone: 951-655-4665 Owner/Operator Telephone Ext: Not reported Owner/Operator Fax: Not reported Owner/Operator Email: Not reported

Owner/Operator Indicator: Operator

Owner/Operator Name: **COLONEL JAMES T. RUBEOR**

Legal Status: Federal

2003-07-19 00:00:00. Date Became Current:

Date Ended Current: Not reported Owner/Operator Address: Not reported

MAP FINDINGS Map ID Direction

Distance

EDR ID Number Elevation Site Database(s) **EPA ID Number**

MARCH AIR FORCE BASE (Continued)

1000169261

Owner/Operator City, State, Zip: Not reported Owner/Operator Telephone: Not reported Owner/Operator Telephone Ext: Not reported Owner/Operator Fax: Not reported Owner/Operator Email: Not reported

Owner/Operator Indicator: Owner Owner/Operator Name: USAF Legal Status: Federal Date Became Current: Not reported Date Ended Current: Not reported 452 SPTG CEV Owner/Operator Address:

Owner/Operator City, State, Zip: MARCH ARB, CA 92518-2166

Owner/Operator Telephone: 909-655-5069 Owner/Operator Telephone Ext: Not reported Owner/Operator Fax: Not reported Owner/Operator Email: Not reported

Historic Generators:

Receive Date: 2010-07-15 00:00:00.0

Handler Name: MARCH AIR RESERVE BASE

Federal Waste Generator Description: Large Quantity Generator

State District Owner: Not reported

Large Quantity Handler of Universal Waste: No Recognized Trader Importer: No Recognized Trader Exporter: No Spent Lead Acid Battery Importer: No Spent Lead Acid Battery Exporter: No Current Record: No

Non Storage Recycler Activity: Not reported Electronic Manifest Broker: Not reported

2013-03-20 00:00:00.0 Receive Date:

MARCH AIR RESERVE BASE Handler Name:

Federal Waste Generator Description: Large Quantity Generator

State District Owner: Not reported

Large Quantity Handler of Universal Waste: No Recognized Trader Importer: No Recognized Trader Exporter: No Spent Lead Acid Battery Importer: No Spent Lead Acid Battery Exporter: No Current Record: No

Non Storage Recycler Activity: Not reported Electronic Manifest Broker: Not reported

2014-10-22 00:00:00.0 Receive Date:

MARCH AIR RESERVE BASE Handler Name:

Federal Waste Generator Description: Large Quantity Generator

State District Owner: Not reported

Large Quantity Handler of Universal Waste: Yes Recognized Trader Importer: No Recognized Trader Exporter: No Spent Lead Acid Battery Importer: No Spent Lead Acid Battery Exporter: Nο Current Record: No

Non Storage Recycler Activity: Not reported Electronic Manifest Broker: Not reported

Direction Distance

Elevation Site Database(s) EPA ID Number

MARCH AIR FORCE BASE (Continued)

1000169261

EDR ID Number

Receive Date: 2016-02-29 00:00:00.0

Handler Name: MARCH AIR RESERVE BASE

Federal Waste Generator Description: Large Quantity Generator

State District Owner: Not reported

Large Quantity Handler of Universal Waste:

Recognized Trader Importer:

No
Recognized Trader Exporter:

No
Spent Lead Acid Battery Importer:

No
Spent Lead Acid Battery Exporter:

No
Current Record:

No

Non Storage Recycler Activity: Not reported Electronic Manifest Broker: Not reported

Receive Date: 2020-07-08 00:00:00.0

Handler Name: MARCH AIR RESERVE BASE

Federal Waste Generator Description: Large Quantity Generator

State District Owner: Not reported

Large Quantity Handler of Universal Waste: No Recognized Trader Importer: No Recognized Trader Exporter: No Spent Lead Acid Battery Importer: No Spent Lead Acid Battery Exporter: No Current Record: Yes Non Storage Recycler Activity: No Electronic Manifest Broker: No

Receive Date: 1996-09-01 00:00:00.0

Handler Name: MARCH AIR RESERVE BASE

Federal Waste Generator Description: Large Quantity Generator

State District Owner: Not reported

Large Quantity Handler of Universal Waste: No Recognized Trader Importer: No Recognized Trader Exporter: No Spent Lead Acid Battery Importer: No Spent Lead Acid Battery Exporter: No Current Record: No

Non Storage Recycler Activity: Not reported Electronic Manifest Broker: Not reported

Receive Date: 2000-07-14 00:00:00.0

Handler Name: MARCH AIR RESERVE BASE

Federal Waste Generator Description: Large Quantity Generator

State District Owner: Not reported

Large Quantity Handler of Universal Waste:

Recognized Trader Importer:

No
Recognized Trader Exporter:

No
Spent Lead Acid Battery Importer:

No
Spent Lead Acid Battery Exporter:

No
Current Record:

No

Non Storage Recycler Activity: Not reported Electronic Manifest Broker: Not reported

Receive Date: 1992-03-30 00:00:00.0

Handler Name: MARCH AIR FORCE BASE

Federal Waste Generator Description: Large Quantity Generator

State District Owner: Not reported

Large Quantity Handler of Universal Waste: No

Direction Distance Elevation

Site Database(s) EPA ID Number

MARCH AIR FORCE BASE (Continued)

1000169261

EDR ID Number

Recognized Trader Importer:

Recognized Trader Exporter:

No
Spent Lead Acid Battery Importer:

No
Spent Lead Acid Battery Exporter:

No
Current Record:

No

Non Storage Recycler Activity: Not reported Electronic Manifest Broker: Not reported

Receive Date: 1994-03-31 00:00:00.0

Handler Name: MARCH AIR FORCE BASE, CA

Federal Waste Generator Description: Large Quantity Generator

State District Owner: Not reported

Large Quantity Handler of Universal Waste:

Recognized Trader Importer:

No
Recognized Trader Exporter:

No
Spent Lead Acid Battery Importer:

No
Spent Lead Acid Battery Exporter:

No
Current Record:

No

Non Storage Recycler Activity: Not reported Electronic Manifest Broker: Not reported

Receive Date: 1996-03-26 00:00:00.0

Handler Name: MARCH AFB, CA

Federal Waste Generator Description: Large Quantity Generator

State District Owner: Not reported

Large Quantity Handler of Universal Waste:

Recognized Trader Importer:

No
Recognized Trader Exporter:

No
Spent Lead Acid Battery Importer:

No
Spent Lead Acid Battery Exporter:

No
Current Record:

No

Non Storage Recycler Activity:

Electronic Manifest Broker:

Not reported

Not reported

Receive Date: 1999-03-04 00:00:00.0

Handler Name: MARCH ARB, CA

Federal Waste Generator Description: Large Quantity Generator

State District Owner: Not reported

Large Quantity Handler of Universal Waste:

Recognized Trader Importer:

No
Recognized Trader Exporter:

No
Spent Lead Acid Battery Importer:

No
Spent Lead Acid Battery Exporter:

No
Current Record:

No

Non Storage Recycler Activity: Not reported Electronic Manifest Broker: Not reported

Receive Date: 2000-10-12 00:00:00.0

Handler Name: MARCH ARB CA

Federal Waste Generator Description: Large Quantity Generator

State District Owner: Not reported

Large Quantity Handler of Universal Waste: No Recognized Trader Importer: No Recognized Trader Exporter: No Spent Lead Acid Battery Importer: No Spent Lead Acid Battery Exporter: No Current Record: No

Direction Distance Elevation

EDR ID Number
on Site Database(s) EPA ID Number

MARCH AIR FORCE BASE (Continued)

1000169261

Non Storage Recycler Activity: Not reported Electronic Manifest Broker: Not reported

Receive Date: 2002-04-10 00:00:00.0

Handler Name: MARCH AIR RESERVE BASE

Federal Waste Generator Description: Large Quantity Generator

State District Owner: Not reported

Large Quantity Handler of Universal Waste: Yes
Recognized Trader Importer: No
Recognized Trader Exporter: No
Spent Lead Acid Battery Importer: No
Spent Lead Acid Battery Exporter: No
Current Record: No

Non Storage Recycler Activity: Not reported Electronic Manifest Broker: Not reported

Receive Date: 2004-02-25 00:00:00.0

Handler Name: MARCH AIR RESERVE BASE

Federal Waste Generator Description: Large Quantity Generator

State District Owner: Not reported

Large Quantity Handler of Universal Waste: Yes
Recognized Trader Importer: No
Recognized Trader Exporter: No
Spent Lead Acid Battery Importer: No
Spent Lead Acid Battery Exporter: No
Current Record: No

Non Storage Recycler Activity: Not reported Electronic Manifest Broker: Not reported

Receive Date: 2006-02-08 00:00:00.0

Handler Name: MARCH AIR RESERVE BASE

Federal Waste Generator Description: Large Quantity Generator

State District Owner: Not reported

Large Quantity Handler of Universal Waste:

Recognized Trader Importer:

No
Recognized Trader Exporter:

No
Spent Lead Acid Battery Importer:

No
Spent Lead Acid Battery Exporter:

No
Current Record:

No
Non Storage Recycler Activity:

No

Non Storage Recycler Activity:

Electronic Manifest Broker:

Not reported

Not reported

Receive Date: 2008-03-26 00:00:00.0

Handler Name: MARCH AIR RESERVE BASE

Federal Waste Generator Description: Large Quantity Generator

State District Owner: Not reported

Large Quantity Handler of Universal Waste: No Recognized Trader Importer: No Recognized Trader Exporter: No Spent Lead Acid Battery Importer: No Spent Lead Acid Battery Exporter: No Current Record: No

Non Storage Recycler Activity: Not reported Electronic Manifest Broker: Not reported

List of NAICS Codes and Descriptions:

NAICS Code: 92811

Distance Elevation Site

Site Database(s) EPA ID Number

MARCH AIR FORCE BASE (Continued)

1000169261

EDR ID Number

NAICS Description: NATIONAL SECURITY

NAICS Code: 92812

NAICS Description: INTERNATIONAL AFFAIRS

Facility Has Received Notices of Violation:

Found Violation: No

Agency Which Determined Violation: Not reported Violation Short Description: Not reported Date Violation was Determined: Not reported Actual Return to Compliance Date: Not reported Return to Compliance Qualifier: Not reported Violation Responsible Agency: Not reported Scheduled Compliance Date: Not reported Enforcement Identifier: Not reported Date of Enforcement Action: Not reported Enforcement Responsible Agency: Not reported **Enforcement Docket Number:** Not reported **Enforcement Attorney:** Not reported Corrective Action Component: Not reported Not reported Appeal Initiated Date: Appeal Resolution Date: Not reported Disposition Status Date: Not reported **Disposition Status:** Not reported Disposition Status Description: Not reported

Consent/Final Order Sequence Number:Not reported

Consent/Final Order Respondent Name: Not reported Consent/Final Order Lead Agency: Not reported

Enforcement Type: Not reported

Enforcement Responsible Person: Not reported Enforcement Responsible Sub-Organization: Not reported

SEP Sequence Number: Not reported

SEP Expenditure Amount: Not reported SEP Scheduled Completion Date: Not reported SEP Actual Date: Not reported SEP Defaulted Date: Not reported Not reported SEP Type: SEP Type Description: Not reported Not reported Proposed Amount: Final Monetary Amount: Not reported Paid Amount: Not reported Final Count: Not reported Final Amount: Not reported

Found Violation: Yes Agency Which Determined Violation: EPA

Violation Short Description:Generators - GeneralDate Violation was Determined:1995-04-27 00:00:00.0Actual Return to Compliance Date:2000-04-27 00:00:00.0

Return to Compliance Qualifier:

Violation Responsible Agency:

Scheduled Compliance Date:

Enforcement Identifier:

Not Resolved

EPA

Not reported

002

Date of Enforcement Action: 1995-04-28 00:00:00.0

Enforcement Responsible Agency: EPA
Enforcement Docket Number: Not reported
Enforcement Attorney: Not reported

MAP FINDINGS Map ID

Direction Distance

EDR ID Number Elevation Site Database(s) **EPA ID Number**

MARCH AIR FORCE BASE (Continued)

1000169261

Corrective Action Component: No

Not reported Appeal Initiated Date: Appeal Resolution Date: Not reported Disposition Status Date: Not reported **Disposition Status:** Not reported Disposition Status Description: Not reported

Consent/Final Order Sequence Number:Not reported

Consent/Final Order Respondent Name: Not reported Consent/Final Order Lead Agency: Not reported

WRITTEN INFORMAL **Enforcement Type:** Enforcement Responsible Person: R9STA Enforcement Responsible Sub-Organization: Not reported

SEP Sequence Number: Not reported

SEP Expenditure Amount: Not reported SEP Scheduled Completion Date: Not reported SEP Actual Date: Not reported SEP Defaulted Date: Not reported SEP Type: Not reported SEP Type Description: Not reported Proposed Amount: Not reported Final Monetary Amount: Not reported Paid Amount: Not reported Final Count: Not reported Final Amount: Not reported

Found Violation: Yes Agency Which Determined Violation: **EPA**

Violation Short Description: Generators - General Date Violation was Determined: 1984-03-05 00:00:00.0 1995-04-04 00:00:00.0 Actual Return to Compliance Date:

Return to Compliance Qualifier: Unverifiable Violation Responsible Agency: **EPA** Scheduled Compliance Date: Not reported Enforcement Identifier: 001

1984-05-18 00:00:00.0 Date of Enforcement Action:

Enforcement Responsible Agency: **EPA Enforcement Docket Number:** Not reported **Enforcement Attorney:** Not reported

Corrective Action Component: No

Appeal Initiated Date: Not reported Appeal Resolution Date: Not reported Disposition Status Date: Not reported **Disposition Status:** Not reported Disposition Status Description: Not reported

Consent/Final Order Sequence Number:Not reported

Consent/Final Order Respondent Name: Not reported Consent/Final Order Lead Agency: Not reported WRITTEN INFORMAL

Enforcement Type:

R9EPA

Enforcement Responsible Person: Not reported Enforcement Responsible Sub-Organization:

SEP Sequence Number: Not reported

SEP Expenditure Amount: Not reported SEP Scheduled Completion Date: Not reported SEP Actual Date: Not reported SEP Defaulted Date: Not reported SEP Type: Not reported SEP Type Description: Not reported

MAP FINDINGS Map ID Direction

Distance Elevation

Site Database(s) **EPA ID Number**

MARCH AIR FORCE BASE (Continued)

1000169261

EDR ID Number

Proposed Amount: Not reported Not reported Final Monetary Amount: Not reported Paid Amount: Final Count: Not reported Final Amount: Not reported

Found Violation: No

Agency Which Determined Violation: Not reported Violation Short Description: Not reported Date Violation was Determined: Not reported Actual Return to Compliance Date: Not reported Return to Compliance Qualifier: Not reported Violation Responsible Agency: Not reported Scheduled Compliance Date: Not reported Enforcement Identifier: Not reported Date of Enforcement Action: Not reported Enforcement Responsible Agency: Not reported **Enforcement Docket Number:** Not reported **Enforcement Attorney:** Not reported Corrective Action Component: Not reported Appeal Initiated Date: Not reported Appeal Resolution Date: Not reported Disposition Status Date: Not reported **Disposition Status:** Not reported Disposition Status Description: Not reported Consent/Final Order Sequence Number:Not reported

Consent/Final Order Respondent Name: Not reported Consent/Final Order Lead Agency: Not reported

Enforcement Type: Not reported

Enforcement Responsible Person: Not reported Enforcement Responsible Sub-Organization: Not reported

SEP Sequence Number: Not reported

SEP Expenditure Amount: Not reported SEP Scheduled Completion Date: Not reported SEP Actual Date: Not reported SEP Defaulted Date: Not reported SEP Type: Not reported SEP Type Description: Not reported Proposed Amount: Not reported Final Monetary Amount: Not reported Paid Amount: Not reported Final Count: Not reported Final Amount: Not reported

Evaluation Action Summary:

2006-11-02 00:00:00.0 **Evaluation Date:**

Evaluation Responsible Agency: State Found Violation: Nο

Evaluation Type Description: COMPLIANCE EVALUATION INSPECTION ON-SITE

Evaluation Responsible Person Identifier: Not reported Evaluation Responsible Sub-Organization: Not reported Actual Return to Compliance Date: Not reported Scheduled Compliance Date: Not reported Date of Request: Not reported Date Response Received: Not reported Request Agency: Not reported Former Citation: Not reported

Distance Elevation Site EDR ID Number

Database(s) EPA ID Number

MARCH AIR FORCE BASE (Continued)

1000169261

Evaluation Date: 1995-04-04 00:00:00.0

Evaluation Responsible Agency: EPA Found Violation: Yes

Evaluation Type Description: COMPLIANCE EVALUATION INSPECTION ON-SITE

Evaluation Responsible Person Identifier: R9EPA
Evaluation Responsible Sub-Organization: Not reported

Actual Return to Compliance Date: 2000-04-27 00:00:00.0

Scheduled Compliance Date:

Date of Request:

Date Response Received:

Request Agency:

Former Citation:

Not reported

Not reported

Not reported

Not reported

Not reported

Evaluation Date: 1984-03-05 00:00:00.0

Evaluation Responsible Agency: EPA Found Violation: Yes

Evaluation Type Description: COMPLIANCE EVALUATION INSPECTION ON-SITE

Evaluation Responsible Person Identifier: R9EPA
Evaluation Responsible Sub-Organization: Not reported

Actual Return to Compliance Date: 1995-04-04 00:00:00.0

Scheduled Compliance Date:

Date of Request:

Not reported

Not reported

Not reported

Not reported

Not reported

Not reported

Request Agency:

Not reported

Not reported

Not reported

Not reported

Evaluation Date: 1996-05-06 00:00:00.0

Evaluation Responsible Agency: State Found Violation: No

Evaluation Type Description: FOLLOW-UP INSPECTION

Evaluation Responsible Person Identifier: R9STA Evaluation Responsible Sub-Organization: Not reported Actual Return to Compliance Date: Not reported Scheduled Compliance Date: Not reported Date of Request: Not reported Date Response Received: Not reported Request Agency: Not reported Former Citation: Not reported

SIte:

Name: MARCH AIR FORCE BASE

Address: 22 CSG/CC Address 2: Not reported

City,State,Zip: RIVERSIDE, CA 92518

 Event Code:
 Not reported

 Action Taken Date:
 08/01/2017

 EPA ID:
 CA4570024527

Direction Distance

Elevation Site Database(s) EPA ID Number

MARCH AIR FORCE BASE (Continued)

1000169261

EDR ID Number

Action Name: ROD Amendment

Action ID: 1
Operable Unit: 01
Contaminated Media: Soil
Contact Name: Not

Contact Name: Not reported
Contact Telephone: Not reported
Event: Not reported
Federal Facility: Y

Fiscal Year: 2017

NPL Status: Currently on the Final NPL

Superfund Alternative Agreement: N

Latitude: 33.906389 Longitude: -117.255700

Media:

EPA ID: CA4570024527

Contaminated Media: Soil Action ID: 1
Operable Unit: 01

Action Name: Explanation of Significant Differences

Action Taken Date: 08/24/2000

Event Code: Not reported

Contact Name: Not reported

Contact Telephone: Not reported

Event: Not reported

Federal Facility: Y
Fiscal Year: 2000

NPL Status: Currently on the Final NPL

Superfund Alternative Agreement: N

Latitude: 33.906389 Longitude: -117.255700

EPA ID: CA4570024527

Contaminated Media: Soil
Action ID: 1
Operable Unit: 01

Action Name: ROD Amendment
Action Taken Date: 08/01/2017
Event Code: Not reported
Contact Name: Not reported
Contact Telephone: Not reported
Event: Not reported

Federal Facility: Y
Fiscal Year: 2017

NPL Status: Currently on the Final NPL

Superfund Alternative Agreement: N
Latitude: 33.906389
Longitude: -117.255700

EPA ID: CA4570024527

Contaminated Media: Soil
Action ID: 1
Operable Unit: 01

Action Name: ROD Amendment
Action Taken Date: 08/01/2017
Event Code: Not reported
Contact Name: Not reported
Contact Telephone: Not reported

MAP FINDINGS Map ID Direction

Distance

EDR ID Number Elevation Site Database(s) **EPA ID Number**

MARCH AIR FORCE BASE (Continued)

1000169261

Event: Not reported

Federal Facility: Fiscal Year: 2017

NPL Status: Currently on the Final NPL

Superfund Alternative Agreement:

33.906389 Latitude: Longitude: -117.255700

EPA ID: CA4570024527

Contaminated Media: Soil Action ID: 1 Operable Unit: 01

ROD Amendment Action Name: Action Taken Date: 08/01/2017 Not reported **Event Code:** Contact Name: Not reported Contact Telephone: Not reported Event: Not reported

Federal Facility:

2017 Fiscal Year:

NPL Status: Currently on the Final NPL

Superfund Alternative Agreement:

33.906389 Latitude: Longitude: -117.255700

CA4570024527 EPA ID:

Contaminated Media: Soil Action ID: 1 Operable Unit: 01

Action Name: **ROD Amendment** Action Taken Date: 08/01/2017 **Event Code:** Not reported Contact Name: Not reported Contact Telephone: Not reported Not reported Event:

Federal Facility: Fiscal Year: 2017

NPL Status: Currently on the Final NPL

Superfund Alternative Agreement:

33.906389 Latitude: Longitude: -117.255700

EPA ID: CA4570024527

Contaminated Media: Soil Action ID: 1 Operable Unit: 01

Action Name: **ROD** Amendment 08/01/2017 Action Taken Date: Event Code: Not reported Contact Name: Not reported Not reported Contact Telephone: Event: Not reported

Federal Facility: Fiscal Year: 2017

NPL Status: Currently on the Final NPL

Superfund Alternative Agreement:

Latitude: 33.906389

Distance Elevation

ation Site Database(s) EPA ID Number

MARCH AIR FORCE BASE (Continued)

1000169261

EDR ID Number

Longitude: -117.255700

EPA ID: CA4570024527

Contaminated Media: Soil Action ID: 1
Operable Unit: 01

Action Name:

Action Taken Date:

Box 08/01/2017

Event Code:

Contact Name:

Contact Telephone:

Event:

Not reported

Not reported

Not reported

Not reported

Not reported

Federal Facility: Y
Fiscal Year: 2017

NPL Status: Currently on the Final NPL

Superfund Alternative Agreement: N

Latitude: 33.906389 Longitude: -117.255700

EPA ID: CA4570024527 Contaminated Media: Groundwater

Action ID: 5
Operable Unit: 02

Action Name: Record of Decision

Action Taken Date: 09/30/2005

Event Code: Not reported

Contact Name: Not reported

Contact Telephone: Not reported

Event: Not reported

Federal Facility: Y
Fiscal Year: 2005

NPL Status: Currently on the Final NPL

Superfund Alternative Agreement: N

Latitude: 33.906389
Longitude: -117.255700

EPA ID: CA4570024527

Contaminated Media: Soil
Action ID: 5
Operable Unit: 02

Action Name:

Action Taken Date:

Event Code:

Contact Name:

Contact Telephone:

Event:

Not reported

Not reported

Not reported

Not reported

Not reported

Y

Fiscal Year: 2005

NPL Status: Currently on the Final NPL

Superfund Alternative Agreement:

Latitude: 33.906389 Longitude: -117.255700

EPA ID: CA4570024527 Contaminated Media: Soil Gas

Action ID: 1
Operable Unit: 01

Direction Distance

Elevation Site Database(s) EPA ID Number

MARCH AIR FORCE BASE (Continued)

1000169261

EDR ID Number

Action Name: ROD Amendment
Action Taken Date: 08/01/2017
Event Code: Not reported
Contact Name: Not reported
Contact Telephone: Not reported
Event: Not reported

Federal Facility: Y
Fiscal Year: 2017

NPL Status: Currently on the Final NPL

Superfund Alternative Agreement: N

Latitude: 33.906389 Longitude: -117.255700

EPA ID: CA4570024527

Contaminated Media: Soil Action ID: 3
Operable Unit: 02

Action Name:

Action Taken Date:

Event Code:

Contact Name:

Contact Telephone:

Event:

Not reported

Not reported

Not reported

Not reported

Not reported

Y

Fiscal Year: 2017

NPL Status: Currently on the Final NPL

Superfund Alternative Agreement:

Latitude: 33.906389 Longitude: -117.255700

EPA ID: CA4570024527 Contaminated Media: Groundwater

Action ID: 1
Operable Unit: 01

Action Name:
Record of Decision
Action Taken Date:
06/20/1996
Event Code:
Not reported
Contact Name:
Not reported
Contact Telephone:
Not reported
Event:
Not reported

Federal Facility: Y
Fiscal Year: 1996

NPL Status: Currently on the Final NPL

Superfund Alternative Agreement: N

Latitude: 33.906389 Longitude: -117.255700

EPA ID: CA4570024527

Contaminated Media: Soil Action ID: 1
Operable Unit: 01

Action Name:

Action Taken Date:

Contact Name:

Contact Telephone:

Action Taken Date:

O6/20/1996

Not reported

Not reported

Not reported

Not reported

Not reported

Not reported

Distance Elevation

ation Site Database(s) EPA ID Number

MARCH AIR FORCE BASE (Continued)

1000169261

EDR ID Number

Federal Facility: Y
Fiscal Year: 1996

NPL Status: Currently on the Final NPL

Superfund Alternative Agreement: N
Latitude: 33.906389
Longitude: -117.255700

EPA ID: CA4570024527
Contaminated Media: Groundwater

Action ID: 1
Operable Unit: 01

Action Name:
Record of Decision
Action Taken Date:
06/20/1996
Event Code:
Not reported
Contact Name:
Not reported
Contact Telephone:
Not reported
Event:
Not reported

Federal Facility: Y
Fiscal Year: 1996

NPL Status: Currently on the Final NPL

Superfund Alternative Agreement:

Latitude: 33.906389 Longitude: -117.255700

EPA ID: CA4570024527

Contaminated Media: Soil
Action ID: 1
Operable Unit: 01

Action Name:

Action Taken Date:

Event Code:

Contact Name:

Contact Telephone:

Event:

Record of Decision

06/20/1996

Not reported

Not reported

Not reported

Not reported

Not reported

Federal Facility: Y
Fiscal Year: 1996

NPL Status: Currently on the Final NPL

Superfund Alternative Agreement: N

Latitude: 33.906389 Longitude: -117.255700

EPA ID: CA4570024527 Contaminated Media: Groundwater

Action ID: 1
Operable Unit: 01

Action Name:

Action Taken Date:

Event Code:

Contact Name:

Contact Telephone:

Event:

Action Taken Date:

O6/20/1996

Not reported

Not reported

Not reported

Not reported

Not reported

Federal Facility: Y
Fiscal Year: 1996

NPL Status: Currently on the Final NPL

Superfund Alternative Agreement: N

Latitude: 33.906389
Longitude: -117.255700

MAP FINDINGS Map ID

Direction Distance

EDR ID Number Elevation Site Database(s) **EPA ID Number**

MARCH AIR FORCE BASE (Continued)

1000169261

EPA ID: CA4570024527

Contaminated Media: Soil Action ID: 1 Operable Unit: 01

Record of Decision Action Name: Action Taken Date: 06/20/1996 Not reported **Event Code:** Not reported Contact Name: Contact Telephone: Not reported Event: Not reported

Federal Facility: Fiscal Year: 1996

NPL Status: Currently on the Final NPL

Superfund Alternative Agreement:

Latitude: 33.906389 Longitude: -117.255700

EPA ID: CA4570024527 Contaminated Media: Free-phase NAPL

Action ID: Operable Unit: 01

Record of Decision Action Name: Action Taken Date: 06/20/1996 **Event Code:** Not reported Not reported Contact Name: Not reported Contact Telephone: Event: Not reported

Federal Facility: Fiscal Year: 1996

NPL Status: Currently on the Final NPL

Superfund Alternative Agreement:

Latitude: 33.906389 Longitude: -117.255700

CA4570024527 EPA ID: Contaminated Media: Groundwater

Action ID: Operable Unit: 01

Record of Decision Action Name: Action Taken Date: 06/20/1996 **Event Code:** Not reported Contact Name: Not reported Contact Telephone: Not reported Not reported Event: Federal Facility:

Fiscal Year: 1996

NPL Status: Currently on the Final NPL

Superfund Alternative Agreement: Latitude: 33.906389 Longitude: -117.255700

CA4570024527 EPA ID: Contaminated Media: Groundwater

Action ID: Operable Unit: 01

Action Name: Record of Decision Action Taken Date: 06/20/1996

Distance Elevation

ion Site Database(s) EPA ID Number

MARCH AIR FORCE BASE (Continued)

1000169261

EDR ID Number

Event Code: Not reported
Contact Name: Not reported
Contact Telephone: Not reported
Event: Not reported

Federal Facility: Y
Fiscal Year: 1996

NPL Status: Currently on the Final NPL

Superfund Alternative Agreement: N

Latitude: 33.906389 Longitude: -117.255700

EPA ID: CA4570024527 Contaminated Media: Groundwater

Action ID: 1
Operable Unit: 01

Action Name:

Action Taken Date:

Contact Name:

Contact Telephone:

Event:

Code:

Contact Telephone:

Code:

Contact Telephone:

Code:

Contact Telephone:

Code:

Code:

Contact Telephone:

Code:

Contact Telephone:

Code:

Fiscal Year: 1996

NPL Status: Currently on the Final NPL

Superfund Alternative Agreement:

Latitude: 33.906389 Longitude: -117.255700

EPA ID: CA4570024527

Contaminated Media: Soil Action ID: 1
Operable Unit: 01

Action Name:

Action Taken Date:

Contact Name:

Contact Telephone:

Action Taken Date:

O6/20/1996

Not reported

Not reported

Not reported

Not reported

Not reported

Not reported

Federal Facility: Y
Fiscal Year: 1996

NPL Status: Currently on the Final NPL

Superfund Alternative Agreement: N

Latitude: 33.906389 Longitude: -117.255700

EPA ID: CA4570024527

Contaminated Media: Soil
Action ID: 1
Operable Unit: 01

Action Name:

Action Taken Date:

Contact Name:

Contact Telephone:

Description

Record of Decision

06/20/1996

Not reported

Not reported

Not reported

Not reported

Not reported

Not reported

Federal Facility: Y
Fiscal Year: 1996

Distance Elevation Site EDR ID Number

Database(s) EPA ID Number

MARCH AIR FORCE BASE (Continued)

1000169261

NPL Status: Currently on the Final NPL

Superfund Alternative Agreement: N

Latitude: 33.906389 Longitude: -117.255700

EPA ID: CA4570024527 Contaminated Media: Free-phase NAPL

Action ID: 1
Operable Unit: 01

Action Name:

Action Taken Date:

Contact Name:

Contact Telephone:

Action Taken Date:

O6/20/1996

Not reported

Not reported

Not reported

Not reported

Not reported

Not reported

Federal Facility: Y
Fiscal Year: 1996

NPL Status: Currently on the Final NPL

Superfund Alternative Agreement: N

Latitude: 33.906389 Longitude: -117.255700

EPA ID: CA4570024527 Contaminated Media: Groundwater

Action ID: 1
Operable Unit: 01

Action Name:

Action Taken Date:

Event Code:

Contact Name:

Contact Telephone:

Event:

Record of Decision

06/20/1996

Not reported

Not reported

Not reported

Not reported

Not reported

Federal Facility: Y
Fiscal Year: 1996

NPL Status: Currently on the Final NPL

Superfund Alternative Agreement: N

Latitude: 33.906389 Longitude: -117.255700

EPA ID: CA4570024527

Contaminated Media: Soil
Action ID: 1
Operable Unit: 01

Action Name:

Action Taken Date:

Contact Name:

Contact Telephone:

Event:

Contact Facilities

Record of Decision

06/20/1996

Not reported

Not reported

Not reported

Not reported

Federal Facility: Y
Fiscal Year: 1996

NPL Status: Currently on the Final NPL

Superfund Alternative Agreement: N

Latitude: 33.906389 Longitude: -117.255700

EPA ID: CA4570024527

Direction Distance

Elevation Site Database(s) EPA ID Number

MARCH AIR FORCE BASE (Continued)

1000169261

EDR ID Number

Contaminated Media: Soil
Action ID: 3
Operable Unit: 04

Action Name:

Action Name:

Action Taken Date:

Event Code:

Contact Name:

Contact Telephone:

Event:

Action Record of Decision

09/29/2005

Not reported

Not reported

Not reported

Not reported

Federal Facility: Y
Fiscal Year: 2005

NPL Status: Currently on the Final NPL

Superfund Alternative Agreement: N

Latitude: 33.906389 Longitude: -117.255700

EPA ID: CA4570024527 Contaminated Media: Groundwater

Action ID: 3
Operable Unit: 04

Action Name:
Record of Decision
Action Taken Date:
09/29/2005
Event Code:
Not reported
Contact Name:
Not reported
Contact Telephone:
Not reported
Event:
Not reported

Federal Facility: Y
Fiscal Year: 2005

NPL Status: Currently on the Final NPL

Superfund Alternative Agreement: N

Latitude: 33.906389 Longitude: -117.255700

EPA ID: CA4570024527

Contaminated Media: Soil
Action ID: 3
Operable Unit: 04

Action Name: Record of Decision
Action Taken Date: 09/29/2005
Event Code: Not reported
Contact Name: Not reported
Contact Telephone: Not reported
Event: Not reported

Federal Facility: Y
Fiscal Year: 2005

NPL Status: Currently on the Final NPL

Superfund Alternative Agreement:

Latitude: 33.906389 Longitude: -117.255700

EPA ID: CA4570024527 Contaminated Media: Free-phase NAPL

Action ID: 1
Operable Unit: 01

Action Name: Record of Decision
Action Taken Date: 06/20/1996
Event Code: Not reported

MAP FINDINGS Map ID

Direction Distance

EDR ID Number Elevation Site Database(s) **EPA ID Number**

MARCH AIR FORCE BASE (Continued)

1000169261

Contact Name: Not reported Contact Telephone: Not reported Event: Not reported

Federal Facility: Fiscal Year: 1996

NPL Status: Currently on the Final NPL

Superfund Alternative Agreement:

Latitude: 33.906389 Longitude: -117.255700

EPA ID: CA4570024527

Contaminated Media: Soil Action ID: Operable Unit: 01

Action Name: Record of Decision Action Taken Date: 06/20/1996 Not reported Event Code: Not reported Contact Name: Contact Telephone: Not reported Not reported Event: Federal Facility:

Fiscal Year: 1996

NPL Status: Currently on the Final NPL

Superfund Alternative Agreement:

Latitude: 33.906389 Longitude: -117.255700

EPA ID: CA4570024527

Contaminated Media: Soil Action ID: 1 Operable Unit: 01

Action Name: Record of Decision Action Taken Date: 06/20/1996 **Event Code:** Not reported Not reported Contact Name: Contact Telephone: Not reported Not reported Event:

Federal Facility: Fiscal Year: 1996

Currently on the Final NPL NPL Status:

Superfund Alternative Agreement:

Latitude: 33.906389 Longitude: -117.255700

EPA ID: CA4570024527 Contaminated Media: Not reported Action ID:

Operable Unit: 02

Action Name: Record of Decision Action Taken Date: 04/01/2004

Not reported **Event Code:** Contact Name: Not reported Contact Telephone: Not reported Event: Not reported

Federal Facility: Fiscal Year: 2004

NPL Status: Currently on the Final NPL

Direction Distance

Elevation Site Database(s) EPA ID Number

MARCH AIR FORCE BASE (Continued)

1000169261

EDR ID Number

Superfund Alternative Agreement: N

Latitude: 33.906389 Longitude: -117.255700

US INST CONTROLS:

Name: MARCH AIR FORCE BASE

Address: 22 CSG/CC Address 2: Not reported

City, State, Zip: RIVERSIDE, CA 92518
EPA ID: CA4570024527
Action Name: ROD Amendment

Action ID: 1
Operable Unit: 01

Actual Date: 08/01/2017
Contaminated Media: Soil Gas
Event Code: Not reported
Contact Name: Not reported
Contact Telephone: Not reported
Event: Not reported

Federal Facility: Y
Fiscal Year: 2017

NPL Status: Currently on the Final NPL

Superfund Alternative Agreement: N

Latitude: 33.906389 Longitude: -117.255700

Name: MARCH AIR FORCE BASE

Address: 22 CSG/CC Address 2: Not reported

City,State,Zip: RIVERSIDE, CA 92518
EPA ID: CA4570024527
Action Name: Record of Decision

Action ID: 3 Operable Unit: 04 09/29/2005 Actual Date: Contaminated Media: Soil Event Code: Not reported Not reported Contact Name: Not reported Contact Telephone: Not reported Event:

Federal Facility: Y
Fiscal Year: 2005

NPL Status: Currently on the Final NPL

Superfund Alternative Agreement: N

Latitude: 33.906389 Longitude: -117.255700

Name: MARCH AIR FORCE BASE

Address: 22 CSG/CC Address 2: Not reported

City,State,Zip: RIVERSIDE, CA 92518
EPA ID: CA4570024527
Action Name: Record of Decision

Action ID: 4
Operable Unit: 02

Actual Date: 05/11/2004

Direction Distance

Elevation Site Database(s) EPA ID Number

MARCH AIR FORCE BASE (Continued)

1000169261

EDR ID Number

Contaminated Media: Groundwater
Event Code: Not reported
Contact Name: Not reported
Contact Telephone: Not reported
Event: Not reported

Federal Facility: Y
Fiscal Year: 2004

NPL Status: Currently on the Final NPL

Superfund Alternative Agreement: N

Latitude: 33.906389 Longitude: -117.255700

Name: MARCH AIR FORCE BASE

Address: 22 CSG/CC Address 2: Not reported

City,State,Zip: RIVERSIDE, CA 92518
EPA ID: CA4570024527
Action Name: Record of Decision

 Action ID:
 4

 Operable Unit:
 02

 Actual Date:
 05/11/2004

Contaminated Media: Soil

Event Code: Not reported
Contact Name: Not reported
Contact Telephone: Not reported
Event: Not reported

Federal Facility: Y
Fiscal Year: 2004

NPL Status: Currently on the Final NPL

Superfund Alternative Agreement: N

Latitude: 33.906389 Longitude: -117.255700

Name: MARCH AIR FORCE BASE

Address: 22 CSG/CC Address 2: Not reported

City,State,Zip: RIVERSIDE, CA 92518
EPA ID: CA4570024527
Action Name: Record of Decision

Action ID: 5
Operable Unit: 02

Actual Date: 09/30/2005 Contaminated Media: Soil

Event Code:

Contact Name:

Contact Telephone:

Event:

Not reported

Not reported

Not reported

Not reported

Federal Facility: Y
Fiscal Year: 2005

NPL Status: Currently on the Final NPL

Superfund Alternative Agreement: N

Latitude: 33.906389 Longitude: -117.255700

ROD:

Name: MARCH AIR FORCE BASE

Address: 22 CSG/CC

Direction Distance

Elevation Site Database(s) EPA ID Number

MARCH AIR FORCE BASE (Continued)

1000169261

EDR ID Number

 City, State, Zip:
 RIVERSIDE, CA 92518

 EPA ID:
 CA4570024527

RG: 9
Site ID: 902761
Action: FF ESD

Operable Unit Number: EAST MARCH - SOILS/GW

SEQ ID:

Action Completion: 2000-08-24 00:00:00

NPL Status: Final
Non NPL Status: Not reported

Name: MARCH AIR FORCE BASE

Address: 22 CSG/CC

 City, State, Zip:
 RIVERSIDE, CA 92518

 EPA ID:
 CA4570024527

RG: 9 Site ID: 902761

Action: FF ROD (RCRA Statement of Basis/RTC)

Operable Unit Number: EAST MARCH - SOILS/GW

SEQ ID: 1

Action Completion: 1996-06-20 00:00:00

NPL Status: Final

Non NPL Status: Not reported

Name: MARCH AIR FORCE BASE

Address: 22 CSG/CC City,State,Zip: RIVERSIDE, CA 92518

EPA ID: CA4570024527 RG: 9

Site ID: 902761

Action: FF ROD (RCRA Statement of Basis/RTC)

Operable Unit Number: BASEWIDE

SEQ ID: 3

Action Completion: 2005-09-29 00:00:00

NPL Status: Final
Non NPL Status: Not reported

Name: MARCH AIR FORCE BASE

Address: 22 CSG/CC

City,State,Zip: RIVERSIDE, CA 92518 EPA ID: CA4570024527

RG: 9 Site ID: 902761

Action: FF ROD (RCRA Statement of Basis/RTC)

Operable Unit Number: WEST MARCH - SOILS/GW

SEQ ID: 4

Action Completion: 2004-05-11 00:00:00

NPL Status: Final
Non NPL Status: Not reported

Name: MARCH AIR FORCE BASE

Address: 22 CSG/CC

City,State,Zip: RIVERSIDE, CA 92518 EPA ID: CA4570024527

RG: 9 Site ID: 902761

Action: FF ROD (RCRA Statement of Basis/RTC)

Direction Distance

Elevation Site Database(s) EPA ID Number

MARCH AIR FORCE BASE (Continued)

1000169261

EDR ID Number

Operable Unit Number: WEST MARCH - SOILS/GW

SEQ ID: 5

Action Completion: 2005-09-30 00:00:00

NPL Status: Final
Non NPL Status: Not reported

Name: MARCH AIR FORCE BASE

Address: 22 CSG/CC

City,State,Zip: RIVERSIDE, CA 92518

EPA ID: CA4570024527

RG: 9 Site ID: 902761

Action: FF ROD (RCRA Statement of Basis/RTC)

Operable Unit Number: SITEWIDE GW

SEQ ID: 6

Action Completion: 2019-04-22 00:00:00

NPL Status: Final
Non NPL Status: Not reported

Name: MARCH AIR FORCE BASE

Address: 22 CSG/CC

 City,State,Zip:
 RIVERSIDE, CA 92518

 EPA ID:
 CA4570024527

 RG:
 9

Site ID: 902761

Action: FF ROD (RCRA Statement of Basis/RTC)

Operable Unit Number: WEST MARCH - SOILS/GW

SEQ ID: 7

Action Completion: 2004-04-01 00:00:00

NPL Status: Final
Non NPL Status: Not reported

Name: MARCH AIR FORCE BASE

Address: 22 CSG/CC

City,State,Zip: RIVERSIDE, CA 92518 EPA ID: CA4570024527

RG: 9 Site ID: 902761

Action: FF ROD Amendment
Operable Unit Number: EAST MARCH - SOILS/GW

SEQ ID:

Action Completion: 2017-08-01 00:00:00

NPL Status: Final
Non NPL Status: Not reported

Name: MARCH AIR FORCE BASE

Address: 22 CSG/CC

City,State,Zip: RIVERSIDE, CA 92518 EPA ID: CA4570024527

RG: 9 Site ID: 902761

Action: FF ROD Amendment
Operable Unit Number: EAST MARCH - SOILS/GW

SEQ ID: 2

Action Completion: 2019-02-25 00:00:00

NPL Status: Final
Non NPL Status: Not reported

MAP FINDINGS Map ID

Direction Distance

EDR ID Number Elevation Site **EPA ID Number** Database(s)

MARCH AIR FORCE BASE (Continued)

1000169261

N/A

Name: MARCH AIR FORCE BASE

Address: 22 CSG/CC

RIVERSIDE, CA 92518 City,State,Zip:

EPA ID: CA4570024527

RG: Site ID: 902761

FF ROD Amendment Action: Operable Unit Number: WEST MARCH - SOILS/GW

SEQ ID:

Action Completion: 2016-12-12 00:00:00

NPL Status: Final Non NPL Status: Not reported

PRP:

STATE OF CALIFORNIA/DEPT. OF HEALTH SERVICES PRP Name:

STATE OF CALIFORNIA/DEPT. OF WATER QUALITY

U.S. AIR FORCE U.S. AIR FORCE

MARCH AIR FORCE BASE CA BOND EXP. PLAN S105960470 Α1

North

1/2-1 **MORENO VALLEY, CA 92518**

0.608 mi.

3208 ft. Site 1 of 2 in cluster A Relative: CA BOND EXP. PLAN:

Higher Reponsible Party: FEDERAL FACILITY SITE CLEANUP WORKPLAN

Project Revenue Source Company: Not reported Actual: Project Revenue Source Addr: Not reported 1483 ft. Project Revenue Source City, St, Zip: Not reported

Project Revenue Source Desc: The Department will either enter into an interagency agreement with the

Department of Defense of issue an order for oversight/monitoring of the Air Force's cleanup efforts. DHS has budgeted \$100,000 for its oversight/monitoring costs. DHS will recover 100 percent of direct costs plus staff costs and overhead related to the project. The Department of Defense will pay all costs

associated with remedial investigation and cleanup activities.

Site Description: The site is a U.S. Air Force Base.

The initial assessment at this site identified hazardous waste disposal on base Hazardous Waste Desc:

in landfills, burning pits, dry wells, and ground disposal. Several types of wastes associated with aircraft and general maintenance were identified, including fuels, oils, polychlorinated biphenyls (PCBs), pesticides, low-level radiation, and the solvents trichloroethylene (TCE) and perchloroethylene (PCE).

Threat To Public Health & Env: Past disposal practices at March Air Force Base pose a threat to surface and

ground water. Work to date has identified ground water contamination on and off base, and recently, in private wells east of the base perimeter. There is no

known exposure at this time.

Site Activity Status: The installation restoration program has been initiated at this base. Currently

the program is in the confirmation/quantification step of the mitigation

process. DHS's oversight has increased due to contamination of drinking water

supplies.

MAP FINDINGS Map ID

Direction Distance

EDR ID Number Elevation Site Database(s) **EPA ID Number**

A2 MARCH AIR RESERVE BASE **ENVIROSTOR** S104241831 North 3,545 ACRES; EAST OF RIVERSIDE **HIST Cal-Sites** N/A

RIVERSIDE, CA 92518 1/2-1

0.608 mi.

3208 ft. Site 2 of 2 in cluster A

Relative: **ENVIROSTOR:**

Higher MARCH AIR RESERVE BASE Name: Address: 3,545 ACRES; EAST OF RIVERSIDE Actual: RIVERSIDE, CA 92518

City,State,Zip: 1483 ft.

Facility ID: 33970004 Status: Active Status Date: 07/13/1998 Site Code: 400689

Federal Superfund Site Type: Site Type Detailed: Open Base Acres: 2500 NPL: YES

SMBRP, RWQCB 8 - Santa Ana, US EPA Regulatory Agencies:

Lead Agency: **US EPA** Program Manager: Stephen Niou Supervisor: Eileen Mananian Division Branch: Cleanup Cypress

Assembly: 61 Senate: 31 Special Program: **DSMOA** Restricted Use: NO

NONE SPECIFIED Site Mgmt Req:

Funding: **DERA** Latitude: 33.89608 Longitude: -117.2552

APN: NONE SPECIFIED

AIRCRAFT MAINTENANCE, AIRFIELD OPERATIONS, DEGREASING FACILITY, DRY Past Use:

> CLEANING, ENGINE TESTING/REPAIR, FIRE TRAINING AREAS, FUEL - AIRCRAFT STORAGE/ REFUELING, FUEL - VEHICLE STORAGE/ REFUELING, LANDFILL -DOMESTIC, MACHINE SHOP, OFFICE BUILDING, OIL/WATER SEPARATORS,

PAINT/DEPAINT FACILITY

Potential COC: Lead Polychlorinated biphenyls (PCBs Polynuclear aromatic

hydrocarbons (PAHs Tetrachloroethylene (PCE TPH-diesel TPH-JET FUEL

1,1,1-Trichloroethane (TCA Trichloroethylene (TCE Carbon

tetrachloride Chloroform

Confirmed COC: 30013-NO 30018-NO Polynuclear aromatic hydrocarbons (PAHs

Tetrachloroethylene (PCE TPH-diesel 1,1,1-Trichloroethane (TCA

Trichloroethylene (TCE Chloroform Carbon tetrachloride TPH-JET FUEL

Potential Description: OTH, SOIL

ALESSANDRO ARMY AIR FIELD Alias Name:

Alias Type: Alternate Name Alias Name:

Alias Type: Alternate Name Alias Name: 110033608665 Alias Type: EPA (FRS#) Alias Name: DOD100285300 Alias Type: GeoTracker Global ID Alias Name: T10000005654 GeoTracker Global ID Alias Type: Alias Name: T10000005916

Alias Type: GeoTracker Global ID Alias Name: 16985 Alias Type: **RB-PCA**

Direction Distance

Elevation Site Database(s) EPA ID Number

MARCH AIR RESERVE BASE (Continued)

S104241831

EDR ID Number

Alias Name: 400689

Alias Type: Project Code (Site Code)

Alias Name: 33970004

Alias Type: Envirostor ID Number

Completed Info:

Completed Area Name: PROJECT WIDE
Completed Sub Area Name: Not reported

Completed Document Type: Site Inspections/Visit (Non LUR)

Completed Date: 07/12/2006
Comments: Not reported

Completed Area Name: OU2
Completed Sub Area Name: Not reported

Completed Document Type: Remedial Action Plan

Completed Date: 09/29/2005

Comments: DTSC has concurred with the OU2A ROD of March Air Reserve Base. The

OU2A ROD addresses Sites 1, 11, 37, and 39. The key provisions of this ROD include institutional controls for Sites 1 and 11 where residual PAHs exist in the soil that are incompatible with unrestricted land use. The Air Force agreed to incorporate institutional control provisions into the base master plan. In case of base closure, the AF will require the purchasers to enter into State land Use Covenants with DTSC as a condition of land transfer.

Sites 37 and 39 require no further actions.

Completed Area Name: OU 1 Completed Sub Area Name: STE34

Completed Document Type: * Remedial or Removal Design

Completed Date: 07/11/1996
Comments: Not reported

Completed Area Name: PCAS
Completed Sub Area Name: STE33

Completed Document Type: * Remedial or Removal Design

Completed Date: 07/08/1996
Comments: Not reported

Completed Area Name: Sites With No Operable Unit

Completed Sub Area Name: PANER

Completed Document Type: Operation and Maintenance Report

Completed Date: 06/17/1996

Comments: O&M Site 33(PANERO): The Site 33 Pump and Treat System (PTS) consists

of flow equalization tanks, an oil-water separator, air stripping, thermal oxidation of air stripper off-gas, and granular activated carbon polishing of the air stripper effluent. An internal combustion engine is used to treat vapors recovered by vapor extraction of the pumping wells. The PTS is designed to sustain continuous operation

without direct operator control. Periodic surveillance and maintenance will be required to ensure reliable operation and compliance with regulatory requirements. Process performing monitoring of the vapor and water treatment systems will be conducted. This includes on-site sampling and tests of the influent streams, intermittent treatment points and the effluent streams to verify satisfactory operation, and timely change-out of the GAC treatment units to maintain regulatory discharge limits and cost

effectiveness. Preventive equipment maintenance tasks, in accordance with the manufacturers recommend -ations, will be performed along

Map ID MAP FINDINGS
Direction

Distance EDR ID Number
Elevation Site EDR ID Number

MARCH AIR RESERVE BASE (Continued)

S104241831

with routine maintenance and record keeping activities. Normally, one field technician will be required to perform the routine O&M tasks, including well inspections and maintenance, pump overhauls, process instrument calibrations, equipment repairs and replacements. The manufacturer shall have local service representatives capable of responding to equipment failures or problems within 3 hours of initial contact.

Completed Area Name: OU 1 Completed Sub Area Name: SIT31

Completed Document Type: Operation and Maintenance Plan

Completed Date: 05/08/1996 Comments: Not reported

Completed Area Name: OU 1 Completed Sub Area Name: SIT31

Completed Document Type: * Remedial or Removal Design

Completed Date: 05/08/1996

Comments: DES - SITE 31: This is part of OU #1. The practice of dis- charging solvents on the ground reportedly occurred from about the mid-1950

solvents on the ground reportedly occurred from about the mid-1950s to the mid-1970s. In addition, floor drains from maintenance shops may have leaked solvents to the subsurface. The primary contaminants of concern at Site 31 are Trichloro- ethylene (PCE), and traces of other chlorinated solvents. The contaminants are contained within the soils and the groundwater and will require remediation to prevent further contamination of the OU#1 groundwater. Extensive studies to identify source locations, determine site characteristics and evaluate cost effective remedial alternatives have been performed. A dual phase extraction technology coupled with granular activated carbon treatment of extracted groundwater and soil vapor has been selected based on a pilot scale system shown to be a cost- effective method for remediation of this Site. The treatment system shall discharge treated water that will have a daily average concentration of 0.5 ppb TCE or less, and never will exceed a concentration of 5 ppb TCE. Treated groundwater will be reinjected into the aquifer combined with discharge of excess water to the Heacock Storm drain and/or the base sanitary sewer system, as required. Installation of process equipment, surface piping and electrical facilities is planned for the end of April, and startup of the system July 1996. This remedial action complies with the statutory preference for remedies as specified in the Record of Decision (ROD) for OU#1. 'O&M SITE 31: The Site 31 dual phase extraction and treatment system is designed to sustain continuous operation without direct operator control. Periodic surveillance and maintenance will be required to ensure reliable operation and compliance with regulatory requirement. Process performing monitoring of the vapor and water treatment systems will be conducted. This includes on-site sampling and tests of the influent streams, intermittent treatment points and the effluent streams to verify satisfactory operation, and timely change-out of the GAC treat- ment units to maintain regulatory discharge limits and cost effectiveness. Preventive equipment maintenance tasks, in accordance with the manufacturers recommendations, will be performed along with routine maintenance and record keeping activities. It is expected that the carbon change-out frequency will gradually decrease as the soil and groundwater contaminant levels decline with ongoing treatment. Initially the change-outs may occur once every 1-2 months and subsequently may

Map ID Direction Distance Elevation MAP FINDINGS

Site EDR ID Number

Database(s) EPA ID Number

MARCH AIR RESERVE BASE (Continued)

S104241831

decrease to once or twice a year for the groundwater treatment system. Normally, one field technician will be required to perform the routine O&M tasks, including wells inspections and maintenance, pump overhauls, process instrument calibrations, equipment repairs and replacements. Status reports along with analytical results and discharge records will be prepared and submitted as reqired for satisfactory operating control and regulatory compliance requirements. Qualified supervisory personnel will oversee execution of the O&M tasks to minimize costs, and ensure timely and accurate operating reports.

Completed Area Name: OU2 Completed Sub Area Name: SIT11

Completed Document Type: Removal Action Completion Report

Completed Date: 05/01/1996

Comments:

RA - SITE 11: Site 11 is part of OU#2. It includes an area designated as the Liquid Fuels Management, Bulk Storage Facility. The leaking fuel line section was between the tank car unloading dock (Fuel Pump Station Building 2202 and Building 2340. These fuel lines transport fuels from the fuel storage tanks tot he flight line to enable refueling of aircraft. Leakage of the fuel line was discovered when March AFB personnel noticed a loss in line pressure during an

integrity test of a section of the line between the fuel pump station and the flight line. Visual indications of a fuel leak were also observed in and around the concrete valult located adjacent to the fuel pump station. The objective of the Immediate Response Action was to remove and replace the leaking section of the sub-surface JP-8 fuel line. This was accomplished within a very tight schedule (approx. seven days) to prevent the use of outside trucks for delivery of fuels to the aircrafts. The removal action consisted of trenching to expose the sub-surface fuel lines and associated vault area including the demolishing and removal of overlaying asphalt and concrete, the removal of a 230 foot of JP-8 fuel line and a 210 foot section of an inactive JP-8 line was also removed, the placement of a new 8 inch steel JP-8 fuel line and a 12 inch steel road crossing sleeve and reconstruction of demolished concrete vault.

Approximately, 380 cubic yards of contaminated soil was removed and stockpiled at Site 15 for remediation. Upon getting the new pipe section on-line the general site area was landscaped and restored to the original condition to the extent possible. This included the backfilling maximum dry density of the soil, and the replacement of the overlaying asphalt.

Completed Area Name: OU2

Completed Sub Area Name: STE 1
Completed Document Type: Feasibility Study Report

Completed Date: 03/25/1996
Comments: Not reported

Completed Area Name: OU 1 Completed Sub Area Name: STE 9

Completed Document Type: Feasibility Study Report

Completed Date: 03/25/1996

Comments: RIFS - SITE 9: The removal of the OW/S will eliminate a potential

source area for groundwater contamination in the future. This Site Specific Action Memorandum was prepared to evaluate and identify the most effective remedial alternative to remove the OW/S and dispose of Map ID
Direction
Distance

Elevation

MAP FINDINGS

Site Database(s) EPA ID Number

MARCH AIR RESERVE BASE (Continued)

S104241831

EDR ID Number

the expected 100 cubic yards of oil contaminated soil. On-base consolidation with Site 6 lined waste cell provides the maximum level of regulatory compliance within the lowest cost level and is compatible with land use. Site 9 is recommended for military reuse under the Joint Power Authority preferred alternative. Site 9 vicinity may potentially have Beechy's Squirrel and Burrowing Owl, but excavation activities will be focused on the OW/S. No potential wetlands are located in Site 9 vicinity. 'RIFS - SITE 1: Soil sampling at Site 1 detected polycyclic aromatic hydrocarfons (PAHs) as contaminant of concerns. Ground- water samples detected metals; however, only manganese was detected above US Environmental Protection Agency Preliminary remediation Goals (PRGs). Soil from Site 1 was excavated during construction of the Air National Guard Alert Facility. Approximately, 3,100 cubic yards of PAH contaminated soil has been stockpiled on-site under plastic sheeting pending disposal. The risk assessment for Site 1 determined that no human health risk was present at the site because the exposure pathway was limited. Now that the soil has been disturbed, the soil stockpiled at Site 1 needs to be removed to preclude further exposure. This Site Specific Action Memorandum was prepared to evaluate and identify the most effective disposal alternative. The site is planned for Air National Guard use and will remain in military use. Site 1 is not a habitat for any endangered species and no perennial wetlands are located in its vicinity.

Completed Area Name: OU 1 Completed Sub Area Name: STE10

Completed Document Type: * Remedial or Removal Design

Completed Date: 02/02/1996
Comments: Not reported

Completed Area Name: OU 1 Completed Sub Area Name: STE15

Completed Document Type: * Remedial or Removal Design

Completed Date: 02/02/1996

Comments: DES - SITE 10: This is part of OU#1. The drainage channel, which was

installed prior to 1940, has reportedly received various oils, hydraulic fluids, diesel fuel, jet fuel, waste paints, paint strippers, paint thinners, battery acids and solvents. The drainage channel is concretelined (since the 1960s) up to the eastern boundary of the base where it discharges to the Perris Valley storm drain. The objectives of this remediation of contaminated sediment from Site 10, pursuant to the cleanup criteria set forth in the final OU#1 Record of Decision (ROD). Approximately 15 cubic yards of sediment material will be removed from the concrete-lined channel and transported off-site to Candelaria Environmental for bioremediation. 'DES - SITE 15: This is also part of OU#1. The Fire Training Area (FTA), Site 15, was developed in 1978 and was reportedly constructed by placing an underdrain system and gravel over a clay liner. Firefighting water, solutions of Aqueous Film Forming Form (AFFF) and residual fuel used during training exercises were drained to a formely unlined water holding pond located adjacent to the FTA. Approximately 6000 gallons per year of contaminated JP-4 have been burned in training exercises since the facility was constructed in 1978. The primary contaminants of concern are Benzene, Naphthalene, 2-Methylnaphthalene and Phenanthrene. The remedial actions for Site 15 will require the handling of two streams; the evaporation pond water and soils

Map ID MAP FINDINGS
Direction

Distance EDR ID Number
Elevation Site EPA ID Number

MARCH AIR RESERVE BASE (Continued)

S104241831

contaminated with PAHs. Approximately 4,500 gallons of water, from the evaporation pond, will be transferred to a base sewer inlet located one-half mile from Site 15 using a 5,000-gallon vacuum truck supplied by Environmental Dynamic. Approximately 8,950 tons of contaminated soil will be transported off-site to Candelaria Environmental for bioremediation. The objectives of this remedial action were set forth in the final OU# 1 Record of Decision (ROD).

Completed Area Name: OU-3
Completed Sub Area Name: Not reported
Completed Document Type: Remedial Action Plan
Completed Date: 09/14/1995

Completed Date: 09/14/199
Comments: RAP OU#

ents: RAP OU#3: This ROD/RAP presents the remedial alternative selected to remediate soil and groundwater that is contaminated with petroleum

hydrocarbons and solvent beneath Operable Unit #3 (OU#3). OU#3, which encompasses the former Panero Fueling facility, is located on the aircraft apron, between the flightline shops and the taxiway. The major components of the selected alternative include: 1. Institutional control, including fencing, site use restriction, and deed restriction of groundwater use. 2. Quarterly groundwater monitoring. 3. Continued free product recovery. 4. Soil remediation using soil vapor extracion and bioventing. 5. Groundwater source remediation using surfactant and in-situ bioremediation. 6.

Groundwater dissolved plume treatment using groundwater pump and treat (Air Strippers) system. The remedy is estimated to achieve cleanup goals within 30 years. Approximate cost: \$22,251,655.00

Completed Area Name: OU 1 Completed Sub Area Name: STE34

Completed Document Type: Removal Action Completion Report

Completed Date: 07/11/1996
Comments: Not reported

Completed Area Name: OU 1 Completed Sub Area Name: STE34

Completed Document Type: Operation and Maintenance Report

Completed Date: 07/11/1996

Comments: O&M - SITE 34: An area near the oil/water separator, which was

improperly installed and is adjacent to Site 34, has been identified as a potential source of the mainly hydrocarbon contamination further to the northwest. In March 1994 the AF installed and began the operation of a bioventing treatability study project at Site 34 to determine the effectiveness of bioventing at this site. This study was completed in July 1996 and successfully demonstrated the effectiveness of bioventing for this site. The Operation and Maintenance (O&M) phase will consist of monthly checks of the

bioventing system, completion of operation/maintenance/repair manuals and respiration tests every 6 months of operation. In addition,

oxygen, carbon dioxide and hydrocarbon concentrations from the vapor monitoring wells will be monitored on a monthly basis. The O&M of the bioventing system will be performed for a duration of one year after installation and start-up. Data collected from the monthly monitoring is evaluated and used as the basis for adjusting the air flow into the subsurface. Preventive equipment maintenance tasks, in accordance

with the manufacturers recommendations, will be performed along with routing maintenance and record keeping activities. Status reports will be prepared and submitted as required for satisfactory operating Map ID
Direction
Distance

Site

Elevation

MAP FINDINGS

Database(s)

S104241831

EDR ID Number

EPA ID Number

MARCH AIR RESERVE BASE (Continued)

control and regulatory compliance requirements. Qualified supervisory personnel will oversee execution of the O&M tasks to minimize costs, and ensure timely and accurate operating reports. 'DES -SITE 34: The design of the bioventing system was included in the treatability study document. A Remedial Action Workplan was submitted in July 1996 that considered bioventing the final remedial alternative at Site 34. This is consistent with the Operable Unit #1 (OU#1) signed Record of Decision (ROD). The primary advantage in using bioventing is the low cost to install, operate, maintain and monitor the system as compared to other remediation technology. The treatability study has demonstrated that the bioventing at Site 34 of the hydrocarbon contamination is cost effective, has minimal environmental impact and will achieve the cleanup standards set in the OU#1 ROD. Bioventing is the process of delivering oxygen by forced air into the soil to stimulate or enhance the natural biodegradation process of petroleum hydrocarbon contaminants within the soil. The existing bioventing system at Site 34 was designed with excess air injection capacity, therefore, it may be possible to tap into this system for use at the adjacent sites. 'RA - SITE 34: Soil contaminants detected during the RI/FS conducted at Site 34 include VOCs, SVOCs, Pesticides/PCBs, Oil and Grease, JP-4 and Diesel Fuel. The Air Force (AF) will characterize the newly discovered contamination at Site 34 using a soil gas survey which will provide potential locations for soil borings based on contaminant concentrations. The AF installed and successfully demonstrated the effectiveness of a bioventing system at this Site. The objectives of this remedial action is to determine the extent of the new hydrocarbon contamination at the oil/water separator, to evaluate and select the best approach to biovent the site, and to monitor that the bioremedial approach is achieving groundwater protection standards as established in the OU#1 Record of Decision (ROD).

Completed Area Name: OU-3
Completed Sub Area Name: Not reported
Completed Document Type: Remedial Action Plan

Completed Date: 11/13/1996 Comments: RAP - OU#

RAP - OU#3(SITE 33): This Decision Document (DD), which is equivilant to a Remedial Action Plan (RAP), presents the selected Removal Action upgrade for March Air Reserve Base (MARB) Operable Unit #3 pump and Treat System. This removal action upgrade is selected to increase jet fuel (JP-4) free product recovery rates at OU#3. The State of California, both DTSC and the Santa Ana Regional Water Quality Control Board (RWQCB), signed a Record of Decision (ROD) for OU#3 in September 1995. However, the US Environmental Protection Agency(USEPA) and the Air Force Reserves (AFRs) declined to sign the ROD at the last minute; the USEPA invoking the petroleum exclusion section of CERCLA and the AFRs stating that the preferred alternative in the ROD is too expensive. Therefore, after considerable efforts, all parties agreed to expand and upgrade the existing free product recovery system as an interim remedy for the JP-4 free product beneath OU#3. This action addresses only JP-4 free product and does not address all contamination remaining at the site. the DD went through the RAP requirement of public review and comment.

Completed Area Name: PCAS
Completed Sub Area Name: STE18

Completed Document Type: Removal Action Completion Report

Direction Distance

Elevation Site Database(s) EPA ID Number

MARCH AIR RESERVE BASE (Continued)

S104241831

EDR ID Number

Completed Date: 04/07/1999
Comments: Not reported

Completed Area Name: OU2 Completed Sub Area Name: STE39

Completed Document Type: Removal Action Completion Report

Completed Date: 03/12/1999
Comments: Not reported

Completed Area Name: OU2 Completed Sub Area Name: STE39

Completed Document Type: * Remedial or Removal Design

Completed Date: 02/23/1999
Comments: Not reported

Completed Area Name: OU2 Completed Sub Area Name: STE36

Completed Document Type: Operation and Maintenance Report

Completed Date: 02/07/2000

Comments: Site 36 - OM: A dual phase extraction system, which combines soil

vapor extraction with groundwater extraction, is in operation at site 36. This document contains the Operation and Maintenance (O&M) procedures relating to operation and maintenance activities to be

conducted at Site 36.

Completed Area Name: OU2 Completed Sub Area Name: STE36

Completed Document Type: Removal Action Completion Report

Completed Date: 05/26/1999 Comments: Not reported

Completed Area Name: PCAS
Completed Sub Area Name: STE18

Completed Document Type: * Remedial or Removal Design

Completed Date: 07/21/1998
Comments: Not reported

Completed Area Name: OU2
Completed Sub Area Name: Not reported

Completed Document Type: Remedial Investigation Workplan

Completed Date: 08/26/2005

Comments: Although there are unresolved issues, DTSC agrees the finalization of

the work plan and leaves comments on fate and transport of VOCs and on off-base migration of VOC plumes to be discussed/disputed when the

RI report becomes available.

Completed Area Name: OU 1 Completed Sub Area Name: EGETS

Completed Document Type: Operation and Maintenance Report

Completed Date: 10/04/2006

Comments: The 1st Quarter 2006 OU1 Process Monitoring report is finalized

Completed Area Name: OU 1 Completed Sub Area Name: EGETS

Completed Document Type: Operation and Maintenance Report

Completed Date: 12/27/2007

Comments: As a secondary document, no comment letter is required.

Direction Distance

Elevation Site Database(s) EPA ID Number

MARCH AIR RESERVE BASE (Continued)

S104241831

EDR ID Number

Completed Area Name: PCAS Completed Sub Area Name: SITE2

Completed Document Type: Operation and Maintenance Report

Completed Date: 02/05/2007

Comments: routine monitoring report

Completed Area Name: PCAS
Completed Sub Area Name: STE18

Completed Document Type: Operation and Maintenance Report

Completed Date: 02/05/2007

Comments: routine monitoring report

Completed Area Name: PCAS Completed Sub Area Name: STE27

Completed Document Type: Operation and Maintenance Report

Completed Date: 02/05/2007

Comments: routine monitoring report

Completed Area Name: PCAS Completed Sub Area Name: STE33

Completed Document Type: Operation and Maintenance Report

Completed Date: 02/05/2007

Comments: Routine monitoring report reviewed by RWQCB

Completed Area Name: OU 1
Completed Sub Area Name: Not reported
Completed Document Type: Application
Completed Date: 10/30/2007
Comments: Not reported

Completed Area Name: PROJECT WIDE Completed Sub Area Name: Not reported

Completed Document Type: 5 Year Review Reports

Completed Date: 09/02/2009

Comments: 5 year review report accepted

Completed Area Name: PROJECT WIDE
Completed Sub Area Name: Not reported
Completed Document Type: Monitoring Report
Completed Date: 06/08/2010

Comments: The report may be finalized

Completed Area Name: OU 1 Completed Sub Area Name: EGETS

Completed Document Type: Operations and Maintenance Plan Amendment

Completed Date: 01/06/2011

Comments: DTSC sent a no-comment letter.

Completed Area Name: PROJECT WIDE
Completed Sub Area Name: Not reported
Completed Document Type: Monitoring Report
Completed Date: 04/19/2011

Comments: Secondary document, no approval required.

Completed Area Name: OU2
Completed Sub Area Name: SITE8

Completed Document Type: Pilot/Treatability Study Report

Direction Distance

Elevation Site Database(s) EPA ID Number

MARCH AIR RESERVE BASE (Continued)

S104241831

EDR ID Number

Completed Date: 03/29/2012

Comments: Data to be used in Sites 8 & 36 FFS

Completed Area Name: PROJECT WIDE
Completed Sub Area Name: Not reported
Completed Document Type: Monitoring Report
Completed Date: 05/08/2014

Comments: secondary document for groundwater monitoring data

Completed Area Name: PROJECT WIDE
Completed Sub Area Name: Not reported
Completed Document Type: Fact Sheets
Completed Date: 08/01/2004
Comments: Not reported

Completed Area Name: PROJECT WIDE
Completed Sub Area Name: Not reported
Completed Document Type: Fact Sheets
Completed Date: 08/01/2003
Comments: Not reported

Completed Area Name: OU 1

Completed Sub Area Name: Not reported

Completed Document Type: Record of Decision w/ESD

Completed Date: 01/29/2014

Comments: The remedy for site soil has been changed to excavation and disposal

Completed Area Name: OU 1 Completed Sub Area Name: FT29

Completed Document Type: Remedial Investigation Report

Completed Date: 08/20/2013
Comments: Not reported

Completed Area Name: OU 1
Completed Sub Area Name: Not reported

Completed Document Type: Operation and Maintenance Plan

Completed Date: 08/19/2013
Comments: Not reported

Completed Area Name: PROJECT WIDE
Completed Sub Area Name: Not reported
Completed Document Type: Remedial Action Plan
Completed Date: 08/19/2013

Comments: Not reported

Completed Area Name: * BASEWIDE

Completed Document Type: Quality Assurance Workplan

Not reported

Completed Date: 08/08/2013

Completed Sub Area Name:

Comments: Accepted on Aug 8, 2013

Completed Area Name: * BASEWIDE Completed Sub Area Name: Not reported

Completed Document Type: Operation and Maintenance Report

Completed Date: 07/16/2013
Comments: Not reported

Direction Distance Elevation

vation Site Database(s) EPA ID Number

MARCH AIR RESERVE BASE (Continued)

S104241831

EDR ID Number

Completed Area Name: * BASEWIDE
Completed Sub Area Name: Not reported
Completed Document Type: Monitoring Report
Completed Date: 12/18/2013
Comments: Not reported

Completed Area Name: OU 5 Completed Sub Area Name: Site 49

Completed Document Type: Monitoring Report 08/21/2014
Comments: Not reported

Completed Area Name: OU 5 Completed Sub Area Name: Site 49

Completed Document Type: Monitoring Report 08/05/2015
Comments: Not reported

Completed Area Name: OU 5 Completed Sub Area Name: Site 49

Completed Document Type: Monitoring Report
Completed Date: 04/27/2017
Comments: Not reported

Completed Area Name: OU 5 Completed Sub Area Name: Site 49

Completed Document Type: Record of Decision O5/30/2019
Comments: Not reported

Completed Area Name: PROJECT WIDE Completed Sub Area Name: Not reported

Completed Document Type: Land Use Restriction Monitoring Report

Completed Date: 03/12/2014
Comments: Not reported

Completed Area Name: OU 5 Completed Sub Area Name: Site 49

Completed Document Type: Site Characterization Workplan

Completed Date: 01/06/2016
Comments: 01/06/2016

Completed Area Name: OU 1 Completed Sub Area Name: EGETS

Completed Document Type: Operation and Maintenance Report

Completed Date: 06/10/2015 Comments: Not reported

Completed Area Name: OU2 Completed Sub Area Name: SITE8

Completed Document Type: Pilot Study/Treatability Workplan

Completed Date: 11/12/2015
Comments: Not reported

Completed Area Name: OU 5 Completed Sub Area Name: Site 49

Completed Document Type: Remedial Investigation / Feasibility Study

Direction

Elevation Site Database(s) EPA ID Number

MARCH AIR RESERVE BASE (Continued)

S104241831

EDR ID Number

Completed Date: 09/21/2017 Comments: Not reported

Completed Area Name: OU 1 Completed Sub Area Name: SIT31

Completed Document Type: Record of Decision
Completed Date: 05/30/2019
Comments: Not reported

Completed Area Name: PROJECT WIDE Completed Sub Area Name: Not reported

Completed Document Type: Record of Decision - Amendment

Completed Date: 06/22/2016
Comments: Not reported

Completed Area Name: PROJECT WIDE Completed Sub Area Name: Not reported

Completed Document Type: Preliminary Assessment Work Plan

Completed Date: 11/10/2016 Comments: Not reported

Completed Area Name: OU 1 Completed Sub Area Name: FT29

Completed Document Type: Remedial Investigation Report

Completed Date: 07/13/2017
Comments: Not reported

Completed Area Name: PROJECT WIDE Completed Sub Area Name: Not reported

Completed Document Type: Remedial Investigation Report

Completed Date: 08/03/2017
Comments: Not reported

Completed Area Name: OU 1
Completed Sub Area Name: EGETS

Completed Document Type: Quality Assurance Workplan

Completed Date: 01/03/2018
Comments: Not reported

Completed Area Name: OU2 Completed Sub Area Name: STE 1

Completed Document Type: Remedial Action Completion Report

Completed Date: 04/24/2018
Comments: Not reported

Completed Area Name: OU 1 Completed Sub Area Name: FT29

Completed Document Type: Remedial Action Completion Report

Completed Date: 04/23/2018
Comments: Not reported

Completed Area Name: OU 5
Completed Sub Area Name: Site 49
Completed Document Type: Proposed Plan
Completed Date: 07/05/2018
Comments: Not reported

Direction Distance Elevation

evation Site Database(s) EPA ID Number

MARCH AIR RESERVE BASE (Continued)

S104241831

EDR ID Number

Completed Area Name: OU 1
Completed Sub Area Name: STE34
Completed Document Type: Proposed Plan
Completed Date: 06/07/2018
Comments: Not reported

Completed Area Name: * BASEWIDE Completed Sub Area Name: Not reported

Completed Document Type: 5 Year Review Reports

Completed Date: 11/27/2019 Comments: Not reported

Completed Area Name: PROJECT WIDE Completed Sub Area Name: Not reported

Completed Document Type: Site Characterization Workplan

Completed Date: 02/15/2018
Comments: Not reported

Completed Area Name: OU 5 Completed Sub Area Name: Site 49

Completed Document Type: Removal Action Completion Report

Completed Date: 03/30/2021 Comments: Not reported

Completed Area Name: OU 5 Completed Sub Area Name: Site 49

Completed Document Type: Monitoring Report 08/05/2020 Comments: Not reported

Completed Area Name: OU 5
Completed Sub Area Name: Site 49
Completed Document Type: Monitoring Plan
Completed Date: 03/30/2021
Comments: Not reported

Completed Area Name: PROJECT WIDE
Completed Sub Area Name: Not reported
Completed Document Type: Correspondence
Osyl16/2017
Comments: Not reported

Completed Area Name: PROJECT WIDE Completed Sub Area Name: Not reported

Completed Document Type: Federal Facility Agreement

Completed Date: 06/28/2017
Comments: Not reported

Future Area Name: Not reported Not reported Future Sub Area Name: Future Document Type: Not reported Future Due Date: Not reported Schedule Area Name: Not reported Not reported Schedule Sub Area Name: Schedule Document Type: Not reported Schedule Due Date: Not reported Schedule Revised Date: Not reported Map ID MAP FINDINGS

Direction Distance

Elevation Site Database(s) EPA ID Number

MARCH AIR RESERVE BASE (Continued)

S104241831

EDR ID Number

Calsite:

Name: March Air Reserve Base

Address: 3,545 ACRES; EAST OF RIVERSIDE

City: RIVERSIDE
Region: GLENDALE
Facility ID: 33970004
Facility Type: OPEN

Type: OPEN MILITARY BASE

Branch: SC

Branch Name: OMF-SOUTHERN CALIF

File Name: Not reported State Senate District: 07131998

Status: ANNUAL WORKPLAN (AWP) - ACTIVE SITE Status Name: ANNUAL WORKPLAN - ACTIVE SITE Lead Agency: ENVIRONMENTAL PROTECTION AGENCY

NPL: Listed SIC Code: 97

SIC Name: NATIONAL SECURITY/INTERNATIONAL AFFAIRS

Access: Not reported Cortese: Not reported

Hazardous Ranking Score:

Date Site Hazard Ranked:

Groundwater Contamination:

Staff Member Responsible for Site:

Supervisor Responsible for Site:

Not reported

SNIOU

Not reported

Region Water Control Board: SA

Region Water Control Board Name: SANTA ANA Lat/Long Direction: Not reported Lat/Long (dms): 0 0 0 0 0 0 0 0 Lat/long Method: Not reported Lat/Long Description: Not reported

State Assembly District Code: 62
State Senate District Code: 32
Facility ID: 33970004
Activity: RAP

Activity Name: REMEDIAL ACTION PLAN / RECORD OF DECISION

AWP Code:

Proposed Budget:

AWP Completion Date:

Revised Due Date:

Comments Date:

OU2

12312004

12312004

Revised Due Date:

O6302006

Not reported

Est Person-Yrs to complete: 0

Estimated Size: Not reported Request to Delete Activity: Not reported Activity Status: AWP

Definition of Status: ANNUAL WORKPLAN - ACTIVE SITE

Liquids Removed (Gals): 0 Liquids Treated (Gals): 0

Action Included Capping:
Well Decommissioned:
Action Included Fencing:
Removal Action Certification:
Activity Comments:
Not reported
Not reported
Not reported

For Commercial Reuse: 0
For Industrial Reuse: 0
For Residential Reuse: 0
Unknown Type: 0

Map ID MAP FINDINGS

Direction Distance Elevation

vation Site Database(s) EPA ID Number

MARCH AIR RESERVE BASE (Continued)

S104241831

EDR ID Number

Facility ID: 33970004 DES Activity: Activity Name: **DESIGN** AWP Code: STE34 Proposed Budget: AWP Completion Date: 07111996 Revised Due Date: Not reported Comments Date: 07111996 Est Person-Yrs to complete:

Estimated Size:

Request to Delete Activity:

Activity Status:

Not reported

Not reported

Not reported

AWP

Definition of Status: ANNUAL WORKPLAN - ACTIVE SITE

0

Liquids Removed (Gals): 0 Liquids Treated (Gals): 0

For Commercial Reuse:

Action Included Capping:

Well Decommissioned:

Action Included Fencing:

Removal Action Certification:

Activity Comments:

Not reported

Not reported

Not reported

For Industrial Reuse: 0 For Residential Reuse: 0 Unknown Type: 0 33970004 Facility ID: Activity: DES Activity Name: **DESIGN** AWP Code: STE33 Proposed Budget: 0 AWP Completion Date: 07081996 Revised Due Date: Not reported Comments Date: 07081996

Est Person-Yrs to complete: 0

Estimated Size: Not reported Request to Delete Activity: Not reported Activity Status: AWP

Definition of Status: ANNUAL WORKPLAN - ACTIVE SITE

Liquids Removed (Gals): 0
Liquids Treated (Gals): 0

Action Included Capping:

Well Decommissioned:

Action Included Fencing:

Removal Action Certification:

Activity Comments:

Not reported

Not reported

Not reported

Not reported

For Commercial Reuse: 0
For Industrial Reuse: 0
For Residential Reuse: 0
Unknown Type: 0
Facility ID: 33970004
Activity: OM

Activity Name: OPERATION & MAINTENANCE

AWP Code: PANER
Proposed Budget: 0
AWP Completion Date: 06171996
Revised Due Date: Not reported
Comments Date: 06171996

Est Person-Yrs to complete: 0

MAP FINDINGS Map ID Direction

Distance

Elevation Site Database(s) **EPA ID Number**

MARCH AIR RESERVE BASE (Continued)

S104241831

EDR ID Number

Estimated Size: Not reported Not reported Request to Delete Activity: Activity Status: AWP

Definition of Status: ANNUAL WORKPLAN - ACTIVE SITE

Liquids Removed (Gals): 0 Liquids Treated (Gals): 0

Action Included Capping: Not reported Not reported Well Decommissioned: Action Included Fencing: Not reported Removal Action Certification: Not reported **Activity Comments:** Not reported

For Commercial Reuse: 0 For Industrial Reuse: 0 For Residential Reuse: 0 Unknown Type: 0 Facility ID: 33970004 Activity: OM

Activity Name: **OPERATION & MAINTENANCE**

AWP Code: SIT31 Proposed Budget: 0

AWP Completion Date: 05081996 Revised Due Date: Not reported Comments Date: 05081996 Est Person-Yrs to complete: Estimated Size: Not reported

Not reported Request to Delete Activity: **Activity Status: AWP**

Definition of Status: ANNUAL WORKPLAN - ACTIVE SITE

Liquids Removed (Gals): Liquids Treated (Gals): 0

Action Included Capping: Not reported Well Decommissioned: Not reported Action Included Fencing: Not reported Removal Action Certification: Not reported Not reported **Activity Comments:**

For Commercial Reuse: 0 For Industrial Reuse: 0 For Residential Reuse: 0 Unknown Type: 0

33970004 Facility ID: Activity: DES Activity Name: DESIGN AWP Code: SIT31 Proposed Budget:

AWP Completion Date: 05081996 Revised Due Date: Not reported Comments Date: 05081996

Est Person-Yrs to complete:

Estimated Size: Not reported Request to Delete Activity: Not reported **Activity Status:**

Definition of Status: ANNUAL WORKPLAN - ACTIVE SITE

0 Liquids Removed (Gals): Liquids Treated (Gals): 0

Action Included Capping: Not reported Well Decommissioned: Not reported Action Included Fencing: Not reported

Direction Distance

Elevation Site Database(s) **EPA ID Number**

MARCH AIR RESERVE BASE (Continued)

S104241831

EDR ID Number

Removal Action Certification: Not reported Not reported **Activity Comments:**

For Commercial Reuse: 0 For Industrial Reuse: 0 For Residential Reuse: 0 Unknown Type: 0 33970004 Facility ID: Activity: RA

Activity Name: REMOVAL ACTION

AWP Code: SIT11 Proposed Budget: 0 AWP Completion Date: 05011996 Revised Due Date: Not reported Comments Date: 05011996 Est Person-Yrs to complete:

Estimated Size: Not reported Not reported Request to Delete Activity: AWP **Activity Status:**

ANNUAL WORKPLAN - ACTIVE SITE Definition of Status:

380 Liquids Removed (Gals): Liquids Treated (Gals): 0

Action Included Capping: Not reported Well Decommissioned: Not reported Action Included Fencing: Not reported

Removal Action Certification:

Activity Comments: CONTAMINATED SOIL REMOVED AND STOCKPILED AT SITE 15 FOR REMEDIATION

For Commercial Reuse: 0 For Industrial Reuse: 0 For Residential Reuse: 0 Unknown Type: 0 33970004 Facility ID: Activity:

Activity Name: REMEDIAL INVESTIGATION / FEASIBILITY STUDY

AWP Code: STE 1 Proposed Budget: 0 AWP Completion Date: 03251996 Revised Due Date: Not reported 03251996 Comments Date: 0

Est Person-Yrs to complete:

Estimated Size: Not reported Request to Delete Activity: Not reported Activity Status:

Definition of Status: ANNUAL WORKPLAN - ACTIVE SITE

Liquids Removed (Gals): 0 Liquids Treated (Gals): 0

Action Included Capping: Not reported Well Decommissioned: Not reported Action Included Fencing: Not reported Removal Action Certification: Not reported **Activity Comments:** Not reported

For Commercial Reuse: 0 For Industrial Reuse: 0 0 For Residential Reuse: Unknown Type: 0 Facility ID: 33970004 Activity: **RIFS**

Activity Name: REMEDIAL INVESTIGATION / FEASIBILITY STUDY

Direction Distance

EDR ID Number Elevation Site Database(s) **EPA ID Number**

MARCH AIR RESERVE BASE (Continued)

S104241831

AWP Code: STE 9 Proposed Budget: 0 AWP Completion Date: 03251996 Revised Due Date: Not reported 03251996 Comments Date:

Est Person-Yrs to complete:

Estimated Size: Not reported Not reported Request to Delete Activity: Activity Status: AWP

Definition of Status: ANNUAL WORKPLAN - ACTIVE SITE

Liquids Removed (Gals): 0 Liquids Treated (Gals): 0

Action Included Capping: Not reported Well Decommissioned: Not reported Action Included Fencing: Not reported Removal Action Certification: Not reported **Activity Comments:** Not reported

For Commercial Reuse: For Industrial Reuse: 0 0 For Residential Reuse: Unknown Type: 0 33970004 Facility ID: Activity: DES Activity Name: **DESIGN** AWP Code: STE10 Proposed Budget: ٥ AWP Completion Date: 02021996 Revised Due Date: Not reported 02021996 Comments Date:

Est Person-Yrs to complete: 0

Estimated Size: Not reported Request to Delete Activity: Not reported **Activity Status:**

ANNUAL WORKPLAN - ACTIVE SITE Definition of Status:

Liquids Removed (Gals): Liquids Treated (Gals):

Action Included Capping: Not reported Well Decommissioned: Not reported Action Included Fencing: Not reported Removal Action Certification: Not reported **Activity Comments:** Not reported For Commercial Reuse: 0

For Industrial Reuse: 0 For Residential Reuse: 0 Unknown Type: Facility ID: 33970004 Activity: DES Activity Name: **DESIGN** AWP Code: STE15 Proposed Budget: AWP Completion Date: 02021996 Revised Due Date: Not reported 02021996 Comments Date:

Est Person-Yrs to complete:

Estimated Size: Not reported Request to Delete Activity: Not reported **Activity Status: AWP**

MAP FINDINGS Map ID Direction

Distance

EDR ID Number Elevation Site Database(s) **EPA ID Number**

MARCH AIR RESERVE BASE (Continued)

S104241831

Definition of Status: ANNUAL WORKPLAN - ACTIVE SITE

Liquids Removed (Gals): 0 Liquids Treated (Gals): 0

Action Included Capping: Not reported Well Decommissioned: Not reported Action Included Fencing: Not reported Removal Action Certification: Not reported **Activity Comments:** Not reported

For Commercial Reuse: For Industrial Reuse: 0 For Residential Reuse: 0 Unknown Type: 0 Facility ID: 33970004 Activity: RAP

REMEDIAL ACTION PLAN / RECORD OF DECISION Activity Name:

AWP Code: Proposed Budget: AWP Completion Date: 09141995

Revised Due Date: Not reported 09141995 Comments Date:

Est Person-Yrs to complete: 0

Estimated Size: Not reported Request to Delete Activity: Not reported

Activity Status: AWP

Definition of Status: ANNUAL WORKPLAN - ACTIVE SITE

Liquids Removed (Gals): Liquids Treated (Gals):

Action Included Capping: Not reported Well Decommissioned: Not reported Action Included Fencing: Not reported Not reported Removal Action Certification: **Activity Comments:** Not reported

For Commercial Reuse: For Industrial Reuse: 0 0 For Residential Reuse: Unknown Type: 0 Facility ID: 33970004 Activity: RA

REMOVAL ACTION Activity Name:

AWP Code: STE34 Proposed Budget: 0 AWP Completion Date: 07111996 Revised Due Date: Not reported 07111996 Comments Date:

Est Person-Yrs to complete: 0

Estimated Size: Not reported Request to Delete Activity: Not reported

Activity Status: **AWP**

ANNUAL WORKPLAN - ACTIVE SITE Definition of Status:

Liquids Removed (Gals): Liquids Treated (Gals): 0

Action Included Capping: Not reported Not reported Well Decommissioned: Action Included Fencing: Not reported Removal Action Certification: Not reported Activity Comments: Not reported

For Commercial Reuse:

Direction Distance

EDR ID Number Elevation Site Database(s) **EPA ID Number**

MARCH AIR RESERVE BASE (Continued)

S104241831

For Industrial Reuse: 0 0 For Residential Reuse: Unknown Type: n Facility ID: 33970004 Activity: OM

Activity Name: **OPERATION & MAINTENANCE**

AWP Code: STE34 Proposed Budget: AWP Completion Date: 07111996 Revised Due Date: Not reported 07111996 Comments Date:

Est Person-Yrs to complete:

Estimated Size: Not reported Request to Delete Activity: Not reported Activity Status: **AWP**

Definition of Status: ANNUAL WORKPLAN - ACTIVE SITE

Liquids Removed (Gals): 0 Liquids Treated (Gals): 0

Action Included Capping: Not reported Well Decommissioned: Not reported Action Included Fencing: Not reported Removal Action Certification: Not reported **Activity Comments:** Not reported

For Commercial Reuse: For Industrial Reuse: 0 For Residential Reuse: 0 Unknown Type: 0 Facility ID: 33970004 Activity: **RAP**

REMEDIAL ACTION PLAN / RECORD OF DECISION Activity Name:

AWP Code: OU-3 Proposed Budget: 0 AWP Completion Date:

11131996 Revised Due Date: Not reported 11131996 Comments Date:

Est Person-Yrs to complete:

Not reported Estimated Size: Request to Delete Activity: Not reported **AWP Activity Status:**

ANNUAL WORKPLAN - ACTIVE SITE Definition of Status:

Liquids Removed (Gals): 0 Liquids Treated (Gals): 0

Action Included Capping: Not reported Not reported Well Decommissioned: Action Included Fencing: Not reported Removal Action Certification: Not reported **Activity Comments:** Not reported

For Commercial Reuse: 0 For Industrial Reuse: 0 For Residential Reuse: 0 Unknown Type: 0 Facility ID: 33970004 Activity: RA

Activity Name: REMOVAL ACTION

AWP Code: SITEB Proposed Budget: AWP Completion Date: 04102000

Direction Distance Elevation

EDR ID Number Site Database(s) **EPA ID Number**

MARCH AIR RESERVE BASE (Continued)

S104241831

Revised Due Date: Not reported 04102000 Comments Date: Est Person-Yrs to complete: n

Estimated Size: Not reported Request to Delete Activity: Not reported Activity Status: **AWP**

Definition of Status: ANNUAL WORKPLAN - ACTIVE SITE

Liquids Removed (Gals): Liquids Treated (Gals):

Action Included Capping: Not reported Not reported Well Decommissioned: Not reported Action Included Fencing: Not reported Removal Action Certification: **Activity Comments:** Not reported

For Commercial Reuse: For Industrial Reuse: 0 For Residential Reuse: 0 Unknown Type: 0

33970004 Facility ID:

Activity: RA

Activity Name: REMOVAL ACTION

AWP Code: SITE8 Proposed Budget: AWP Completion Date: 12312006 Revised Due Date: Not reported Comments Date: Not reported

Est Person-Yrs to complete:

Estimated Size: Not reported Request to Delete Activity: Not reported **Activity Status: AWP**

Definition of Status: ANNUAL WORKPLAN - ACTIVE SITE

Liquids Removed (Gals): 0 Liquids Treated (Gals):

Action Included Capping: Not reported Not reported Well Decommissioned: Action Included Fencing: Not reported Removal Action Certification: Not reported **Activity Comments:** Not reported

For Commercial Reuse: 0 For Industrial Reuse: 0 0 For Residential Reuse: Unknown Type: 0

33970004 Facility ID: Activity: RA

Activity Name: REMOVAL ACTION

AWP Code: STE18 Proposed Budget:

AWP Completion Date: 04071999 Revised Due Date: Not reported Comments Date: 04071999

Est Person-Yrs to complete:

Estimated Size: Not reported Not reported Request to Delete Activity: **Activity Status: AWP**

ANNUAL WORKPLAN - ACTIVE SITE **Definition of Status:**

Liquids Removed (Gals): Liquids Treated (Gals): 0

MAP FINDINGS Map ID Direction

Distance

Elevation Site Database(s) **EPA ID Number**

MARCH AIR RESERVE BASE (Continued)

S104241831

EDR ID Number

Action Included Capping: Not reported Not reported Well Decommissioned: Action Included Fencing: Not reported

Removal Action Certification: Ν **Activity Comments:**

GROUNDWATER LEVELS ARE DEPRESSED TO EXPOSE CONTAMINATED SATURATED SOIL

FOR CLEANUP BY COMBINED SOIL VAPOR EXTRACTION, AND SOIL AERATION/BIO-

VENTING. SVE = 137 SCFM

For Commercial Reuse: For Industrial Reuse: 0 For Residential Reuse: 0 Unknown Type: 0

Facility ID: 33970004 Activity:

Activity Name: **OPERATION & MAINTENANCE**

AWP Code: SITE8 Proposed Budget: AWP Completion Date: 12312005 Revised Due Date: 06302007 Comments Date: Not reported

Est Person-Yrs to complete: 0

Estimated Size: Not reported Request to Delete Activity: Not reported

Activity Status: **AWP**

Definition of Status: ANNUAL WORKPLAN - ACTIVE SITE

Liquids Removed (Gals): 0 Liquids Treated (Gals): 0

Action Included Capping: Not reported Well Decommissioned: Not reported Action Included Fencing: Not reported Removal Action Certification: Not reported **Activity Comments:** Not reported

For Commercial Reuse: 0 For Industrial Reuse: 0 For Residential Reuse: 0 0 Unknown Type: 33970004 Facility ID: Activity: RA

Activity Name: REMOVAL ACTION

AWP Code: STE39 Proposed Budget: 0 03121999 AWP Completion Date: Revised Due Date: Not reported Comments Date: 03121999

Est Person-Yrs to complete:

Estimated Size: Not reported Request to Delete Activity: Not reported

Activity Status: AWP

ANNUAL WORKPLAN - ACTIVE SITE Definition of Status:

3000 Liquids Removed (Gals): Liquids Treated (Gals): 3000 **Action Included Capping:** Not reported Well Decommissioned: Not reported Not reported Action Included Fencing:

Removal Action Certification:

A BIOVENTING (AIR INJECTION) WELL, TWO BIOVENTING MONITORING PROBES. **Activity Comments:**

CONVEYANCE PIPING. AN AIR BLOWER. AND MECHANICAL AND ELECTRICAL

APPURTENANCES.

Direction Distance Elevation

Site Database(s) **EPA ID Number**

MARCH AIR RESERVE BASE (Continued)

S104241831

EDR ID Number

For Commercial Reuse: 0 For Industrial Reuse: For Residential Reuse: 0 Unknown Type: 0

33970004 Facility ID: Activity: DES Activity Name: **DESIGN** AWP Code: STE39 Proposed Budget: AWP Completion Date: 02231999 Revised Due Date: Not reported 02231999 Comments Date:

Est Person-Yrs to complete: Estimated Size: Not reported Request to Delete Activity: Not reported AWP Activity Status:

ANNUAL WORKPLAN - ACTIVE SITE **Definition of Status:**

Liquids Removed (Gals): Liquids Treated (Gals):

Action Included Capping: Not reported Not reported Well Decommissioned: Action Included Fencing: Not reported Removal Action Certification: Not reported **Activity Comments:** Not reported

For Commercial Reuse: 0 For Industrial Reuse: 0 For Residential Reuse: 0 Unknown Type: 0 33970004 Facility ID: Activity: DES Activity Name: **DESIGN** AWP Code: SITE8 Proposed Budget: AWP Completion Date: 12312004

Revised Due Date: 12312006 Comments Date: Not reported Est Person-Yrs to complete:

Estimated Size:

Not reported Request to Delete Activity: Not reported AWP **Activity Status:**

ANNUAL WORKPLAN - ACTIVE SITE **Definition of Status:**

Liquids Removed (Gals): 0 Liquids Treated (Gals): 0

Action Included Capping: Not reported Well Decommissioned: Not reported Action Included Fencing: Not reported Removal Action Certification: Not reported **Activity Comments:** Not reported

For Commercial Reuse: 0 For Industrial Reuse: 0 For Residential Reuse: 0 Unknown Type: 0 33970004 Facility ID: Activity: OM

Activity Name: **OPERATION & MAINTENANCE**

AWP Code: STE36 Proposed Budget: 0

Direction Distance

EDR ID Number Elevation Site Database(s) **EPA ID Number**

MARCH AIR RESERVE BASE (Continued)

S104241831

AWP Completion Date: 02072000 Revised Due Date: Not reported Comments Date: 02072000

Est Person-Yrs to complete:

Estimated Size: Not reported Request to Delete Activity: Not reported Activity Status: AWP

Definition of Status: ANNUAL WORKPLAN - ACTIVE SITE

Liquids Removed (Gals): Liquids Treated (Gals): 0

Action Included Capping: Not reported Well Decommissioned: Not reported Action Included Fencing: Not reported Removal Action Certification: Not reported **Activity Comments:** Not reported

For Commercial Reuse: For Industrial Reuse: 0 For Residential Reuse: 0 Unknown Type: 0

33970004 Facility ID:

Activity: RA

REMOVAL ACTION Activity Name:

AWP Code: STE36 Proposed Budget: AWP Completion Date: 05261999 Revised Due Date: Not reported Comments Date: 05261999 Est Person-Yrs to complete:

Estimated Size: Not reported Request to Delete Activity: Not reported Activity Status: AWP

Definition of Status: ANNUAL WORKPLAN - ACTIVE SITE

Liquids Removed (Gals): Liquids Treated (Gals):

Action Included Capping: Not reported Well Decommissioned: Not reported Action Included Fencing: Not reported

Removal Action Certification:

INSTALLATION OF A GROUNDWATER EXTRACTION AND TREATMENT SYSTEM IN **Activity Comments:**

COMBINATION WITH A SYSTEM FOR SOIL VAPOR EXTRACTION(SVE).

For Commercial Reuse: For Industrial Reuse: 0 For Residential Reuse: 0 Unknown Type: 0

Facility ID: 33970004 Activity: DES Activity Name: **DESIGN** AWP Code: STE18 Proposed Budget: n AWP Completion Date: 07211998 Revised Due Date: Not reported Comments Date: 07211998

Est Person-Yrs to complete: Estimated Size: Not reported Request to Delete Activity: Not reported

Activity Status: **AWP**

Definition of Status: ANNUAL WORKPLAN - ACTIVE SITE

MAP FINDINGS Map ID Direction

Distance

EDR ID Number Elevation Site Database(s) **EPA ID Number**

MARCH AIR RESERVE BASE (Continued)

Liquids Removed (Gals): 0 Liquids Treated (Gals): 0

Action Included Capping: Not reported Well Decommissioned: Not reported Action Included Fencing: Not reported Not reported Removal Action Certification: **Activity Comments:** Not reported

For Commercial Reuse: For Industrial Reuse: 0 For Residential Reuse: 0 Unknown Type: 0 Facility ID: 33970004

Activity: **CERT** Activity Name: CERTIFICATION

AWP Code: STE33 Proposed Budget: AWP Completion Date: 12312007 Revised Due Date: Not reported Comments Date: Not reported

Est Person-Yrs to complete: 0

Estimated Size: Not reported Request to Delete Activity: Not reported

Activity Status:

Definition of Status: ANNUAL WORKPLAN - ACTIVE SITE

Liquids Removed (Gals): Liquids Treated (Gals): 0

Action Included Capping: Not reported Well Decommissioned: Not reported Action Included Fencing: Not reported Removal Action Certification: Not reported **Activity Comments:** Not reported

For Commercial Reuse: 0 For Industrial Reuse: 0 For Residential Reuse: 0 0 Unknown Type: Facility ID: 33970004 Activity: **CERT**

Activity Name: CERTIFICATION

AWP Code: STE27 Proposed Budget: 0 12312006 AWP Completion Date: Revised Due Date: Not reported Comments Date: Not reported

Est Person-Yrs to complete:

Estimated Size: Not reported Request to Delete Activity: Not reported

Activity Status: AWP

ANNUAL WORKPLAN - ACTIVE SITE Definition of Status:

Liquids Removed (Gals): n Liquids Treated (Gals): 0

Action Included Capping: Not reported Well Decommissioned: Not reported Not reported Action Included Fencing: Removal Action Certification: Not reported **Activity Comments:** Not reported

For Commercial Reuse: For Industrial Reuse: 0 S104241831

Direction Distance

EDR ID Number Elevation Site Database(s) **EPA ID Number**

MARCH AIR RESERVE BASE (Continued)

For Residential Reuse: 0 Unknown Type: 0

33970004 Facility ID: Activity: **CERT**

CERTIFICATION Activity Name:

AWP Code: SITE8 Proposed Budget: n AWP Completion Date: 12312006 Revised Due Date: Not reported Comments Date: Not reported

Est Person-Yrs to complete:

Estimated Size: Not reported Request to Delete Activity: Not reported **Activity Status:** AWP

ANNUAL WORKPLAN - ACTIVE SITE Definition of Status:

Liquids Removed (Gals): Liquids Treated (Gals):

Action Included Capping: Not reported Well Decommissioned: Not reported Not reported Action Included Fencing: Removal Action Certification: Not reported **Activity Comments:** Not reported

For Commercial Reuse: 0 For Industrial Reuse: 0 For Residential Reuse: 0 Unknown Type: 0 Facility ID:

33970004 Activity: CERT

CERTIFICATION Activity Name:

AWP Code: SITE2 Proposed Budget: 12312006 AWP Completion Date: Revised Due Date: Not reported Comments Date: Not reported

Est Person-Yrs to complete:

Estimated Size: Not reported Request to Delete Activity: Not reported

Activity Status: AWP

ANNUAL WORKPLAN - ACTIVE SITE Definition of Status:

Liquids Removed (Gals): 0 Liquids Treated (Gals): 0

Action Included Capping: Not reported Well Decommissioned: Not reported Not reported Action Included Fencing: Not reported Removal Action Certification: **Activity Comments:** Not reported

For Commercial Reuse: 0 For Industrial Reuse: 0 For Residential Reuse: 0 Unknown Type: 0 33970004 Facility ID:

Activity: CERT Activity Name: **CERTIFICATION**

AWP Code: B2307 Proposed Budget: AWP Completion Date: 06302007 Revised Due Date: Not reported S104241831

Map ID MAP FINDINGS

Direction Distance

Elevation Site Database(s) EPA ID Number

MARCH AIR RESERVE BASE (Continued)

S104241831

EDR ID Number

Comments Date: Not reported

Est Person-Yrs to complete:

Estimated Size: Not reported Request to Delete Activity: Not reported Activity Status: AWP

Definition of Status: ANNUAL WORKPLAN - ACTIVE SITE

0

Liquids Removed (Gals): 0 Liquids Treated (Gals): 0

Action Included Capping:

Well Decommissioned:

Action Included Fencing:

Removal Action Certification:

Activity Comments:

Not reported

Not reported

Not reported

For Commercial Reuse: 0
For Industrial Reuse: 0
For Residential Reuse: 0
Unknown Type: 0

Facility ID: 33970004 Activity: CERT

Activity Name: CERTIFICATION

AWP Code: STE18
Proposed Budget: 0

AWP Completion Date: 12312007
Revised Due Date: Not reported
Comments Date: Not reported

Est Person-Yrs to complete:

Estimated Size: Not reported Request to Delete Activity: Not reported Activity Status: AWP

Definition of Status: ANNUAL WORKPLAN - ACTIVE SITE

Liquids Removed (Gals): 0 Liquids Treated (Gals): 0

Action Included Capping:
Well Decommissioned:
Action Included Fencing:
Removal Action Certification:
Activity Comments:
Not reported
Not reported
Not reported

For Commercial Reuse: 0
For Industrial Reuse: 0
For Residential Reuse: 0
Unknown Type: 0

Alternate Address: 2374 ACRES; EAST OF RIVERSIDE

Alternate City,St,Zip: RIVERSIDE, CA 92518
Alternate Address: 2990 GRAEBER STREET
Alternate City,St,Zip: MORENO VALLEY, CA 92518
Alternate Address: 3,545 ACRES; EAST OF RIVERSIDE

Alternate City, St, Zip: RIVERSIDE, CA 92518

Background Info: This facility is an active U.S. Air Reserve Base part of the the

Air Mobility Command (AMC). The Base's mission is to maintain an effective air to air refueling operation capability. Operations at the Base include: maintenance and repair of air- craft, vehicl es and equipment; operation of a photo lab and printing plant; an d fuel management. March AFB has historically generated the follo wing hazardous wastes: petroleum, oil and lubricants (POLs), chlo rinated and nonclorinated solvents, corrosives, antifreeze, paint and paint strippers, carbon removers and photographic chemicals. Past activities which have resulted in contamination at the base

MAP FINDINGS Map ID Direction

Distance Elevation

EPA ID Number Site Database(s)

MARCH AIR RESERVE BASE (Continued)

S104241831

EDR ID Number

include burning waste in fire fighting training exercises and di scharges to sanitary sewers and storm drains. Groundwater has bee n contaminated with trichloroethylene (TCE). Groundwater is the p rimary source of potable water in this area. There is a potential for contamination of soils and surface water. This base was incl uded on the NPL in 1989. A Federal Facilities Agreement (FFA) was signed between EPA, DHS, the Santa Ana RWQCB and the Air Force i n September 1990, to provide for the remediation of the Base. The Base has been divided into three groups, or operable units, whic h are similar to the State's removal actions, for remediation. Th ese groups are: 1) ground- water and soil for areas along the eas t boundary and off base plume, 2) groundwater and soil for areas not included in units 1 & 3, and 3) groundwater and soil in area

Comments Date: 02021996

Comments: the final OU#1 Record of Decision (ROD). Approximately 15 cubic y

Comments Date: 02021996

ards of sediment material will be removed from the concrete-lined Comments:

Comments Date: 02021996

Comments: channel and transported off-site to Candelaria Environmental for

Comments Date: 02021996

bioremediation. DES - SITE 15: This is also part of OU#1. The Comments:

Comments Date: 07241998

DES - SITE18: The remediation technology for Site 18 is based Comments:

Comments Date: 07241998

Comments: on depressing the groundwater levels to expose contaminated 07241998

Comments Date: Comments:

saturated soils for cleanup by combined soil vapor extraction,

Comments Date: 05011996

Comments: (Fuel Pump Station Building 2202 and Building 2340. These fuel I

Comments Date: 05011996

Comments: ines transport fuels from the fuel storage tanks tot he flight li

Comments Date: 05011996

Comments: ne to enable refueling of aircraft. Leakage of the fuel line was

Comments Date: 06011999

Comments: five extraction wells, 2) Constructing a small concrete pad to

Comments Date: 06011999

Comments: support process equipment. 3) Installing groundwater and vapor

Comments Date: 06011999

conveyance piping and other necessary equipment to convey soil Comments:

01311996 Comments Date:

Comments: RIFS - SITE L: This EE/CA has been prepared to address a removal Comments Date:

Comments: action proposed for Site L. The swimming pool was converted to a

01311996 Comments Date:

Comments:

waste disposal area for various base wastes including wastes oils Comments Date: 01311996

Comments: , solvents, asbestos-containing material, and polychlorinated Comments Date: 01311996

biphenyls (PCBs). The primary sources of contamination are the Comments:

Comments Date: 01311996

Comments: drums, transformers, or other bulk containers which may have been

Comments Date: 01311996

disposed of into the former swimming pool, the secondary source Comments:

Comments Date: 01311996

Comments: of contamination is soil or debris saturated with or containing

Comments Date: 01311996

Direction Distance Elevation

EPA ID Number Site Database(s)

MARCH AIR RESERVE BASE (Continued)

S104241831

EDR ID Number

Comments: high concentrations of contaminants in the immediate areas

Comments Date: 01311996

Comments: surrounding the primary source, and the concrete containment of

Comments Date: 01311996

Comments: the swimming pool area is also considered as a possible secondary

Comments Date:

Comments: source. The actual type and quantity of wastes in the pool are

01311996 Comments Date:

Comments: unknown at this time. If the wastes are not currently adequately

Comments Date: 01311996

Comments: contained, there is a likelihood that both the subsurface soils

01311996 Comments Date:

Comments: and/or groundwater may continue to be impacted by the wastes. Due

Comments Date: 01311996

to the variety of wastes which may be encountered and the Comments:

Comments Date: 01311996

differences in treating or disposing of those wastes, a Comments:

Comments Date: 01311996

Comments: combination of alternatives is proposed.

Comments Date: 02021996

DES - SITE 10: This is part of OU#1. The drainage channel, which Comments:

Comments Date: 02021996

Comments: was installed prior to 1940, has reportedly received various oils

Comments Date:

Comments: , hydraulic fluids, diesel fuel, jet fuel, waste paints, paint s

02021996 Comments Date:

Comments: trippers, paint thinners, battery acids and solvents. The draina

Comments Date: 02021996

Comments: ge channel is concretelined (since the 1960s) up to the eastern b

Comments Date: 02021996

Comments: oundary of the base where it discharges to the Perris Valley stor

Comments Date: 02021996

m drain. The objectives of this remediation of contaminated sedi Comments:

Comments Date: 02021996

ment from Site 10, pursuant to the cleanup criteria set forth in Comments:

Comments Date: 02021996 Comments: Fire Training Area (FTA), Site 15, was developed in 1978 and was

Comments Date: 02021996

Comments: reportedly constructed by placing an underdrain system and grave

Comments Date: 02021996

I over a clay liner. Firefighting water, solutions of Aqueous Fil Comments:

Comments Date: 02021996 m Forming Form (AFFF) and residual fuel used during training exer

Comments:

Comments Date: 02021996

Comments: cises were drained to a formely unlined water holding pond locate

Comments Date: 02021996

d adjacent to the FTA. Approximately 6000 gallons per year of co Comments:

Comments Date: 02021996 Comments: ntaminated JP-4 have been burned in training exercises since the

02021996 Comments Date:

facility was constructed in 1978. The primary contaminants of co Comments:

Comments Date: 02021996

Comments: ncern are Benzene, Naphthalene, 2-Methylnaphthalene and Phenanthr

Comments Date: 02021996

Comments: ene. The remedial actions for Site 15 will require the handling

Comments Date: 02021996

of two streams; the evaporation pond water and soils contaminated Comments:

Map ID MAP FINDINGS

Direction Distance Elevation

EDR ID Number EPA ID Number Site Database(s)

MARCH AIR RESERVE BASE (Continued)

S104241831

Comments Date: 02021996

with PAHs. Approximately 4,500 gallons of water, from the evapo Comments:

Comments Date: 02021996

Comments: ration pond, will be transferred to a base sewer inlet located on

Comments Date:

Comments: e-half mile from Site 15 using a 5,000-gallon vacuum truck suppli

Comments Date: 02021996

Comments: ed by Environmental Dynamic. Approximately 8,950 tons of contami

Comments Date: 02021996

Comments: nated soil will be transported off-site to Candelaria Environment

Comments Date: 02021996

al for bioremediation. The objectives of this remedial action we Comments:

Comments Date: 02021996

re set forth in the final OU# 1 Record of Decision (ROD). Comments:

Comments Date: 02072000

Comments: to be conducted at Site 36.

Comments Date: 02072000

Site 36 - OM: A dual phase extraction system, which combines soi Comments:

Comments Date:

Comments: I vapor extraction with groundwater extraction, is in operation a

Comments Date: 02072000

Comments: t site 36. This document contains the Operation and Maintenance

Comments Date: 02072000

(O&M) procedures relating to operation and maintenance activities Comments:

Comments Date: 02241999

DES - Site 39: The remedial design objective for Site 39 is to Comments:

Comments Date: 02241999

Comments: reduce the contaminant concentrations in the subsurface soil and

Comments Date: 02241999

Comments: prevent further degradation of groundwater through contaminant

Comments Date: 02241999

Comments: migration. The remedial system will include the installation of

Comments Date: 02241999

Comments: a soil bioventing system. The system will be comprised of a

Comments Date: 02241999

bioventing (air injection) well, two bioventing monitoring Comments:

Comments Date: 02241999

Comments: proves, conveyance piping, an air blower, and mechanical and

Comments Date: 02241999 Comments:

mechanical and electrical appurtenances. The estimated remedial

Comments Date: 02241999

Comments Date:

Comments: time is 2 years and the volume of soil to be treated is approx.

Comments: 3000 cubic yards.

02241999

Comments Date: 03251996

Comments:

RIFS - SITE 9: The removal of the OW/S will eliminate a potential Comments Date:

Comments:

source area for groundwater contamination in the future. This S Comments Date: 03251996

ite Specific Action Memorandum was prepared to evaluate and ident Comments:

03251996 Comments Date:

Comments: ify the most effective remedial alternative to remove the OW/S an

Comments Date: 03251996

d dispose of the expected 100 cubic yards of oil contaminated soi Comments:

Comments Date: 03251996

Comments: I. On-base consolidation with Site 6 lined waste cell provides t

03251996 Comments Date:

Map ID MAP FINDINGS

Direction Distance Elevation

on Site Database(s) EPA ID Number

MARCH AIR RESERVE BASE (Continued)

S104241831

EDR ID Number

Comments: he maximum level of regulatory compliance within the lowest cost

Comments Date: 03251996

Comments: level and is compatible with land use. Site 9 is recommended for

Comments Date: 03251996

Comments: military reuse under the Joint Power Authority preferred alterna

Comments Date: 03251996

Comments: tive. Site 9 vicinity may potentially have Beechy's Squirrel and

Comments Date: 03251996

Comments: Burrowing Owl, but excavation activities will be focused on the

Comments Date: 03251996

Comments: OW/S. No potential wetlands are located in Site 9 vicinity. RIF

Comments Date: 03251996

Comments: S - SITE 1: Soil sampling at Site 1 detected polycyclic aromatic

Comments Date: 03251996

Comments: hydrocarfons (PAHs) as contaminant of concerns. Ground- water sam

Comments Date: 03251996

Comments: ples detected metals; however, only manganese was detected above

Comments Date: 03251996

Comments: US Environmental Protection Agency Preliminary remediation Goals

Comments Date: 03251996

Comments: (PRGs). Soil from Site 1 was excavated during construction of th

Comments Date: 03251996

Comments: e Air National Guard Alert Facility. Approximately, 3,100 cubic y

Comments Date: 03251996

Comments: ards of PAH contaminated soil has been stockpiled on-site under p

Comments Date: 03251996

Comments: lastic sheeting pending disposal. The risk assessment for Site 1

Comments Date: 03251996

Comments: determined that no human health risk was present at the site beca

Comments Date: 03251996

Comments: use the exposure pathway was limited. Now that the soil has been

Comments Date: 03251996

Comments: disturbed, the soil stockpiled at Site 1 needs to be removed to p

Comments Date: 03251996

Comments: reclude further exposure. This Site Specific Action Memorandum w

Comments Date: 03251996

Comments: as prepared to evaluate and identify the most effective disposal

Comments Date: 03251996

Comments: alternative. The site is planned for Air National Guard use and w

Comments Date: 03251996

Comments: ill remain in military use. Site 1 is not a habitat for any enda

Comments Date: 03251996

Comments: ngered species and no perennial wetlands are located in its vicin

Comments Date: 03251996

Comments: ity.

Comments Date: 04081999

Comments: RA - SITE 18: The construction of the remedial action for Site 18

Comments Date: 04081999

Comments: was completed on February 23, 1999 and the system started on

Comments Date: 04081999

Comments: Friday 26, 1999. The remediation technology for Site 18 is based

Comments Date: 04081999

Comments: on depressing the groundwater levels to expose contaminated

Comments Date: 04081999

Comments: saturated soils for cleanup by combined soil vapor extraction, and

Comments Date: 04081999

Comments: soil aeration/bioventing, free product removal by vaporization

Map ID MAP FINDINGS

Direction Distance Elevation

EDR ID Number EPA ID Number Site Database(s)

MARCH AIR RESERVE BASE (Continued)

S104241831

Comments Date: 04081999

and phase separation as necessary, and dissolved through the Comments:

Comments Date: 04081999

Comments: groundwater pump and treat and by natural attenuation/biochemical

Comments Date:

Comments: degradation mechanisms. The extracted groundwater is pre-treated

Comments Date: 04081999

Comments: to remove any free product before transfer by pipline to the Site

Comments Date: 04081999

Comments: 31 treatment facility for treatment by granular activated carbon.

Comments Date: 04081999

Any free product is collected via skimmer pump and contained for Comments:

Comments Date: 04081999

Comments: disposal. A soil vapor extraction and treatment system (thermal

Comments Date: 04081999

Comments: oxidizer) unit was installed at site 18 to treat the recovered

Comments Date: 04081999

hydrocarbon vapors locally, before discharging to the atmosphere. Comments:

Comments Date: 05011996

Comments: RA - SITE 11: Site 11 is part of OU#2. It includes an area design

Comments Date: 05011996

Comments: ated as the Liquid Fuels Management, Bulk Storage Facility. The I

Comments Date: 05011996

eaking fuel line section was between the tank car unloading dock Comments:

Comments Date: 06011999

vapor and groundwater to the treatment pad. 4)Installing process Comments:

Comments Date: 06011999

Comments: equipment for treating contaminated soil vapor and groundwater.

Comments Date: 06011999

Comments: 5) Performing system startup including sampling of vapor and

Comments Date: 06011999

Comments: groundwater, and system optimization.

Comments Date: 06171996

Comments: O&M Site 33(PANERO): The Site 33 Pump and Treat System (PTS) cons

Comments Date: 06171996

Comments: ists of flow equalization tanks, an oil-water separator, air stri Comments Date: 06171996

Comments:

pping, thermal oxidation of air stripper off-gas, and granular ac

Comments Date: 06171996

tivated carbon polishing of the air stripper effluent. An interna Comments: Comments Date: 06171996

Comments: I combustion engine is used to treat vapors recovered by vapor ex

Comments Date:

traction of the pumping wells. The PTS is designed to sustain co Comments: Comments Date:

06171996 Comments:

ntinuous operation without direct operator control. Periodic surv Comments Date: 06171996

Comments: eillance and maintenance will be required to ensure reliable oper

Comments Date: 06171996 ation and compliance with regulatory requirements. Process perfor

Comments:

Comments Date: 06171996

Comments: ming monitoring of the vapor and water treatment systems will be

Comments Date: 06171996

conducted. This includes on-site sampling and tests of the influ Comments:

Comments Date: 06171996

Comments: ent streams, intermittent treatment points and the effluent strea

Comments Date: 06171996 Map ID MAP FINDINGS

Direction Distance Elevation

EPA ID Number Site Database(s)

MARCH AIR RESERVE BASE (Continued)

S104241831

EDR ID Number

Comments: ms to verify satisfactory operation, and timely change-out of the

Comments Date: 06171996

GAC treatment units to maintain regulatory discharge limits and Comments:

Comments Date: 06171996

Comments: cost effectiveness. Preventive equipment maintenance tasks, in a

Comments Date: 06171996

Comments: ccordance with the manufacturers recommend -ations, will be perfo

06171996 Comments Date:

Comments: rmed along with routine maintenance and record keeping activities

Comments Date: 06171996

. Normally, one field technician will be required to perform the Comments:

06171996 Comments Date:

Comments: routine O&M tasks, including well inspections and maintenance, p

Comments Date:

ump overhauls, process instrument calibrations, equipment repairs Comments:

Comments Date: 06171996

and replacements. The manufacturer shall have local service rep Comments:

Comments Date: 06171996

Comments: resentatives capable of responding to equipment failures or probl

Comments Date: 06171996

Comments: ems within 3 hours of initial contact.

Comments Date: 07111996

Comments: O&M - SITE 34: An area near the oil/water separator, which was im

Comments Date:

Comments: properly installed and is adjacent to Site 34, has been identifie

Comments Date: 07111996

Comments: d as a potential source of the mainly hydrocarbon contamination f

Comments Date:

Comments: urther to the northwest. In March 1994 the AF installed and bega

Comments Date: 07111996

Comments: n the operation of a bioventing treatability study project at Sit Comments Date: 07111996

Comments: e 34 to determine the effectiveness of bioventing at this site.

Comments Date:

This study was completed in July 1996 and successfully demonstrat Comments:

Comments Date: 07111996

Comments: ed the effectiveness of bioventing for this site. The Operation a

Comments Date:

Comments: nd Maintenance (O&M) phase will consist of monthly checks of the

Comments Date: 07111996

bioventing system, completion of operation/maintenance/repair man Comments:

Comments Date: 07111996

Comments: uals and respiration tests every 6 months of operation. In addit

Comments Date: 07111996 Comments:

ion, oxygen, carbon dioxide and hydrocarbon concentrations from t Comments Date: 07111996

Comments:

he vapor monitoring wells will be monitored on a monthly basis. T 07111996 Comments Date:

Comments:

he O&M of the bioventing system will be performed for a duration 07111996

Comments Date: of one year after installation and start-up. Data collected from Comments:

Comments Date:

Comments:

the monthly monitoring is evaluated and used as the basis for ad

Comments Date: 07111996

Comments: justing the air flow into the subsurface. Preventive equipment m

Comments Date: 07111996

aintenance tasks, in accordance with the manufacturers recommenda Comments:

Map ID MAP FINDINGS

Direction Distance Elevation

vation Site Database(s) EPA ID Number

MARCH AIR RESERVE BASE (Continued)

Comments Date: 07111996
Comments: tions, will be performed along with routing maintenance and recor

Comments Date: 07111996

Comments: d keeping activities. Status reports will be prepared and submit

Comments Date: 07111996

Comments: ted as required for satisfactory operating control and regulatory

Comments Date: 07111996

Comments: compliance requirements. Qualified supervisory personnel will o

Comments Date: 07111996

Comments: versee execution of the O&M tasks to minimize costs, and ensure t

Comments Date: 07111996

Comments: imely and accurate operating reports. DES -SITE 34: The design

Comments Date: 07111996

Comments: of the bioventing system was included in the treatability study d

Comments Date: 07111996

Comments: ocument. A Remedial Action Workplan was submitted in July 1996 t

Comments Date: 07111996

Comments: hat considered bioventing the final remedial alternative at Site

Comments Date: 07111996

Comments: 34. This is consistent with the Operable Unit #1 (OU#1) signed R

Comments Date: 07111996

Comments: ecord of Decision (ROD). The primary advantage in using bioventi

Comments Date: 07111996

Comments: ng is the low cost to install, operate, maintain and monitor the

Comments Date: 19 is the ic

Comments: system as compared to other remediation technology. The treatabi

Comments Date: 07111996

Comments: lity study has demonstrated that the bioventing at Site 34 of the

Comments Date: 07111996

Comments: hydrocarbon contamination is cost effective, has minimal environ

Comments Date: 07111996

Comments: mental impact and will achieve the cleanup standards set in the O

Comments Date: 07111996

Comments: U#1 ROD. Bioventing is the process of delivering oxygen by force

Comments Date: 07111996

Comments: d air into the soil to stimulate or enhance the natural biodegrad

Comments Date: 07111996

Comments: ation process of petroleum hydrocarbon contaminants within the so

Comments Date: 07111996

Comments: il. The existing bioventing system at Site 34 was designed with

Comments Date: 07111996

Comments: excess air injection capacity, therefore, it may be possible to t

Comments Date: 07111996

Comments: ap into this system for use at the adjacent sites. RA - SITE 34

Comments Date: 07111996

Comments: : Soil contaminants detected during the RI/FS conducted at Site 3

Comments Date: 07111996

Comments: 4 include VOCs, SVOCs, Pesticides/PCBs, Oil and Grease, JP-4 and

Comments Date: 07111996

Comments: Diesel Fuel. The Air Force (AF) will characterize the newly disc

Comments Date: 07111996

Comments: overed contamination at Site 34 using a soil gas survey which wil

Comments Date: 07111996

Comments: I provide potential locations for soil borings based on contamina

Comments Date: 07111996

Comments: nt concentrations. The AF installed and successfully demonstrated

Comments Date: 07111996

EDR ID Number

S104241831

Map ID MAP FINDINGS

Direction Distance Elevation

nce EDR ID Number ation Site Database(s) EPA ID Number

MARCH AIR RESERVE BASE (Continued)

S104241831

Comments: the effectiveness of a bioventing system at this Site. The obje

Comments Date: 07111996

Comments: ctives of this remedial action is to determine the extent of the

Comments Date: 07111996

Comments: new hydrocarbon contamination at the oil/water separator, to eval

Comments Date: 07111996

Comments: uate and select the best approach to biovent the site, and to mon

Comments Date: 07111996

Comments: itor that the bioremedial approach is achieving groundwater prote

Comments Date: 07111996

Comments: ction standards as established in the OU#1 Record of Decision (RO

Comments Date: 07111996 Comments: D). Comments Date: 07241998

Comments: and soil aeration/bioventing, free product removal by vaporiza-

Comments Date: 07241998

Comments: tion and phase separation as necessary, and dissolved through the

Comments Date: 07241998

Comments: groundwater pump and treat and by natural attenuation/biochemical

Comments Date: 07241998

Comments: degradation mechanisms. The extracted groundwater would be pre-

Comments Date: 07241998

Comments: treated to remove any free product before transfer by pipeline to

Comments Date: 07241998

Comments: the Site 31 treatment facility for treatment by granular acti-

Comments Date: 07241998

Comments: vated carbon. Any free product would be collected via skimmer

Comments Date: 07241998

Comments: pump and contained for disposal. A soil vapor extraction and

Comments Date: 07241998

Comments: treatment system(thermal oxidizer) unit will be installed at site

Comments Date: 07241998

Comments: 18 to treat the recovered hydrocarbon vapors locally, before

Comments Date: 07241998

Comments: discharging to the atmosphere.

Comments Date: 09141995

Comments: RAP OU#3: This ROD/RAP presents the remedial alternative selected

Comments Date: 09141995

Comments: to remediate soil and groundwater that is contaminated with petr

Comments Date: 09141995

Comments: oleum hydrocarbons and solvent beneath Operable Unit #3 (OU#3). O

Comments Date: 09141995

Comments: U#3, which encompasses the former Panero Fueling facility, is loc

Comments Date: 09141995

Comments: ated on the aircraft apron, between the flightline shops and the

Comments Date: 09141995

Comments: taxiway. The major components of the selected alternative include

Comments Date: 09141995

Comments: : 1. Institutional control, including fencing, site use restri

Comments Date: 09141995

Comments: ction, and deed restriction of groundwater use. 2. Quarterly grou

Comments Date: 09141995

Comments: ndwater monitoring. 3. Continued free product recovery. 4. Soil r

Comments Date: 09141995

Comments: emediation using soil vapor extracion and bioventing. 5. Groundwa

Comments Date: 09141995

Comments: ter source remediation using surfactant and in-situ bioremediatio

Direction Distance Elevation

EDR ID Number EPA ID Number Site Database(s)

MARCH AIR RESERVE BASE (Continued)

S104241831

Comments Date: 09141995

n. 6. Groundwater dissolved plume treatment using groundwater pum Comments:

Comments Date: 09141995

Comments: p and treat (Air Strippers) system. The remedy is estimated to ac

Comments Date: 09141995

Comments: hieve cleanup goals within 30 years. Approximate cost: \$22,251

Comments Date: 09141995 ,655.00 Comments: Comments Date: 11131996

Comments: RAP - OU#3(SITE 33): This Decision Document (DD), which is equivi

Comments Date: 11131996

lant to a Remedial Action Plan (RAP), presents the selected Remov Comments:

Comments Date: 11131996

al Action upgrade for March Air Reserve Base (MARB) Operable Unit Comments:

Comments Date:

Comments: #3 pump and Treat System. This removal action upgrade is select

Comments Date: 11131996

ed to increase jet fuel (JP-4) free product recovery rates at OU# Comments:

Comments Date:

Comments: 3. The State of California, both DTSC and the Santa Ana Regional

Comments Date: 11131996

Comments: Water Quality Control Board (RWQCB), signed a Record of Decision

Comments Date: 11131996

(ROD) for OU#3 in September 1995. However, the US Environmental Comments:

Comments:

11131996

Comments Date:

Comments:

Protection Agency(USEPA) and the Air Force Reserves (AFRs) decli

Comments Date: 11131996

Comments: ned to sign the ROD at the last minute; the USEPA invoking the pe

Comments Date: 11131996

Comments: troleum exclusion section of CERCLA and the AFRs stating that the

Comments Date: 11131996

Comments: preferred alternative in the ROD is too expensive. Therefore, a

Comments Date:

Comments: fter considerable efforts, all parties agreed to expand and upgra

Comments Date: 11131996

de the existing free product recovery system as an interim remedy Comments Date: 11131996

Comments:

for the JP-4 free product beneath OU#3. This action addresses o Comments Date: 11131996

nly JP-4 free product and does not address all contamination rema Comments:

Comments Date: 11131996

Comments: ining at the site. the DD went through the RAP requirement of pu Comments Date: 11131996

Comments: blic review and comment.

Comments Date: 05011996

Comments: discovered when March AFB personnel noticed a loss in line press

Comments Date: 05011996

Comments: ure during an integrity test of a section of the line between the

Comments Date: 05011996

fuel pump station and the flight line. Visual indications of a Comments:

Comments Date: 05011996

Comments: fuel leak were also observed in and around the concrete valult lo

Comments Date: 05011996

cated adjacent to the fuel pump station. The objective of the Imm Comments:

Comments Date: 05011996

Comments: ediate Response Action was to remove and replace the leaking sect

Comments Date: 05011996 Map ID MAP FINDINGS

Direction Distance Elevation

EPA ID Number Site Database(s)

MARCH AIR RESERVE BASE (Continued)

S104241831

EDR ID Number

Comments: ion of the sub-surface JP-8 fuel line. This was accomplished with

Comments Date: 05011996

in a very tight schedule (approx. seven days) to prevent the use Comments:

Comments Date: 05011996

Comments: of outside trucks for delivery of fuels to the aircrafts. The re

Comments Date: 05011996

Comments: moval action consisted of trenching to expose the sub-surface fue

Comments Date: 05011996

Comments: I lines and associated vault area including the demolishing and r

Comments Date: 05011996

Comments: emoval of overlaying asphalt and concrete, the removal of a 230 f

05011996 Comments Date:

Comments: oot of JP-8 fuel line and a 210 foot section of an inactive JP-8

Comments Date: 05011996

line was also removed, the placement of a new 8 inch steel JP-8 f Comments:

Comments Date: 05011996

uel line and a 12 inch steel road crossing sleeve and reconstruct Comments:

Comments Date: 05011996

Comments: ion of demolished concrete vault. Approximately, 380 cubic yards

Comments Date: 05011996

of contaminated soil was removed and stockpiled at Site 15 for r Comments:

Comments Date: 05011996

Comments: emediation. Upon getting the new pipe section on-line the general

Comments Date: 05011996

Comments: site area was landscaped and restored to the original condition

Comments Date: 05011996

Comments: to the extent possible. This included the backfilling maximum dr

Comments Date:

Comments: y density of the soil, and the replacement of the overlaying asph

Comments Date: 05011996 Comments: alt. Comments Date: 05081996

DES - SITE 31: This is part of OU #1. The practice of dis- charg Comments:

Comments Date:

ing solvents on the ground reportedly occurred from about the mid Comments:

Comments Date: 05081996

Comments: -1950s to the mid-1970s. In addition, floor drains from maintenan

Comments Date: 05081996

Comments: ce shops may have leaked solvents to the subsurface. The primary

Comments Date: 05081996

contaminants of concern at Site 31 are Trichloro- ethylene (PCE), Comments:

Comments Date: 05081996

Comments: and traces of other chlorinated solvents. The contaminants are Comments Date: 05081996

Comments:

contained within the soils and the groundwater and will require r Comments Date: 05081996

emediation to prevent further contamination of the OU#1 groundwat Comments:

Comments Date: 05081996

Comments: er. Extensive studies to identify source locations, determine si

05081996 Comments Date:

te characteristics and evaluate cost effective remedial alternati Comments:

Comments Date:

Comments: ves have been performed. A dual phase extraction technology coup

Comments Date: 05081996

Comments: led with granular activated carbon treatment of extracted groundw

Comments Date: 05081996

ater and soil vapor has been selected based on a pilot scale syst Comments:

Direction Distance Elevation

EDR ID Number EPA ID Number Site Database(s)

MARCH AIR RESERVE BASE (Continued)

S104241831

Comments Date: 05081996

em shown to be a cost- effective method for remediation of this S Comments:

Comments Date: 05081996

Comments: ite. The treatment system shall discharge treated water that wi

Comments Date: 05081996

Comments: Il have a daily average concentration of 0.5 ppb TCE or less, and

Comments Date: 05081996

never will exceed a concentration of 5 ppb TCE. Treated groundw Comments:

Comments Date: 05081996

Comments: ater will be reinjected into the aquifer combined with discharge

Comments Date: 05081996

of excess water to the Heacock Storm drain and/or the base sanita Comments:

Comments Date: 05081996

ry sewer system, as required. Installation of process equipment, Comments:

Comments Date:

Comments: surface piping and electrical facilities is planned for the end

Comments Date: 05081996

of April, and startup of the system July 1996. This remedial act Comments:

Comments Date:

Comments: ion complies with the statutory preference for remedies as specif

Comments Date: 05081996

Comments: ied in the Record of Decision (ROD) for OU#1. O&M SITE 31: The

Comments Date: 05081996

Site 31 dual phase extraction and treatment system is designed to Comments:

Comments Date: 05081996

sustain continuous operation without direct operator control. P Comments:

Comments Date: 05081996

Comments: eriodic surveillance and maintenance will be required to ensure r

Comments Date: 05081996

Comments: eliable operation and compliance with regulatory requirement. Pr

Comments Date: 05081996

Comments: ocess performing monitoring of the vapor and water treatment syst

Comments Date: 05081996

Comments: ems will be conducted. This includes on-site sampling and tests

Comments Date: 05081996

of the influent streams, intermittent treatment points and the ef Comments: Comments Date: 05081996

Comments: fluent streams to verify satisfactory operation, and timely chang Comments Date: 05081996

e-out of the GAC treat- ment units to maintain regulatory dischar Comments:

Comments Date: 05081996

Comments:

ge limits and cost effectiveness. Preventive equipment maintenan Comments Date: 05081996

Comments:

ce tasks, in accordance with the manufacturers recommendations, w 05081996 Comments Date:

Comments:

ill be performed along with routine maintenance and record keepin Comments Date: 05081996

Comments: g activities. It is expected that the carbon change-out frequenc Comments Date: 05081996

y will gradually decrease as the soil and groundwater contaminant Comments:

05081996 Comments Date:

Comments: levels decline with ongoing treatment. Initially the change-out

Comments Date: 05081996

s may occur once every 1-2 months and subsequently may decrease t Comments:

Comments Date:

Comments: o once or twice a year for the groundwater treatment system. Norm

Comments Date: 05081996 Map ID MAP FINDINGS Direction

Distance

EDR ID Number Elevation Site Database(s) **EPA ID Number**

MARCH AIR RESERVE BASE (Continued)

S104241831

Comments: ally, one field technician will be required to perform the routin

05081996 Comments Date:

e O&M tasks, including wells inspections and maintenance, pump ov Comments:

Comments Date: 05081996

Comments: erhauls, process instrument calibrations, equipment repairs and r

Comments Date: 05081996

Comments: eplacements. Status reports along with analytical results and di

Comments Date: 05081996

Comments: scharge records will be prepared and submitted as regired for sat

Comments Date: 05081996

isfactory operating control and regulatory compliance requirement Comments:

05081996 Comments Date:

Comments: s. Qualified supervisory personnel will oversee execution of the

05081996 Comments Date:

Comments: O&M tasks to minimize costs, and ensure timely and accurate oper

Comments Date: 05081996 ating reports. Comments: Comments Date: 06011999

Comments: RA - SITE 36: The remedial action for Site 36 was completed on

Comments Date: 06011999

March 15, 1999. It included the installation of a groundwater Comments:

Comments Date: 06011999

Comments: extraction and treatment system in combination with a system for

Comments Date:

Comments: soil vapor extraction (SVE). A remedial design of this system

06011999 Comments Date:

Comments: was approved by DTSC on April 7, 1998. The Site 36 system

Comments Date: 06011999

Comments: includes conveyance piping, process vessels, and electrical and

Comments Date: 06011999

Comments: mechanical appurtenances. The remedial activities conducted at

Comments Date: 06011999

Site 36 included: 1) Installing a submersible pump into each of Comments:

ID Name: Not reported ID Value: Not reported

ALESSANDRO ARMY AIR FIELD Alternate Name:

Alternate Name:

Alternate Name: March Air Reserve Base

Alternate Name: Not reported Special Programs Code: DSMOA

Special Programs Name: DEFENSE MEMORANDUM OF AGREEMENT

Count: 1 records. ORPHAN SUMMARY

City	EDR ID	Site Name	Site Address	Zip	Database(s)
MORENO VALLEY	S125638995	5 FUTURE TRUCK TERMINAL	17205 HEACOCK STREET	92551	CPS-SLIC

To maintain currency of the following federal and state databases, EDR contacts the appropriate governmental agency on a monthly or quarterly basis, as required.

Number of Days to Update: Provides confirmation that EDR is reporting records that have been updated within 90 days from the date the government agency made the information available to the public.

STANDARD ENVIRONMENTAL RECORDS

Federal NPL site list

NPL: National Priority List

National Priorities List (Superfund). The NPL is a subset of CERCLIS and identifies over 1,200 sites for priority cleanup under the Superfund Program. NPL sites may encompass relatively large areas. As such, EDR provides polygon coverage for over 1,000 NPL site boundaries produced by EPA's Environmental Photographic Interpretation Center (EPIC) and regional EPA offices.

Date of Government Version: 07/29/2021 Source: EPA
Date Data Arrived at EDR: 08/04/2021 Telephone: N/A

Number of Days to Update: 27 Next Scheduled EDR Contact: 01/10/2022
Data Release Frequency: Quarterly

NPL Site Boundaries

Sources

EPA's Environmental Photographic Interpretation Center (EPIC)

Telephone: 202-564-7333

EPA Region 1 EPA Region 6

Telephone 617-918-1143 Telephone: 214-655-6659

EPA Region 3 EPA Region 7

Telephone 215-814-5418 Telephone: 913-551-7247

EPA Region 4 EPA Region 8

Telephone 404-562-8033 Telephone: 303-312-6774

EPA Region 5 EPA Region 9

Telephone 312-886-6686 Telephone: 415-947-4246

EPA Region 10

Telephone 206-553-8665

Proposed NPL: Proposed National Priority List Sites

A site that has been proposed for listing on the National Priorities List through the issuance of a proposed rule in the Federal Register. EPA then accepts public comments on the site, responds to the comments, and places on the NPL those sites that continue to meet the requirements for listing.

Date of Government Version: 07/29/2021 Source: EPA
Date Data Arrived at EDR: 08/04/2021 Telephone: N/A

Next Scheduled EDR Contact: 01/10/2022
Data Release Frequency: Quarterly

NPL LIENS: Federal Superfund Liens

Federal Superfund Liens. Under the authority granted the USEPA by CERCLA of 1980, the USEPA has the authority to file liens against real property in order to recover remedial action expenditures or when the property owner received notification of potential liability. USEPA compiles a listing of filed notices of Superfund Liens.

Date of Government Version: 10/15/1991 Date Data Arrived at EDR: 02/02/1994 Date Made Active in Reports: 03/30/1994

Number of Days to Update: 56

Source: EPA

Telephone: 202-564-4267 Last EDR Contact: 08/15/2011

Next Scheduled EDR Contact: 11/28/2011 Data Release Frequency: No Update Planned

Federal Delisted NPL site list

Delisted NPL: National Priority List Deletions

The National Oil and Hazardous Substances Pollution Contingency Plan (NCP) establishes the criteria that the EPA uses to delete sites from the NPL. In accordance with 40 CFR 300.425.(e), sites may be deleted from the NPL where no further response is appropriate.

Date of Government Version: 07/29/2021 Date Data Arrived at EDR: 08/04/2021 Date Made Active in Reports: 08/31/2021

Number of Days to Update: 27

Source: EPA Telephone: N/A

Last EDR Contact: 10/01/2021

Next Scheduled EDR Contact: 01/10/2022 Data Release Frequency: Quarterly

Federal CERCLIS list

FEDERAL FACILITY: Federal Facility Site Information listing

A listing of National Priority List (NPL) and Base Realignment and Closure (BRAC) sites found in the Comprehensive Environmental Response, Compensation and Liability Information System (CERCLIS) Database where EPA Federal Facilities Restoration and Reuse Office is involved in cleanup activities.

Date of Government Version: 05/25/2021 Date Data Arrived at EDR: 06/24/2021 Date Made Active in Reports: 09/20/2021

Number of Days to Update: 88

Source: Environmental Protection Agency Telephone: 703-603-8704

Last EDR Contact: 10/01/2021

Next Scheduled EDR Contact: 01/10/2022 Data Release Frequency: Varies

SEMS: Superfund Enterprise Management System

SEMS (Superfund Enterprise Management System) tracks hazardous waste sites, potentially hazardous waste sites, and remedial activities performed in support of EPA's Superfund Program across the United States. The list was formerly know as CERCLIS, renamed to SEMS by the EPA in 2015. The list contains data on potentially hazardous waste sites that have been reported to the USEPA by states, municipalities, private companies and private persons, pursuant to Section 103 of the Comprehensive Environmental Response, Compensation, and Liability Act (CERCLA). This dataset also contains sites which are either proposed to or on the National Priorities List (NPL) and the sites which are in the screening and assessment phase for possible inclusion on the NPL.

Date of Government Version: 07/29/2021 Date Data Arrived at EDR: 08/04/2021 Date Made Active in Reports: 08/31/2021

Number of Days to Update: 27

Source: EPA

Telephone: 800-424-9346 Last EDR Contact: 10/01/2021

Next Scheduled EDR Contact: 10/25/2021 Data Release Frequency: Quarterly

Federal CERCLIS NFRAP site list

SEMS-ARCHIVE: Superfund Enterprise Management System Archive

SEMS-ARCHIVE (Superfund Enterprise Management System Archive) tracks sites that have no further interest under the Federal Superfund Program based on available information. The list was formerly known as the CERCLIS-NFRAP, renamed to SEMS ARCHIVE by the EPA in 2015. EPA may perform a minimal level of assessment work at a site while it is archived if site conditions change and/or new information becomes available. Archived sites have been removed and archived from the inventory of SEMS sites. Archived status indicates that, to the best of EPA's knowledge, assessment at a site has been completed and that EPA has determined no further steps will be taken to list the site on the National Priorities List (NPL), unless information indicates this decision was not appropriate or other considerations require a recommendation for listing at a later time. The decision does not necessarily mean that there is no hazard associated with a given site; it only means that based upon available information, the location is not judged to be potential NPL site.

Date of Government Version: 07/29/2021 Date Data Arrived at EDR: 08/04/2021 Date Made Active in Reports: 08/31/2021

Number of Days to Update: 27

Source: EPA

Telephone: 800-424-9346 Last EDR Contact: 10/01/2021

Next Scheduled EDR Contact: 10/25/2021 Data Release Frequency: Quarterly

Federal RCRA CORRACTS facilities list

CORRACTS: Corrective Action Report

CORRACTS identifies hazardous waste handlers with RCRA corrective action activity.

Date of Government Version: 03/22/2021 Date Data Arrived at EDR: 03/23/2021 Date Made Active in Reports: 05/19/2021

Number of Days to Update: 57

Source: EPA

Telephone: 800-424-9346 Last EDR Contact: 09/15/2021

Next Scheduled EDR Contact: 01/03/2022 Data Release Frequency: Quarterly

Federal RCRA non-CORRACTS TSD facilities list

RCRA-TSDF: RCRA - Treatment, Storage and Disposal

RCRAInfo is EPA's comprehensive information system, providing access to data supporting the Resource Conservation and Recovery Act (RCRA) of 1976 and the Hazardous and Solid Waste Amendments (HSWA) of 1984. The database includes selective information on sites which generate, transport, store, treat and/or dispose of hazardous waste as defined by the Resource Conservation and Recovery Act (RCRA). Transporters are individuals or entities that move hazardous waste from the generator offsite to a facility that can recycle, treat, store, or dispose of the waste. TSDFs treat, store, or dispose of the waste.

Date of Government Version: 03/22/2021 Date Data Arrived at EDR: 03/23/2021 Date Made Active in Reports: 05/19/2021

Number of Days to Update: 57

Source: Environmental Protection Agency

Telephone: (415) 495-8895 Last EDR Contact: 09/15/2021

Next Scheduled EDR Contact: 01/03/2022 Data Release Frequency: Quarterly

Federal RCRA generators list

RCRA-LQG: RCRA - Large Quantity Generators

RCRAInfo is EPA's comprehensive information system, providing access to data supporting the Resource Conservation and Recovery Act (RCRA) of 1976 and the Hazardous and Solid Waste Amendments (HSWA) of 1984. The database includes selective information on sites which generate, transport, store, treat and/or dispose of hazardous waste as defined by the Resource Conservation and Recovery Act (RCRA). Large quantity generators (LQGs) generate over 1,000 kilograms (kg) of hazardous waste, or over 1 kg of acutely hazardous waste per month.

Date of Government Version: 03/22/2021 Date Data Arrived at EDR: 03/23/2021 Date Made Active in Reports: 05/19/2021

Number of Days to Update: 57

Source: Environmental Protection Agency Telephone: (415) 495-8895

Last EDR Contact: 09/15/2021

Next Scheduled EDR Contact: 01/03/2022 Data Release Frequency: Quarterly

RCRA-SQG: RCRA - Small Quantity Generators

RCRAInfo is EPA's comprehensive information system, providing access to data supporting the Resource Conservation and Recovery Act (RCRA) of 1976 and the Hazardous and Solid Waste Amendments (HSWA) of 1984. The database includes selective information on sites which generate, transport, store, treat and/or dispose of hazardous waste as defined by the Resource Conservation and Recovery Act (RCRA). Small quantity generators (SQGs) generate between 100 kg and 1,000 kg of hazardous waste per month.

Date of Government Version: 03/22/2021 Date Data Arrived at EDR: 03/23/2021 Date Made Active in Reports: 05/19/2021

Number of Days to Update: 57

Source: Environmental Protection Agency

Telephone: (415) 495-8895 Last EDR Contact: 09/15/2021

Next Scheduled EDR Contact: 01/03/2022 Data Release Frequency: Quarterly

RCRA-VSQG: RCRA - Very Small Quantity Generators (Formerly Conditionally Exempt Small Quantity Generators)
RCRAInfo is EPA's comprehensive information system, providing access to data supporting the Resource Conservation
and Recovery Act (RCRA) of 1976 and the Hazardous and Solid Waste Amendments (HSWA) of 1984. The database
includes selective information on sites which generate, transport, store, treat and/or dispose of hazardous waste
as defined by the Resource Conservation and Recovery Act (RCRA). Very small quantity generators (VSQGs) generate
less than 100 kg of hazardous waste, or less than 1 kg of acutely hazardous waste per month.

Date of Government Version: 03/22/2021 Date Data Arrived at EDR: 03/23/2021 Date Made Active in Reports: 05/19/2021

Number of Days to Update: 57

Source: Environmental Protection Agency

Telephone: (415) 495-8895 Last EDR Contact: 09/15/2021

Next Scheduled EDR Contact: 01/03/2022 Data Release Frequency: Quarterly

Federal institutional controls / engineering controls registries

LUCIS: Land Use Control Information System

LUCIS contains records of land use control information pertaining to the former Navy Base Realignment and Closure properties.

Date of Government Version: 05/10/2021 Date Data Arrived at EDR: 05/13/2021 Date Made Active in Reports: 08/03/2021

Number of Days to Update: 82

Source: Department of the Navy Telephone: 843-820-7326 Last EDR Contact: 08/05/2021

Next Scheduled EDR Contact: 11/22/2021 Data Release Frequency: Varies

US ENG CONTROLS: Engineering Controls Sites List

A listing of sites with engineering controls in place. Engineering controls include various forms of caps, building foundations, liners, and treatment methods to create pathway elimination for regulated substances to enter environmental media or effect human health.

Date of Government Version: 05/17/2021 Date Data Arrived at EDR: 05/21/2021 Date Made Active in Reports: 08/11/2021

Number of Days to Update: 82

Source: Environmental Protection Agency

Telephone: 703-603-0695 Last EDR Contact: 08/23/2021

Next Scheduled EDR Contact: 12/06/2021 Data Release Frequency: Varies

US INST CONTROLS: Institutional Controls Sites List

A listing of sites with institutional controls in place. Institutional controls include administrative measures, such as groundwater use restrictions, construction restrictions, property use restrictions, and post remediation care requirements intended to prevent exposure to contaminants remaining on site. Deed restrictions are generally required as part of the institutional controls.

Date of Government Version: 05/17/2021 Date Data Arrived at EDR: 05/21/2021 Date Made Active in Reports: 08/11/2021

Number of Days to Update: 82

Source: Environmental Protection Agency

Telephone: 703-603-0695 Last EDR Contact: 08/23/2021

Next Scheduled EDR Contact: 12/06/2021

Data Release Frequency: Varies

Federal ERNS list

ERNS: Emergency Response Notification System

Emergency Response Notification System. ERNS records and stores information on reported releases of oil and hazardous substances.

Date of Government Version: 06/14/2021 Date Data Arrived at EDR: 06/17/2021 Date Made Active in Reports: 08/17/2021

Number of Days to Update: 61

Source: National Response Center, United States Coast Guard

Telephone: 202-267-2180 Last EDR Contact: 09/21/2021

Next Scheduled EDR Contact: 01/03/2022 Data Release Frequency: Quarterly

State- and tribal - equivalent NPL

RESPONSE: State Response Sites

Identifies confirmed release sites where DTSC is involved in remediation, either in a lead or oversight capacity. These confirmed release sites are generally high-priority and high potential risk.

Date of Government Version: 04/23/2021 Date Data Arrived at EDR: 04/23/2021 Date Made Active in Reports: 07/12/2021

Number of Days to Update: 80

Source: Department of Toxic Substances Control

Telephone: 916-323-3400 Last EDR Contact: 07/22/2021

Next Scheduled EDR Contact: 11/08/2021 Data Release Frequency: Quarterly

State- and tribal - equivalent CERCLIS

ENVIROSTOR: EnviroStor Database

The Department of Toxic Substances Control's (DTSC's) Site Mitigation and Brownfields Reuse Program's (SMBRP's) EnviroStor database identifes sites that have known contamination or sites for which there may be reasons to investigate further. The database includes the following site types: Federal Superfund sites (National Priorities List (NPL)); State Response, including Military Facilities and State Superfund; Voluntary Cleanup; and School sites. EnviroStor provides similar information to the information that was available in CalSites, and provides additional site information, including, but not limited to, identification of formerly-contaminated properties that have been released for reuse, properties where environmental deed restrictions have been recorded to prevent inappropriate land uses, and risk characterization information that is used to assess potential impacts to public health and the environment at contaminated sites.

Date of Government Version: 04/23/2021 Date Data Arrived at EDR: 04/23/2021 Date Made Active in Reports: 07/12/2021

Number of Days to Update: 80

Source: Department of Toxic Substances Control

Telephone: 916-323-3400 Last EDR Contact: 07/22/2021

Next Scheduled EDR Contact: 11/08/2021 Data Release Frequency: Quarterly

State and tribal landfill and/or solid waste disposal site lists

SWF/LF (SWIS): Solid Waste Information System

Active, Closed and Inactive Landfills. SWF/LF records typically contain an inventory of solid waste disposal facilities or landfills. These may be active or inactive facilities or open dumps that failed to meet RCRA Section 4004 criteria for solid waste landfills or disposal sites.

Date of Government Version: 05/10/2021 Date Data Arrived at EDR: 05/11/2021 Date Made Active in Reports: 07/27/2021

Number of Days to Update: 77

Source: Department of Resources Recycling and Recovery

Telephone: 916-341-6320 Last EDR Contact: 08/10/2021

Next Scheduled EDR Contact: 11/22/2021 Data Release Frequency: Quarterly

State and tribal leaking storage tank lists

LUST REG 9: Leaking Underground Storage Tank Report

Orange, Riverside, San Diego counties. For more current information, please refer to the State Water Resources Control Board's LUST database.

Date of Government Version: 03/01/2001 Date Data Arrived at EDR: 04/23/2001 Date Made Active in Reports: 05/21/2001

Number of Days to Update: 28

Source: California Regional Water Quality Control Board San Diego Region (9)

Telephone: 858-637-5595 Last EDR Contact: 09/26/2011

Next Scheduled EDR Contact: 01/09/2012 Data Release Frequency: No Update Planned

LUST: Leaking Underground Fuel Tank Report (GEOTRACKER)

Leaking Underground Storage Tank (LUST) Sites included in GeoTracker. GeoTracker is the Water Boards data management system for sites that impact, or have the potential to impact, water quality in California, with emphasis on groundwater.

Date of Government Version: 06/03/2021 Date Data Arrived at EDR: 06/03/2021 Date Made Active in Reports: 08/24/2021

Number of Days to Update: 82

Source: State Water Resources Control Board

Telephone: see region list Last EDR Contact: 09/07/2021

Next Scheduled EDR Contact: 12/20/2021 Data Release Frequency: Quarterly

LUST REG 8: Leaking Underground Storage Tanks

California Regional Water Quality Control Board Santa Ana Region (8). For more current information, please refer to the State Water Resources Control Board's LUST database.

Date of Government Version: 02/14/2005 Date Data Arrived at EDR: 02/15/2005 Date Made Active in Reports: 03/28/2005

Number of Days to Update: 41

Source: California Regional Water Quality Control Board Santa Ana Region (8)

Telephone: 909-782-4496 Last EDR Contact: 08/15/2011

Next Scheduled EDR Contact: 11/28/2011 Data Release Frequency: No Update Planned

LUST REG 7: Leaking Underground Storage Tank Case Listing

Leaking Underground Storage Tank locations. Imperial, Riverside, San Diego, Santa Barbara counties.

Date of Government Version: 02/26/2004 Date Data Arrived at EDR: 02/26/2004 Date Made Active in Reports: 03/24/2004

Number of Days to Update: 27

Source: California Regional Water Quality Control Board Colorado River Basin Region (7)

Telephone: 760-776-8943 Last EDR Contact: 08/01/2011

Next Scheduled EDR Contact: 11/14/2011 Data Release Frequency: No Update Planned

LUST REG 5: Leaking Underground Storage Tank Database

Leaking Underground Storage Tank locations. Alameda, Alpine, Amador, Butte, Colusa, Contra Costa, Calveras, El Dorado, Fresno, Glenn, Kern, Kings, Lake, Lassen, Madera, Mariposa, Merced, Modoc, Napa, Nevada, Placer, Plumas, Sacramento, San Joaquin, Shasta, Solano, Stanislaus, Sutter, Tehama, Tulare, Tuolumne, Yolo, Yuba counties.

Date of Government Version: 07/01/2008 Date Data Arrived at EDR: 07/22/2008 Date Made Active in Reports: 07/31/2008

Number of Days to Update: 9

Source: California Regional Water Quality Control Board Central Valley Region (5)

Telephone: 916-464-4834 Last EDR Contact: 07/01/2011

Next Scheduled EDR Contact: 10/17/2011 Data Release Frequency: No Update Planned

LUST REG 4: Underground Storage Tank Leak List

Los Angeles, Ventura counties. For more current information, please refer to the State Water Resources Control Board's LUST database.

Date of Government Version: 09/07/2004 Date Data Arrived at EDR: 09/07/2004 Date Made Active in Reports: 10/12/2004

Number of Days to Update: 35

Source: California Regional Water Quality Control Board Los Angeles Region (4)

Telephone: 213-576-6710 Last EDR Contact: 09/06/2011

Next Scheduled EDR Contact: 12/19/2011 Data Release Frequency: No Update Planned

LUST REG 3: Leaking Underground Storage Tank Database

Leaking Underground Storage Tank locations. Monterey, San Benito, San Luis Obispo, Santa Barbara, Santa Cruz counties.

Date of Government Version: 05/19/2003 Date Data Arrived at EDR: 05/19/2003 Date Made Active in Reports: 06/02/2003

Number of Days to Update: 14

Source: California Regional Water Quality Control Board Central Coast Region (3)

Telephone: 805-542-4786 Last EDR Contact: 07/18/2011

Next Scheduled EDR Contact: 10/31/2011 Data Release Frequency: No Update Planned

LUST REG 2: Fuel Leak List

Leaking Underground Storage Tank locations. Alameda, Contra Costa, Marin, Napa, San Francisco, San Mateo, Santa Clara, Solano, Sonoma counties.

Date of Government Version: 09/30/2004 Date Data Arrived at EDR: 10/20/2004 Date Made Active in Reports: 11/19/2004

Number of Days to Update: 30

Source: California Regional Water Quality Control Board San Francisco Bay Region (2)

Telephone: 510-622-2433 Last EDR Contact: 09/19/2011

Next Scheduled EDR Contact: 01/02/2012 Data Release Frequency: No Update Planned

LUST REG 1: Active Toxic Site Investigation

Del Norte, Humboldt, Lake, Mendocino, Modoc, Siskiyou, Sonoma, Trinity counties. For more current information, please refer to the State Water Resources Control Board's LUST database.

Date of Government Version: 02/01/2001 Date Data Arrived at EDR: 02/28/2001 Date Made Active in Reports: 03/29/2001

Number of Days to Update: 29

Source: California Regional Water Quality Control Board North Coast (1)

Telephone: 707-570-3769 Last EDR Contact: 08/01/2011

Next Scheduled EDR Contact: 11/14/2011 Data Release Frequency: No Update Planned

LUST REG 6V: Leaking Underground Storage Tank Case Listing

Leaking Underground Storage Tank locations. Inyo, Kern, Los Angeles, Mono, San Bernardino counties.

Date of Government Version: 06/07/2005 Date Data Arrived at EDR: 06/07/2005 Date Made Active in Reports: 06/29/2005

Number of Days to Update: 22

Source: California Regional Water Quality Control Board Victorville Branch Office (6)

Telephone: 760-241-7365 Last EDR Contact: 09/12/2011

Next Scheduled EDR Contact: 12/26/2011 Data Release Frequency: No Update Planned

LUST REG 6L: Leaking Underground Storage Tank Case Listing

For more current information, please refer to the State Water Resources Control Board's LUST database.

Date of Government Version: 09/09/2003 Date Data Arrived at EDR: 09/10/2003 Date Made Active in Reports: 10/07/2003

Number of Days to Update: 27

Source: California Regional Water Quality Control Board Lahontan Region (6)

Telephone: 530-542-5572 Last EDR Contact: 09/12/2011

Next Scheduled EDR Contact: 12/26/2011 Data Release Frequency: No Update Planned

INDIAN LUST R1: Leaking Underground Storage Tanks on Indian Land
A listing of leaking underground storage tank locations on Indian Land.

Date of Government Version: 04/28/2021 Date Data Arrived at EDR: 06/11/2021 Date Made Active in Reports: 09/07/2021

Number of Days to Update: 88

Source: EPA Region 1 Telephone: 617-918-1313 Last EDR Contact: 06/11/2021

Next Scheduled EDR Contact: 11/01/2021 Data Release Frequency: Varies

INDIAN LUST R4: Leaking Underground Storage Tanks on Indian Land LUSTs on Indian land in Florida, Mississippi and North Carolina.

Date of Government Version: 05/28/2021 Date Data Arrived at EDR: 06/22/2021 Date Made Active in Reports: 09/20/2021

Number of Days to Update: 90

Source: EPA Region 4 Telephone: 404-562-8677 Last EDR Contact: 06/17/2021

Next Scheduled EDR Contact: 11/01/2021 Data Release Frequency: Varies

INDIAN LUST R6: Leaking Underground Storage Tanks on Indian Land LUSTs on Indian land in New Mexico and Oklahoma.

Date of Government Version: 05/17/2021 Date Data Arrived at EDR: 06/11/2021 Date Made Active in Reports: 09/07/2021

Number of Days to Update: 88

Source: EPA Region 6 Telephone: 214-665-6597 Last EDR Contact: 06/11/2021

Next Scheduled EDR Contact: 11/01/2021 Data Release Frequency: Varies

INDIAN LUST R5: Leaking Underground Storage Tanks on Indian Land

Leaking underground storage tanks located on Indian Land in Michigan, Minnesota and Wisconsin.

Date of Government Version: 04/06/2021 Date Data Arrived at EDR: 06/11/2021 Date Made Active in Reports: 09/07/2021

Number of Days to Update: 88

Source: EPA, Region 5 Telephone: 312-886-7439 Last EDR Contact: 06/11/2021

Next Scheduled EDR Contact: 11/01/2021

Data Release Frequency: Varies

INDIAN LUST R10: Leaking Underground Storage Tanks on Indian Land LUSTs on Indian land in Alaska, Idaho, Oregon and Washington.

Date of Government Version: 04/27/2021 Date Data Arrived at EDR: 06/11/2021 Date Made Active in Reports: 09/07/2021

Number of Days to Update: 88

Source: EPA Region 10 Telephone: 206-553-2857 Last EDR Contact: 06/11/2021

Next Scheduled EDR Contact: 11/01/2021 Data Release Frequency: Varies

INDIAN LUST R9: Leaking Underground Storage Tanks on Indian Land LUSTs on Indian land in Arizona, California, New Mexico and Nevada

Date of Government Version: 05/27/2021 Date Data Arrived at EDR: 06/11/2021 Date Made Active in Reports: 09/07/2021

Number of Days to Update: 88

Source: Environmental Protection Agency

Telephone: 415-972-3372 Last EDR Contact: 06/11/2021

Next Scheduled EDR Contact: 11/01/2021 Data Release Frequency: Varies

INDIAN LUST R8: Leaking Underground Storage Tanks on Indian Land

LUSTs on Indian land in Colorado, Montana, North Dakota, South Dakota, Utah and Wyoming.

Date of Government Version: 05/27/2021 Date Data Arrived at EDR: 06/11/2021 Date Made Active in Reports: 09/07/2021

Number of Days to Update: 88

Source: EPA Region 8 Telephone: 303-312-6271 Last EDR Contact: 06/11/2021

Next Scheduled EDR Contact: 11/01/2021 Data Release Frequency: Varies

INDIAN LUST R7: Leaking Underground Storage Tanks on Indian Land

LUSTs on Indian land in Iowa, Kansas, and Nebraska

Date of Government Version: 06/01/2021 Date Data Arrived at EDR: 06/11/2021 Date Made Active in Reports: 09/07/2021

Number of Days to Update: 88

Source: EPA Region 7 Telephone: 913-551-7003 Last EDR Contact: 06/11/2021

Next Scheduled EDR Contact: 11/01/2021 Data Release Frequency: Varies

CPS-SLIC: Statewide SLIC Cases (GEOTRACKER)

Cleanup Program Sites (CPS; also known as Site Cleanups [SC] and formerly known as Spills, Leaks, Investigations, and Cleanups [SLIC] sites) included in GeoTracker. GeoTracker is the Water Boards data management system for sites that impact, or have the potential to impact, water quality in California, with emphasis on groundwater.

Date of Government Version: 06/03/2021 Date Data Arrived at EDR: 06/03/2021 Date Made Active in Reports: 08/24/2021

Number of Days to Update: 82

Source: State Water Resources Control Board Telephone: 866-480-1028

Last EDR Contact: 09/07/2021

Next Scheduled EDR Contact: 12/20/2021

Data Release Frequency: Varies

SLIC REG 1: Active Toxic Site Investigations

The SLIC (Spills, Leaks, Investigations and Cleanup) program is designed to protect and restore water quality

from spills, leaks, and similar discharges.

Date of Government Version: 04/03/2003 Date Data Arrived at EDR: 04/07/2003 Date Made Active in Reports: 04/25/2003

Number of Days to Update: 18

Source: California Regional Water Quality Control Board, North Coast Region (1)

Telephone: 707-576-2220 Last EDR Contact: 08/01/2011

Next Scheduled EDR Contact: 11/14/2011 Data Release Frequency: No Update Planned

SLIC REG 2: Spills, Leaks, Investigation & Cleanup Cost Recovery Listing

The SLIC (Spills, Leaks, Investigations and Cleanup) program is designed to protect and restore water quality

from spills, leaks, and similar discharges.

Date of Government Version: 09/30/2004 Date Data Arrived at EDR: 10/20/2004 Date Made Active in Reports: 11/19/2004

Number of Days to Update: 30

Source: Regional Water Quality Control Board San Francisco Bay Region (2)

Telephone: 510-286-0457 Last EDR Contact: 09/19/2011

Next Scheduled EDR Contact: 01/02/2012 Data Release Frequency: No Update Planned

SLIC REG 3: Spills, Leaks, Investigation & Cleanup Cost Recovery Listing

The SLIC (Spills, Leaks, Investigations and Cleanup) program is designed to protect and restore water quality

from spills, leaks, and similar discharges.

Date of Government Version: 05/18/2006 Date Data Arrived at EDR: 05/18/2006 Date Made Active in Reports: 06/15/2006

Number of Days to Update: 28

Source: California Regional Water Quality Control Board Central Coast Region (3)

Telephone: 805-549-3147 Last EDR Contact: 07/18/2011

Next Scheduled EDR Contact: 10/31/2011 Data Release Frequency: No Update Planned

SLIC REG 4: Spills, Leaks, Investigation & Cleanup Cost Recovery Listing

The SLIC (Spills, Leaks, Investigations and Cleanup) program is designed to protect and restore water quality

from spills, leaks, and similar discharges.

Date of Government Version: 11/17/2004 Date Data Arrived at EDR: 11/18/2004 Date Made Active in Reports: 01/04/2005

Number of Days to Update: 47

Source: Region Water Quality Control Board Los Angeles Region (4)

Telephone: 213-576-6600 Last EDR Contact: 07/01/2011

Next Scheduled EDR Contact: 10/17/2011
Data Release Frequency: No Update Planned

SLIC REG 5: Spills, Leaks, Investigation & Cleanup Cost Recovery Listing

The SLIC (Spills, Leaks, Investigations and Cleanup) program is designed to protect and restore water quality

from spills, leaks, and similar discharges.

Date of Government Version: 04/01/2005 Date Data Arrived at EDR: 04/05/2005 Date Made Active in Reports: 04/21/2005

Number of Days to Update: 16

Source: Regional Water Quality Control Board Central Valley Region (5)

Telephone: 916-464-3291 Last EDR Contact: 09/12/2011

Next Scheduled EDR Contact: 12/26/2011 Data Release Frequency: No Update Planned

SLIC REG 6V: Spills, Leaks, Investigation & Cleanup Cost Recovery Listing

The SLIC (Spills, Leaks, Investigations and Cleanup) program is designed to protect and restore water quality

from spills, leaks, and similar discharges.

Date of Government Version: 05/24/2005 Date Data Arrived at EDR: 05/25/2005 Date Made Active in Reports: 06/16/2005

Number of Days to Update: 22

Source: Regional Water Quality Control Board, Victorville Branch

Telephone: 619-241-6583 Last EDR Contact: 08/15/2011

Next Scheduled EDR Contact: 11/28/2011 Data Release Frequency: No Update Planned

SLIC REG 6L: SLIC Sites

The SLIC (Spills, Leaks, Investigations and Cleanup) program is designed to protect and restore water quality

from spills, leaks, and similar discharges.

Date of Government Version: 09/07/2004 Date Data Arrived at EDR: 09/07/2004 Date Made Active in Reports: 10/12/2004

Number of Days to Update: 35

Source: California Regional Water Quality Control Board, Lahontan Region

Telephone: 530-542-5574 Last EDR Contact: 08/15/2011

Next Scheduled EDR Contact: 11/28/2011 Data Release Frequency: No Update Planned

SLIC REG 7: SLIC List

The SLIC (Spills, Leaks, Investigations and Cleanup) program is designed to protect and restore water quality

from spills, leaks, and similar discharges.

Date of Government Version: 11/24/2004 Date Data Arrived at EDR: 11/29/2004 Date Made Active in Reports: 01/04/2005

Number of Days to Update: 36

Source: California Regional Quality Control Board, Colorado River Basin Region

Telephone: 760-346-7491 Last EDR Contact: 08/01/2011

Next Scheduled EDR Contact: 11/14/2011 Data Release Frequency: No Update Planned

SLIC REG 8: Spills, Leaks, Investigation & Cleanup Cost Recovery Listing

The SLIC (Spills, Leaks, Investigations and Cleanup) program is designed to protect and restore water quality

from spills, leaks, and similar discharges.

Date of Government Version: 04/03/2008 Date Data Arrived at EDR: 04/03/2008 Date Made Active in Reports: 04/14/2008

Number of Days to Update: 11

Source: California Region Water Quality Control Board Santa Ana Region (8)

Telephone: 951-782-3298 Last EDR Contact: 09/12/2011

Next Scheduled EDR Contact: 12/26/2011 Data Release Frequency: No Update Planned

SLIC REG 9: Spills, Leaks, Investigation & Cleanup Cost Recovery Listing

The SLIC (Spills, Leaks, Investigations and Cleanup) program is designed to protect and restore water quality

from spills, leaks, and similar discharges.

Date of Government Version: 09/10/2007 Date Data Arrived at EDR: 09/11/2007 Date Made Active in Reports: 09/28/2007

Number of Days to Update: 17

Source: California Regional Water Quality Control Board San Diego Region (9)

Telephone: 858-467-2980 Last EDR Contact: 08/08/2011

Next Scheduled EDR Contact: 11/21/2011 Data Release Frequency: No Update Planned

State and tribal registered storage tank lists

FEMA UST: Underground Storage Tank Listing

A listing of all FEMA owned underground storage tanks.

Date of Government Version: 01/29/2021 Date Data Arrived at EDR: 02/17/2021 Date Made Active in Reports: 03/22/2021

Number of Days to Update: 33

Source: FEMA

Telephone: 202-646-5797 Last EDR Contact: 09/30/2021

Next Scheduled EDR Contact: 01/17/2022 Data Release Frequency: Varies

UST: Active UST Facilities

Active UST facilities gathered from the local regulatory agencies

Date of Government Version: 06/03/2021 Date Data Arrived at EDR: 06/03/2021 Date Made Active in Reports: 08/24/2021

Number of Days to Update: 82

Source: SWRCB Telephone: 916-341-5851 Last EDR Contact: 09/07/2021

Next Scheduled EDR Contact: 12/20/2021 Data Release Frequency: Semi-Annually

UST CLOSURE: Proposed Closure of Underground Storage Tank (UST) Cases

UST cases that are being considered for closure by either the State Water Resources Control Board or the Executive Director have been posted for a 60-day public comment period. UST Case Closures being proposed for consideration by the State Water Resources Control Board. These are primarily UST cases that meet closure criteria under the decisional framework in State Water Board Resolution No. 92-49 and other Board orders. UST Case Closures proposed for consideration by the Executive Director pursuant to State Water Board Resolution No. 2012-0061. These are cases that meet the criteria of the Low-Threat UST Case Closure Policy. UST Case Closure Review Denials and Approved Orders.

Date of Government Version: 05/20/2021 Date Data Arrived at EDR: 06/04/2021 Date Made Active in Reports: 08/30/2021

Number of Days to Update: 87

Source: State Water Resources Control Board

Telephone: 916-327-7844 Last EDR Contact: 09/08/2021

Next Scheduled EDR Contact: 12/20/2021 Data Release Frequency: Varies

MILITARY UST SITES: Military UST Sites (GEOTRACKER)

Military ust sites

Date of Government Version: 06/03/2021 Date Data Arrived at EDR: 06/03/2021 Date Made Active in Reports: 08/24/2021

Number of Days to Update: 82

Source: State Water Resources Control Board

Telephone: 866-480-1028 Last EDR Contact: 09/07/2021

Next Scheduled EDR Contact: 12/20/2021 Data Release Frequency: Varies

AST: Aboveground Petroleum Storage Tank Facilities

A listing of aboveground storage tank petroleum storage tank locations.

Date of Government Version: 07/06/2016 Date Data Arrived at EDR: 07/12/2016 Date Made Active in Reports: 09/19/2016

Number of Days to Update: 69

Source: California Environmental Protection Agency

Telephone: 916-327-5092 Last EDR Contact: 09/09/2021

Next Scheduled EDR Contact: 12/27/2021

Data Release Frequency: Varies

INDIAN UST R1: Underground Storage Tanks on Indian Land

The Indian Underground Storage Tank (UST) database provides information about underground storage tanks on Indian land in EPA Region 1 (Connecticut, Maine, Massachusetts, New Hampshire, Rhode Island, Vermont and ten Tribal Nations).

Date of Government Version: 04/28/2021 Date Data Arrived at EDR: 06/11/2021 Date Made Active in Reports: 09/07/2021

Number of Days to Update: 88

Source: EPA, Region 1 Telephone: 617-918-1313 Last EDR Contact: 06/11/2021

Next Scheduled EDR Contact: 11/01/2021 Data Release Frequency: Varies

INDIAN UST R10: Underground Storage Tanks on Indian Land

The Indian Underground Storage Tank (UST) database provides information about underground storage tanks on Indian land in EPA Region 10 (Alaska, Idaho, Oregon, Washington, and Tribal Nations).

Date of Government Version: 04/27/2021 Date Data Arrived at EDR: 06/11/2021 Date Made Active in Reports: 09/07/2021

Number of Days to Update: 88

Source: EPA Region 10 Telephone: 206-553-2857 Last EDR Contact: 06/11/2021

Next Scheduled EDR Contact: 11/01/2021 Data Release Frequency: Varies

INDIAN UST R5: Underground Storage Tanks on Indian Land

The Indian Underground Storage Tank (UST) database provides information about underground storage tanks on Indian land in EPA Region 5 (Michigan, Minnesota and Wisconsin and Tribal Nations).

Date of Government Version: 04/06/2021 Date Data Arrived at EDR: 06/11/2021 Date Made Active in Reports: 09/07/2021

Number of Days to Update: 88

Source: EPA Region 5 Telephone: 312-886-6136 Last EDR Contact: 06/11/2021

Next Scheduled EDR Contact: 11/01/2021 Data Release Frequency: Varies

INDIAN UST R8: Underground Storage Tanks on Indian Land

The Indian Underground Storage Tank (UST) database provides information about underground storage tanks on Indian land in EPA Region 8 (Colorado, Montana, North Dakota, South Dakota, Utah, Wyoming and 27 Tribal Nations).

Date of Government Version: 05/27/2021 Date Data Arrived at EDR: 06/11/2021 Date Made Active in Reports: 09/07/2021

Number of Days to Update: 88

Source: EPA Region 8 Telephone: 303-312-6137 Last EDR Contact: 06/11/2021

Next Scheduled EDR Contact: 11/01/2021 Data Release Frequency: Varies

INDIAN UST R9: Underground Storage Tanks on Indian Land

The Indian Underground Storage Tank (UST) database provides information about underground storage tanks on Indian land in EPA Region 9 (Arizona, California, Hawaii, Nevada, the Pacific Islands, and Tribal Nations).

Date of Government Version: 05/27/2021 Date Data Arrived at EDR: 06/11/2021 Date Made Active in Reports: 09/07/2021

Number of Days to Update: 88

Source: EPA Region 9 Telephone: 415-972-3368 Last EDR Contact: 06/11/2021

Next Scheduled EDR Contact: 11/01/2021 Data Release Frequency: Varies

INDIAN UST R6: Underground Storage Tanks on Indian Land

The Indian Underground Storage Tank (UST) database provides information about underground storage tanks on Indian land in EPA Region 6 (Louisiana, Arkansas, Oklahoma, New Mexico, Texas and 65 Tribes).

Date of Government Version: 05/17/2021 Date Data Arrived at EDR: 06/11/2021 Date Made Active in Reports: 09/07/2021

Number of Days to Update: 88

Source: EPA Region 6 Telephone: 214-665-7591 Last EDR Contact: 06/11/2021

Next Scheduled EDR Contact: 11/01/2021 Data Release Frequency: Varies

INDIAN UST R7: Underground Storage Tanks on Indian Land

The Indian Underground Storage Tank (UST) database provides information about underground storage tanks on Indian land in EPA Region 7 (Iowa, Kansas, Missouri, Nebraska, and 9 Tribal Nations).

Date of Government Version: 06/01/2021 Date Data Arrived at EDR: 06/11/2021 Date Made Active in Reports: 09/07/2021

Number of Days to Update: 88

Source: EPA Region 7 Telephone: 913-551-7003 Last EDR Contact: 06/11/2021

Next Scheduled EDR Contact: 11/01/2021 Data Release Frequency: Varies

INDIAN UST R4: Underground Storage Tanks on Indian Land

The Indian Underground Storage Tank (UST) database provides information about underground storage tanks on Indian land in EPA Region 4 (Alabama, Florida, Georgia, Kentucky, Mississippi, North Carolina, South Carolina, Tennessee and Tribal Nations)

Date of Government Version: 05/28/2021 Date Data Arrived at EDR: 06/22/2021 Date Made Active in Reports: 09/20/2021

Number of Days to Update: 90

Source: EPA Region 4 Telephone: 404-562-9424 Last EDR Contact: 06/17/2021

Next Scheduled EDR Contact: 11/01/2021 Data Release Frequency: Varies

State and tribal voluntary cleanup sites

VCP: Voluntary Cleanup Program Properties

Contains low threat level properties with either confirmed or unconfirmed releases and the project proponents have request that DTSC oversee investigation and/or cleanup activities and have agreed to provide coverage for DTSC's costs.

Date of Government Version: 04/23/2021 Date Data Arrived at EDR: 04/23/2021 Date Made Active in Reports: 07/12/2021

Number of Days to Update: 80

Source: Department of Toxic Substances Control

Telephone: 916-323-3400 Last EDR Contact: 07/22/2021

Next Scheduled EDR Contact: 11/08/2021 Data Release Frequency: Quarterly

INDIAN VCP R1: Voluntary Cleanup Priority Listing

A listing of voluntary cleanup priority sites located on Indian Land located in Region 1.

Date of Government Version: 07/27/2015 Date Data Arrived at EDR: 09/29/2015 Date Made Active in Reports: 02/18/2016

Number of Days to Update: 142

Source: EPA, Region 1 Telephone: 617-918-1102 Last EDR Contact: 09/15/2021

Next Scheduled EDR Contact: 01/03/2022 Data Release Frequency: Varies

INDIAN VCP R7: Voluntary Cleanup Priority Lisitng

A listing of voluntary cleanup priority sites located on Indian Land located in Region 7.

Date of Government Version: 03/20/2008 Date Data Arrived at EDR: 04/22/2008 Date Made Active in Reports: 05/19/2008

Number of Days to Update: 27

Source: EPA, Region 7 Telephone: 913-551-7365 Last EDR Contact: 07/08/2021

Next Scheduled EDR Contact: 07/20/2009

Data Release Frequency: Varies

State and tribal Brownfields sites

BROWNFIELDS: Considered Brownfieds Sites Listing

A listing of sites the SWRCB considers to be Brownfields since these are sites have come to them through the MOA Process.

Date of Government Version: 06/17/2021 Date Data Arrived at EDR: 06/17/2021 Date Made Active in Reports: 09/13/2021

Number of Days to Update: 88

Source: State Water Resources Control Board

Telephone: 916-323-7905 Last EDR Contact: 09/21/2021

Next Scheduled EDR Contact: 01/03/2022 Data Release Frequency: Quarterly

ADDITIONAL ENVIRONMENTAL RECORDS

Local Brownfield lists

US BROWNFIELDS: A Listing of Brownfields Sites

Brownfields are real property, the expansion, redevelopment, or reuse of which may be complicated by the presence or potential presence of a hazardous substance, pollutant, or contaminant. Cleaning up and reinvesting in these properties takes development pressures off of undeveloped, open land, and both improves and protects the environment. Assessment, Cleanup and Redevelopment Exchange System (ACRES) stores information reported by EPA Brownfields grant recipients on brownfields properties assessed or cleaned up with grant funding as well as information on Targeted Brownfields Assessments performed by EPA Regions. A listing of ACRES Brownfield sites is obtained from Cleanups in My Community. Cleanups in My Community provides information on Brownfields properties for which information is reported back to EPA, as well as areas served by Brownfields grant programs.

Date of Government Version: 06/10/2021 Date Data Arrived at EDR: 06/10/2021 Date Made Active in Reports: 08/17/2021

Number of Days to Update: 68

Source: Environmental Protection Agency

Telephone: 202-566-2777 Last EDR Contact: 09/14/2021

Next Scheduled EDR Contact: 12/27/2021 Data Release Frequency: Semi-Annually

Local Lists of Landfill / Solid Waste Disposal Sites

WMUDS/SWAT: Waste Management Unit Database

Waste Management Unit Database System. WMUDS is used by the State Water Resources Control Board staff and the Regional Water Quality Control Boards for program tracking and inventory of waste management units. WMUDS is composed of the following databases: Facility Information, Scheduled Inspections Information, Waste Management Unit Information, SWAT Program Information, SWAT Report Summary Information, SWAT Report Summary Data, Chapter 15 (formerly Subchapter 15) Information, Chapter 15 Monitoring Parameters, TPCA Program Information, RCRA Program Information, Closure Information, and Interested Parties Information.

Date of Government Version: 04/01/2000 Date Data Arrived at EDR: 04/10/2000 Date Made Active in Reports: 05/10/2000

Number of Days to Update: 30

Source: State Water Resources Control Board

Telephone: 916-227-4448 Last EDR Contact: 07/20/2021

Next Scheduled EDR Contact: 11/08/2021 Data Release Frequency: No Update Planned

SWRCY: Recycler Database

A listing of recycling facilities in California.

Date of Government Version: 06/04/2021 Date Data Arrived at EDR: 06/04/2021 Date Made Active in Reports: 08/27/2021

Number of Days to Update: 84

Source: Department of Conservation

Telephone: 916-323-3836 Last EDR Contact: 09/08/2021

Next Scheduled EDR Contact: 12/20/2021 Data Release Frequency: Quarterly

HAULERS: Registered Waste Tire Haulers Listing A listing of registered waste tire haulers.

Date of Government Version: 11/23/2020 Date Data Arrived at EDR: 11/23/2020 Date Made Active in Reports: 02/08/2021

Number of Days to Update: 77

Source: Integrated Waste Management Board

Telephone: 916-341-6422 Last EDR Contact: 08/17/2021

Next Scheduled EDR Contact: 11/22/2021 Data Release Frequency: Varies

INDIAN ODI: Report on the Status of Open Dumps on Indian Lands

Location of open dumps on Indian land.

Date of Government Version: 12/31/1998 Date Data Arrived at EDR: 12/03/2007 Date Made Active in Reports: 01/24/2008

Number of Days to Update: 52

Source: Environmental Protection Agency

Telephone: 703-308-8245 Last EDR Contact: 07/20/2021

Next Scheduled EDR Contact: 11/08/2021 Data Release Frequency: Varies

ODI: Open Dump Inventory

An open dump is defined as a disposal facility that does not comply with one or more of the Part 257 or Part 258 Subtitle D Criteria.

Date of Government Version: 06/30/1985 Date Data Arrived at EDR: 08/09/2004 Date Made Active in Reports: 09/17/2004

Number of Days to Update: 39

Source: Environmental Protection Agency

Telephone: 800-424-9346 Last EDR Contact: 06/09/2004 Next Scheduled EDR Contact: N/A

Data Release Frequency: No Update Planned

DEBRIS REGION 9: Torres Martinez Reservation Illegal Dump Site Locations

A listing of illegal dump sites location on the Torres Martinez Indian Reservation located in eastern Riverside County and northern Imperial County, California.

Date of Government Version: 01/12/2009 Date Data Arrived at EDR: 05/07/2009 Date Made Active in Reports: 09/21/2009

Number of Days to Update: 137

Source: EPA, Region 9 Telephone: 415-947-4219 Last EDR Contact: 07/13/2021

Next Scheduled EDR Contact: 11/01/2021 Data Release Frequency: No Update Planned

IHS OPEN DUMPS: Open Dumps on Indian Land

A listing of all open dumps located on Indian Land in the United States.

Date of Government Version: 04/01/2014 Date Data Arrived at EDR: 08/06/2014 Date Made Active in Reports: 01/29/2015

Number of Days to Update: 176

Source: Department of Health & Human Serivces, Indian Health Service

Telephone: 301-443-1452 Last EDR Contact: 07/20/2021

Next Scheduled EDR Contact: 11/08/2021

Data Release Frequency: Varies

Local Lists of Hazardous waste / Contaminated Sites

US HIST CDL: National Clandestine Laboratory Register

A listing of clandestine drug lab locations that have been removed from the DEAs National Clandestine Laboratory Register.

Date of Government Version: 05/18/2021 Date Data Arrived at EDR: 05/18/2021 Date Made Active in Reports: 08/03/2021

Number of Days to Update: 77

Source: Drug Enforcement Administration

Telephone: 202-307-1000 Last EDR Contact: 08/17/2021

Next Scheduled EDR Contact: 12/06/2021 Data Release Frequency: No Update Planned

HIST CAL-SITES: Calsites Database

The Calsites database contains potential or confirmed hazardous substance release properties. In 1996, California EPA reevaluated and significantly reduced the number of sites in the Calsites database. No longer updated by the state agency. It has been replaced by ENVIROSTOR.

Date of Government Version: 08/08/2005 Date Data Arrived at EDR: 08/03/2006 Date Made Active in Reports: 08/24/2006

Number of Days to Update: 21

Source: Department of Toxic Substance Control

Telephone: 916-323-3400 Last EDR Contact: 02/23/2009

Next Scheduled EDR Contact: 05/25/2009 Data Release Frequency: No Update Planned

SCH: School Property Evaluation Program

This category contains proposed and existing school sites that are being evaluated by DTSC for possible hazardous materials contamination. In some cases, these properties may be listed in the CalSites category depending on the level of threat to public health and safety or the environment they pose.

Date of Government Version: 04/23/2021 Date Data Arrived at EDR: 04/23/2021 Date Made Active in Reports: 07/12/2021

Number of Days to Update: 80

Source: Department of Toxic Substances Control

Telephone: 916-323-3400 Last EDR Contact: 07/22/2021

Next Scheduled EDR Contact: 11/08/2021 Data Release Frequency: Quarterly

CDL: Clandestine Drug Labs

A listing of drug lab locations. Listing of a location in this database does not indicate that any illegal drug lab materials were or were not present there, and does not constitute a determination that the location either requires or does not require additional cleanup work.

Date of Government Version: 12/31/2019 Date Data Arrived at EDR: 01/20/2021 Date Made Active in Reports: 04/08/2021

Number of Days to Update: 78

Source: Department of Toxic Substances Control

Telephone: 916-255-6504 Last EDR Contact: 09/30/2021

Next Scheduled EDR Contact: 01/17/2022 Data Release Frequency: Varies

TOXIC PITS: Toxic Pits Cleanup Act Sites

Toxic PITS Cleanup Act Sites. TOXIC PITS identifies sites suspected of containing hazardous substances where cleanup has not yet been completed.

Date of Government Version: 07/01/1995 Date Data Arrived at EDR: 08/30/1995 Date Made Active in Reports: 09/26/1995

Number of Days to Update: 27

Source: State Water Resources Control Board

Telephone: 916-227-4364 Last EDR Contact: 01/26/2009

Next Scheduled EDR Contact: 04/27/2009 Data Release Frequency: No Update Planned

CERS HAZ WASTE: CERS HAZ WASTE

List of sites in the California Environmental Protection Agency (CalEPA) Regulated Site Portal which fall under the Hazardous Chemical Management, Hazardous Waste Onsite Treatment, Household Hazardous Waste Collection, Hazardous Waste Generator, and RCRA LQ HW Generator programs.

Date of Government Version: 04/19/2021 Date Data Arrived at EDR: 04/20/2021 Date Made Active in Reports: 07/07/2021

Number of Days to Update: 78

Source: CalEPA

Telephone: 916-323-2514 Last EDR Contact: 07/15/2021

Next Scheduled EDR Contact: 11/01/2021 Data Release Frequency: Quarterly

US CDL: Clandestine Drug Labs

A listing of clandestine drug lab locations. The U.S. Department of Justice ("the Department") provides this web site as a public service. It contains addresses of some locations where law enforcement agencies reported they found chemicals or other items that indicated the presence of either clandestine drug laboratories or dumpsites. In most cases, the source of the entries is not the Department, and the Department has not verified the entry and does not guarantee its accuracy. Members of the public must verify the accuracy of all entries by, for example, contacting local law enforcement and local health departments.

Date of Government Version: 05/18/2021 Date Data Arrived at EDR: 05/18/2021 Date Made Active in Reports: 08/03/2021

Number of Days to Update: 77

Source: Drug Enforcement Administration

Telephone: 202-307-1000 Last EDR Contact: 08/17/2021

Next Scheduled EDR Contact: 12/06/2021 Data Release Frequency: Quarterly

PFAS: PFAS Contamination Site Location Listing

A listing of PFAS contaminated sites included in the GeoTracker database.

Date of Government Version: 06/04/2021 Date Data Arrived at EDR: 06/04/2021 Date Made Active in Reports: 08/27/2021

Number of Days to Update: 84

Source: State Water Resources Control Board

Telephone: 866-480-1028 Last EDR Contact: 09/08/2021

Next Scheduled EDR Contact: 12/20/2021

Data Release Frequency: Varies

Local Lists of Registered Storage Tanks

SWEEPS UST: SWEEPS UST Listing

Statewide Environmental Evaluation and Planning System. This underground storage tank listing was updated and maintained by a company contacted by the SWRCB in the early 1990's. The listing is no longer updated or maintained. The local agency is the contact for more information on a site on the SWEEPS list.

Date of Government Version: 06/01/1994 Date Data Arrived at EDR: 07/07/2005 Date Made Active in Reports: 08/11/2005

Number of Days to Update: 35

Source: State Water Resources Control Board

Telephone: N/A

Last EDR Contact: 06/03/2005 Next Scheduled EDR Contact: N/A

Data Release Frequency: No Update Planned

HIST UST: Hazardous Substance Storage Container Database

The Hazardous Substance Storage Container Database is a historical listing of UST sites. Refer to local/county source for current data.

Date of Government Version: 10/15/1990 Date Data Arrived at EDR: 01/25/1991 Date Made Active in Reports: 02/12/1991

Number of Days to Update: 18

Source: State Water Resources Control Board

Telephone: 916-341-5851 Last EDR Contact: 07/26/2001 Next Scheduled EDR Contact: N/A

Data Release Frequency: No Update Planned

SAN FRANCISCO AST: Aboveground Storage Tank Site Listing

Aboveground storage tank sites

Date of Government Version: 05/06/2021 Date Data Arrived at EDR: 05/07/2021 Date Made Active in Reports: 07/23/2021

Number of Days to Update: 77

Source: San Francisco County Department of Public Health

Telephone: 415-252-3896 Last EDR Contact: 07/26/2021

Next Scheduled EDR Contact: 11/14/2021

Data Release Frequency: Varies

CA FID UST: Facility Inventory Database

The Facility Inventory Database (FID) contains a historical listing of active and inactive underground storage tank locations from the State Water Resource Control Board. Refer to local/county source for current data.

Date of Government Version: 10/31/1994 Date Data Arrived at EDR: 09/05/1995 Date Made Active in Reports: 09/29/1995

Number of Days to Update: 24

Source: California Environmental Protection Agency

Telephone: 916-341-5851 Last EDR Contact: 12/28/1998 Next Scheduled EDR Contact: N/A

Data Release Frequency: No Update Planned

CERS TANKS: California Environmental Reporting System (CERS) Tanks

List of sites in the California Environmental Protection Agency (CalEPA) Regulated Site Portal which fall under the Aboveground Petroleum Storage and Underground Storage Tank regulatory programs.

Date of Government Version: 04/19/2021 Date Data Arrived at EDR: 04/20/2021 Date Made Active in Reports: 07/07/2021

Number of Days to Update: 78

Source: California Environmental Protection Agency

Telephone: 916-323-2514 Last EDR Contact: 07/15/2021

Next Scheduled EDR Contact: 11/01/2021 Data Release Frequency: Quarterly

Local Land Records

LIENS: Environmental Liens Listing

A listing of property locations with environmental liens for California where DTSC is a lien holder.

Date of Government Version: 05/27/2021 Date Data Arrived at EDR: 05/28/2021 Date Made Active in Reports: 08/20/2021

Number of Days to Update: 84

Source: Department of Toxic Substances Control

Telephone: 916-323-3400 Last EDR Contact: 08/24/2021

Next Scheduled EDR Contact: 12/13/2021

Data Release Frequency: Varies

LIENS 2: CERCLA Lien Information

A Federal CERCLA ('Superfund') lien can exist by operation of law at any site or property at which EPA has spent Superfund monies. These monies are spent to investigate and address releases and threatened releases of contamination. CERCLIS provides information as to the identity of these sites and properties.

Date of Government Version: 07/29/2021 Date Data Arrived at EDR: 08/04/2021 Date Made Active in Reports: 08/31/2021

Number of Days to Update: 27

Source: Environmental Protection Agency

Telephone: 202-564-6023 Last EDR Contact: 10/01/2021

Next Scheduled EDR Contact: 01/10/2022 Data Release Frequency: Semi-Annually

DEED: Deed Restriction Listing

Site Mitigation and Brownfields Reuse Program Facility Sites with Deed Restrictions & Hazardous Waste Management Program Facility Sites with Deed / Land Use Restriction. The DTSC Site Mitigation and Brownfields Reuse Program (SMBRP) list includes sites cleaned up under the program's oversight and generally does not include current or former hazardous waste facilities that required a hazardous waste facility permit. The list represents deed restrictions that are active. Some sites have multiple deed restrictions. The DTSC Hazardous Waste Management Program (HWMP) has developed a list of current or former hazardous waste facilities that have a recorded land use restriction at the local county recorder's office. The land use restrictions on this list were required by the DTSC HWMP as a result of the presence of hazardous substances that remain on site after the facility (or part of the facility) has been closed or cleaned up. The types of land use restriction include deed notice, deed restriction, or a land use restriction that binds current and future owners.

Date of Government Version: 05/28/2021 Date Data Arrived at EDR: 05/28/2021 Date Made Active in Reports: 08/20/2021

Number of Days to Update: 84

Source: DTSC and SWRCB Telephone: 916-323-3400 Last EDR Contact: 08/31/2021

Next Scheduled EDR Contact: 12/13/2021 Data Release Frequency: Semi-Annually

Records of Emergency Release Reports

HMIRS: Hazardous Materials Information Reporting System

Hazardous Materials Incident Report System. HMIRS contains hazardous material spill incidents reported to DOT.

Date of Government Version: 09/12/2021 Date Data Arrived at EDR: 09/13/2021 Date Made Active in Reports: 09/28/2021

Number of Days to Update: 15

Source: U.S. Department of Transportation

Telephone: 202-366-4555 Last EDR Contact: 09/13/2021

Next Scheduled EDR Contact: 01/03/2022 Data Release Frequency: Quarterly

CHMIRS: California Hazardous Material Incident Report System

California Hazardous Material Incident Reporting System. CHMIRS contains information on reported hazardous material

incidents (accidental releases or spills).

Date of Government Version: 04/04/2021 Date Data Arrived at EDR: 04/20/2021 Date Made Active in Reports: 07/07/2021

Number of Days to Update: 78

Source: Office of Emergency Services

Telephone: 916-845-8400 Last EDR Contact: 07/15/2021

Next Scheduled EDR Contact: 11/01/2021 Data Release Frequency: Semi-Annually

LDS: Land Disposal Sites Listing (GEOTRACKER)

Land Disposal sites (Landfills) included in GeoTracker. GeoTracker is the Water Boards data management system for sites that impact, or have the potential to impact, water quality in California, with emphasis on groundwater.

Date of Government Version: 06/03/2021 Date Data Arrived at EDR: 06/03/2021 Date Made Active in Reports: 08/24/2021

Number of Days to Update: 82

Source: State Water Quality Control Board

Telephone: 866-480-1028 Last EDR Contact: 09/07/2021

Next Scheduled EDR Contact: 12/20/2021 Data Release Frequency: Quarterly

MCS: Military Cleanup Sites Listing (GEOTRACKER)

Military sites (consisting of: Military UST sites; Military Privatized sites; and Military Cleanup sites [formerly known as DoD non UST]) included in GeoTracker. GeoTracker is the Water Boards data management system for sites that impact, or have the potential to impact, water quality in California, with emphasis on groundwater.

Date of Government Version: 06/03/2021 Date Data Arrived at EDR: 06/03/2021 Date Made Active in Reports: 08/24/2021

Number of Days to Update: 82

Source: State Water Resources Control Board

Telephone: 866-480-1028 Last EDR Contact: 09/07/2021

Next Scheduled EDR Contact: 12/20/2021 Data Release Frequency: Quarterly

SPILLS 90: SPILLS90 data from FirstSearch

Spills 90 includes those spill and release records available exclusively from FirstSearch databases. Typically, they may include chemical, oil and/or hazardous substance spills recorded after 1990. Duplicate records that are already included in EDR incident and release records are not included in Spills 90.

Date of Government Version: 06/06/2012 Date Data Arrived at EDR: 01/03/2013 Date Made Active in Reports: 02/22/2013 Number of Days to Update: 50 Source: FirstSearch Telephone: N/A

Last EDR Contact: 01/03/2013 Next Scheduled EDR Contact: N/A

Data Release Frequency: No Update Planned

Other Ascertainable Records

RCRA NonGen / NLR: RCRA - Non Generators / No Longer Regulated

RCRAInfo is EPA's comprehensive information system, providing access to data supporting the Resource Conservation and Recovery Act (RCRA) of 1976 and the Hazardous and Solid Waste Amendments (HSWA) of 1984. The database includes selective information on sites which generate, transport, store, treat and/or dispose of hazardous waste as defined by the Resource Conservation and Recovery Act (RCRA). Non-Generators do not presently generate hazardous waste.

Date of Government Version: 03/22/2021 Date Data Arrived at EDR: 03/23/2021 Date Made Active in Reports: 05/19/2021

Number of Days to Update: 57

Source: Environmental Protection Agency

Telephone: (415) 495-8895 Last EDR Contact: 09/15/2021

Next Scheduled EDR Contact: 01/03/2022 Data Release Frequency: Quarterly

FUDS: Formerly Used Defense Sites

The listing includes locations of Formerly Used Defense Sites properties where the US Army Corps of Engineers is actively working or will take necessary cleanup actions.

Date of Government Version: 05/04/2021 Date Data Arrived at EDR: 05/18/2021 Date Made Active in Reports: 08/11/2021

Number of Days to Update: 85

Source: U.S. Army Corps of Engineers

Telephone: 202-528-4285 Last EDR Contact: 08/17/2021

Next Scheduled EDR Contact: 11/29/2021 Data Release Frequency: Varies

DOD: Department of Defense Sites

This data set consists of federally owned or administered lands, administered by the Department of Defense, that have any area equal to or greater than 640 acres of the United States, Puerto Rico, and the U.S. Virgin Islands.

Date of Government Version: 12/31/2005 Date Data Arrived at EDR: 11/10/2006 Date Made Active in Reports: 01/11/2007

Number of Days to Update: 62

Source: USGS

Telephone: 888-275-8747 Last EDR Contact: 07/13/2021

Next Scheduled EDR Contact: 10/25/2021 Data Release Frequency: Semi-Annually

FEDLAND: Federal and Indian Lands

Federally and Indian administrated lands of the United States. Lands included are administrated by: Army Corps of Engineers, Bureau of Reclamation, National Wild and Scenic River, National Wildlife Refuge, Public Domain Land, Wilderness, Wilderness Study Area, Wildlife Management Area, Bureau of Indian Affairs, Bureau of Land Management, Department of Justice, Forest Service, Fish and Wildlife Service, National Park Service.

Date of Government Version: 04/02/2018 Date Data Arrived at EDR: 04/11/2018 Date Made Active in Reports: 11/06/2019

Number of Days to Update: 574

Source: U.S. Geological Survey Telephone: 888-275-8747 Last EDR Contact: 07/09/2021

Next Scheduled EDR Contact: 10/18/2021

Data Release Frequency: N/A

SCRD DRYCLEANERS: State Coalition for Remediation of Drycleaners Listing

The State Coalition for Remediation of Drycleaners was established in 1998, with support from the U.S. EPA Office of Superfund Remediation and Technology Innovation. It is comprised of representatives of states with established drycleaner remediation programs. Currently the member states are Alabama, Connecticut, Florida, Illinois, Kansas, Minnesota, Missouri, North Carolina, Oregon, South Carolina, Tennessee, Texas, and Wisconsin.

Date of Government Version: 01/01/2017 Date Data Arrived at EDR: 02/03/2017 Date Made Active in Reports: 04/07/2017

Number of Days to Update: 63

Source: Environmental Protection Agency

Telephone: 615-532-8599 Last EDR Contact: 08/06/2021

Next Scheduled EDR Contact: 11/22/2021 Data Release Frequency: Varies

US FIN ASSUR: Financial Assurance Information

All owners and operators of facilities that treat, store, or dispose of hazardous waste are required to provide proof that they will have sufficient funds to pay for the clean up, closure, and post-closure care of their facilities.

Date of Government Version: 09/13/2021 Date Data Arrived at EDR: 09/15/2021 Date Made Active in Reports: 09/28/2021

Number of Days to Update: 13

Source: Environmental Protection Agency

Telephone: 202-566-1917 Last EDR Contact: 09/15/2021

Next Scheduled EDR Contact: 01/03/2022 Data Release Frequency: Quarterly

EPA WATCH LIST: EPA WATCH LIST

EPA maintains a "Watch List" to facilitate dialogue between EPA, state and local environmental agencies on enforcement matters relating to facilities with alleged violations identified as either significant or high priority. Being on the Watch List does not mean that the facility has actually violated the law only that an investigation by EPA or a state or local environmental agency has led those organizations to allege that an unproven violation has in fact occurred. Being on the Watch List does not represent a higher level of concern regarding the alleged violations that were detected, but instead indicates cases requiring additional dialogue between EPA, state and local agencies - primarily because of the length of time the alleged violation has gone unaddressed or unresolved.

Date of Government Version: 08/30/2013 Date Data Arrived at EDR: 03/21/2014 Date Made Active in Reports: 06/17/2014

Number of Days to Update: 88

Source: Environmental Protection Agency

Telephone: 617-520-3000 Last EDR Contact: 07/26/2021

Next Scheduled EDR Contact: 11/15/2021 Data Release Frequency: Quarterly

2020 COR ACTION: 2020 Corrective Action Program List

The EPA has set ambitious goals for the RCRA Corrective Action program by creating the 2020 Corrective Action Universe. This RCRA cleanup baseline includes facilities expected to need corrective action. The 2020 universe contains a wide variety of sites. Some properties are heavily contaminated while others were contaminated but have since been cleaned up. Still others have not been fully investigated yet, and may require little or no remediation. Inclusion in the 2020 Universe does not necessarily imply failure on the part of a facility to meet its RCRA obligations.

Date of Government Version: 09/30/2017 Date Data Arrived at EDR: 05/08/2018 Date Made Active in Reports: 07/20/2018

Number of Days to Update: 73

Source: Environmental Protection Agency

Telephone: 703-308-4044 Last EDR Contact: 08/06/2021

Next Scheduled EDR Contact: 11/15/2021

Data Release Frequency: Varies

TSCA: Toxic Substances Control Act

Toxic Substances Control Act. TSCA identifies manufacturers and importers of chemical substances included on the TSCA Chemical Substance Inventory list. It includes data on the production volume of these substances by plant site.

Date of Government Version: 12/31/2016 Date Data Arrived at EDR: 06/17/2020 Date Made Active in Reports: 09/10/2020

Number of Days to Update: 85

Source: EPA

Telephone: 202-260-5521 Last EDR Contact: 09/17/2021

Next Scheduled EDR Contact: 12/27/2021 Data Release Frequency: Every 4 Years

TRIS: Toxic Chemical Release Inventory System

Toxic Release Inventory System. TRIS identifies facilities which release toxic chemicals to the air, water and land in reportable quantities under SARA Title III Section 313.

Date of Government Version: 12/31/2018 Date Data Arrived at EDR: 08/14/2020 Date Made Active in Reports: 11/04/2020

Number of Days to Update: 82

Source: EPA

Telephone: 202-566-0250 Last EDR Contact: 08/17/2021

Next Scheduled EDR Contact: 11/29/2021 Data Release Frequency: Annually

SSTS: Section 7 Tracking Systems

Section 7 of the Federal Insecticide, Fungicide and Rodenticide Act, as amended (92 Stat. 829) requires all registered pesticide-producing establishments to submit a report to the Environmental Protection Agency by March 1st each year. Each establishment must report the types and amounts of pesticides, active ingredients and devices being produced, and those having been produced and sold or distributed in the past year.

Date of Government Version: 04/19/2021 Date Data Arrived at EDR: 04/20/2021 Date Made Active in Reports: 07/16/2021

Number of Days to Update: 87

Source: EPA

Telephone: 202-564-4203 Last EDR Contact: 07/19/2021

Next Scheduled EDR Contact: 11/01/2021 Data Release Frequency: Annually

ROD: Records Of Decision

Record of Decision. ROD documents mandate a permanent remedy at an NPL (Superfund) site containing technical and health information to aid in the cleanup.

Date of Government Version: 07/29/2021 Date Data Arrived at EDR: 08/04/2021 Date Made Active in Reports: 08/31/2021

Number of Days to Update: 27

Source: EPA

Telephone: 703-416-0223 Last EDR Contact: 10/01/2021

Next Scheduled EDR Contact: 12/13/2021 Data Release Frequency: Annually

RMP: Risk Management Plans

When Congress passed the Clean Air Act Amendments of 1990, it required EPA to publish regulations and guidance for chemical accident prevention at facilities using extremely hazardous substances. The Risk Management Program Rule (RMP Rule) was written to implement Section 112(r) of these amendments. The rule, which built upon existing industry codes and standards, requires companies of all sizes that use certain flammable and toxic substances to develop a Risk Management Program, which includes a(n): Hazard assessment that details the potential effects of an accidental release, an accident history of the last five years, and an evaluation of worst-case and alternative accidental releases; Prevention program that includes safety precautions and maintenance, monitoring, and employee training measures; and Emergency response program that spells out emergency health care, employee training measures and procedures for informing the public and response agencies (e.g the fire department) should an accident occur.

Date of Government Version: 05/07/2021 Date Data Arrived at EDR: 05/13/2021 Date Made Active in Reports: 08/03/2021

Number of Days to Update: 82

Source: Environmental Protection Agency

Telephone: 202-564-8600 Last EDR Contact: 07/14/2021

Next Scheduled EDR Contact: 11/01/2021

Data Release Frequency: Varies

RAATS: RCRA Administrative Action Tracking System

RCRA Administration Action Tracking System. RAATS contains records based on enforcement actions issued under RCRA pertaining to major violators and includes administrative and civil actions brought by the EPA. For administration actions after September 30, 1995, data entry in the RAATS database was discontinued. EPA will retain a copy of the database for historical records. It was necessary to terminate RAATS because a decrease in agency resources made it impossible to continue to update the information contained in the database.

Date of Government Version: 04/17/1995 Date Data Arrived at EDR: 07/03/1995 Date Made Active in Reports: 08/07/1995

Number of Days to Update: 35

Source: EPA

Telephone: 202-564-4104 Last EDR Contact: 06/02/2008

Next Scheduled EDR Contact: 09/01/2008 Data Release Frequency: No Update Planned

PRP: Potentially Responsible Parties

A listing of verified Potentially Responsible Parties

Date of Government Version: 12/30/2020 Date Data Arrived at EDR: 01/14/2021 Date Made Active in Reports: 03/05/2021

Number of Days to Update: 50

Source: EPA

Telephone: 202-564-6023 Last EDR Contact: 10/01/2021

Next Scheduled EDR Contact: 11/15/2021 Data Release Frequency: Quarterly

PADS: PCB Activity Database System

PCB Activity Database. PADS Identifies generators, transporters, commercial storers and/or brokers and disposers of PCB's who are required to notify the EPA of such activities.

Date of Government Version: 11/19/2020 Date Data Arrived at EDR: 01/08/2021 Date Made Active in Reports: 03/22/2021

Number of Days to Update: 73

Source: EPA

Telephone: 202-566-0500 Last EDR Contact: 07/09/2021

Next Scheduled EDR Contact: 10/18/2021 Data Release Frequency: Annually

ICIS: Integrated Compliance Information System

The Integrated Compliance Information System (ICIS) supports the information needs of the national enforcement and compliance program as well as the unique needs of the National Pollutant Discharge Elimination System (NPDES) program.

Date of Government Version: 11/18/2016 Date Data Arrived at EDR: 11/23/2016 Date Made Active in Reports: 02/10/2017

Number of Days to Update: 79

Source: Environmental Protection Agency

Telephone: 202-564-2501 Last EDR Contact: 09/30/2021

Next Scheduled EDR Contact: 01/17/2022 Data Release Frequency: Quarterly

FTTS: FIFRA/ TSCA Tracking System - FIFRA (Federal Insecticide, Fungicide, & Rodenticide Act)/TSCA (Toxic Substances Control Act)

FTTS tracks administrative cases and pesticide enforcement actions and compliance activities related to FIFRA, TSCA and EPCRA (Emergency Planning and Community Right-to-Know Act). To maintain currency, EDR contacts the Agency on a quarterly basis.

Date of Government Version: 04/09/2009 Date Data Arrived at EDR: 04/16/2009 Date Made Active in Reports: 05/11/2009

Number of Days to Update: 25

Source: EPA/Office of Prevention, Pesticides and Toxic Substances

Telephone: 202-566-1667 Last EDR Contact: 08/18/2017

Next Scheduled EDR Contact: 12/04/2017
Data Release Frequency: No Update Planned

FTTS INSP: FIFRA/ TSCA Tracking System - FIFRA (Federal Insecticide, Fungicide, & Rodenticide Act)/TSCA (Toxic Substances Control Act)
A listing of FIFRA/TSCA Tracking System (FTTS) inspections and enforcements.

Date of Government Version: 04/09/2009 Date Data Arrived at EDR: 04/16/2009 Date Made Active in Reports: 05/11/2009

Number of Days to Update: 25

Source: EPA Telephone: 202-566-1667

Last EDR Contact: 08/18/2017

Next Scheduled EDR Contact: 12/04/2017 Data Release Frequency: No Update Planned

MLTS: Material Licensing Tracking System

MLTS is maintained by the Nuclear Regulatory Commission and contains a list of approximately 8,100 sites which possess or use radioactive materials and which are subject to NRC licensing requirements. To maintain currency, EDR contacts the Agency on a quarterly basis.

Date of Government Version: 03/08/2021 Date Data Arrived at EDR: 03/11/2021 Date Made Active in Reports: 05/11/2021

Number of Days to Update: 61

Source: Nuclear Regulatory Commission

Telephone: 301-415-7169 Last EDR Contact: 07/14/2021

Next Scheduled EDR Contact: 11/01/2021 Data Release Frequency: Quarterly

COAL ASH DOE: Steam-Electric Plant Operation Data

A listing of power plants that store ash in surface ponds.

Date of Government Version: 12/31/2019 Date Data Arrived at EDR: 12/01/2020 Date Made Active in Reports: 02/09/2021

Number of Days to Update: 70

Source: Department of Energy Telephone: 202-586-8719 Last EDR Contact: 09/03/2021

Next Scheduled EDR Contact: 12/13/2021 Data Release Frequency: Varies

COAL ASH EPA: Coal Combustion Residues Surface Impoundments List

A listing of coal combustion residues surface impoundments with high hazard potential ratings.

Date of Government Version: 01/12/2017 Date Data Arrived at EDR: 03/05/2019 Date Made Active in Reports: 11/11/2019

Number of Days to Update: 251

Source: Environmental Protection Agency

Telephone: N/A

Last EDR Contact: 08/31/2021

Next Scheduled EDR Contact: 12/13/2021

Data Release Frequency: Varies

PCB TRANSFORMER: PCB Transformer Registration Database

The database of PCB transformer registrations that includes all PCB registration submittals.

Date of Government Version: 09/13/2019 Date Data Arrived at EDR: 11/06/2019 Date Made Active in Reports: 02/10/2020

Number of Days to Update: 96

Source: Environmental Protection Agency

Telephone: 202-566-0517 Last EDR Contact: 08/06/2021

Next Scheduled EDR Contact: 11/15/2021 Data Release Frequency: Varies

RADINFO: Radiation Information Database

The Radiation Information Database (RADINFO) contains information about facilities that are regulated by U.S.

Environmental Protection Agency (EPA) regulations for radiation and radioactivity.

Date of Government Version: 07/01/2019 Date Data Arrived at EDR: 07/01/2019 Date Made Active in Reports: 09/23/2019

Number of Days to Update: 84

Source: Environmental Protection Agency

Telephone: 202-343-9775 Last EDR Contact: 09/27/2021

Next Scheduled EDR Contact: 01/10/2022 Data Release Frequency: Quarterly

HIST FTTS: FIFRA/TSCA Tracking System Administrative Case Listing

A complete administrative case listing from the FIFRA/TSCA Tracking System (FTTS) for all ten EPA regions. The information was obtained from the National Compliance Database (NCDB). NCDB supports the implementation of FIFRA (Federal Insecticide, Fungicide, and Rodenticide Act) and TSCA (Toxic Substances Control Act). Some EPA regions are now closing out records. Because of that, and the fact that some EPA regions are not providing EPA Headquarters with updated records, it was decided to create a HIST FTTS database. It included records that may not be included in the newer FTTS database updates. This database is no longer updated.

Date of Government Version: 10/19/2006 Date Data Arrived at EDR: 03/01/2007 Date Made Active in Reports: 04/10/2007

Number of Days to Update: 40

Source: Environmental Protection Agency

Telephone: 202-564-2501 Last EDR Contact: 12/17/2007

Next Scheduled EDR Contact: 03/17/2008 Data Release Frequency: No Update Planned

HIST FTTS INSP: FIFRA/TSCA Tracking System Inspection & Enforcement Case Listing

A complete inspection and enforcement case listing from the FIFRA/TSCA Tracking System (FTTS) for all ten EPA regions. The information was obtained from the National Compliance Database (NCDB). NCDB supports the implementation of FIFRA (Federal Insecticide, Fungicide, and Rodenticide Act) and TSCA (Toxic Substances Control Act). Some EPA regions are now closing out records. Because of that, and the fact that some EPA regions are not providing EPA Headquarters with updated records, it was decided to create a HIST FTTS database. It included records that may not be included in the newer FTTS database updates. This database is no longer updated.

Date of Government Version: 10/19/2006 Date Data Arrived at EDR: 03/01/2007 Date Made Active in Reports: 04/10/2007

Number of Days to Update: 40

Source: Environmental Protection Agency

Telephone: 202-564-2501 Last EDR Contact: 12/17/2008

Next Scheduled EDR Contact: 03/17/2008 Data Release Frequency: No Update Planned

DOT OPS: Incident and Accident Data

Department of Transporation, Office of Pipeline Safety Incident and Accident data.

Date of Government Version: 01/02/2020 Date Data Arrived at EDR: 01/28/2020 Date Made Active in Reports: 04/17/2020

Number of Days to Update: 80

Source: Department of Transporation, Office of Pipeline Safety

Telephone: 202-366-4595 Last EDR Contact: 07/23/2021

Next Scheduled EDR Contact: 11/08/2021 Data Release Frequency: Quarterly

CONSENT: Superfund (CERCLA) Consent Decrees

Major legal settlements that establish responsibility and standards for cleanup at NPL (Superfund) sites. Released periodically by United States District Courts after settlement by parties to litigation matters.

Date of Government Version: 06/30/2021 Date Data Arrived at EDR: 07/14/2021 Date Made Active in Reports: 07/16/2021

Number of Days to Update: 2

Source: Department of Justice, Consent Decree Library

Telephone: Varies

Last EDR Contact: 09/30/2021

Next Scheduled EDR Contact: 01/17/2022 Data Release Frequency: Varies

BRS: Biennial Reporting System

The Biennial Reporting System is a national system administered by the EPA that collects data on the generation and management of hazardous waste. BRS captures detailed data from two groups: Large Quantity Generators (LQG) and Treatment, Storage, and Disposal Facilities.

Date of Government Version: 12/31/2017
Date Data Arrived at EDR: 06/22/2020
Date Made Active in Reports: 11/20/2020
Number of Davis to Lindsto: 151

Number of Days to Update: 151

Source: EPA/NTIS Telephone: 800-424-9346 Last EDR Contact: 09/15/2021

Next Scheduled EDR Contact: 01/03/2022 Data Release Frequency: Biennially

INDIAN RESERV: Indian Reservations

This map layer portrays Indian administered lands of the United States that have any area equal to or greater than 640 acres.

Date of Government Version: 12/31/2014
Date Data Arrived at EDR: 07/14/2015
Date Made Active in Reports: 01/10/2017

Number of Days to Update: 546

Source: USGS

Telephone: 202-208-3710 Last EDR Contact: 10/05/2021

Next Scheduled EDR Contact: 01/17/2022 Data Release Frequency: Semi-Annually

FUSRAP: Formerly Utilized Sites Remedial Action Program

DOE established the Formerly Utilized Sites Remedial Action Program (FUSRAP) in 1974 to remediate sites where radioactive contamination remained from Manhattan Project and early U.S. Atomic Energy Commission (AEC) operations.

Date of Government Version: 08/08/2017 Date Data Arrived at EDR: 09/11/2018 Date Made Active in Reports: 09/14/2018

Number of Days to Update: 3

Source: Department of Energy Telephone: 202-586-3559 Last EDR Contact: 07/23/2021

Next Scheduled EDR Contact: 11/15/2021 Data Release Frequency: Varies

UMTRA: Uranium Mill Tailings Sites

Uranium ore was mined by private companies for federal government use in national defense programs. When the mills shut down, large piles of the sand-like material (mill tailings) remain after uranium has been extracted from the ore. Levels of human exposure to radioactive materials from the piles are low; however, in some cases tailings were used as construction materials before the potential health hazards of the tailings were recognized.

Date of Government Version: 08/30/2019 Date Data Arrived at EDR: 11/15/2019 Date Made Active in Reports: 01/28/2020

Number of Days to Update: 74

Source: Department of Energy Telephone: 505-845-0011 Last EDR Contact: 08/12/2021

Next Scheduled EDR Contact: 11/29/2021 Data Release Frequency: Varies

LEAD SMELTER 1: Lead Smelter Sites

A listing of former lead smelter site locations.

Date of Government Version: 07/29/2021 Date Data Arrived at EDR: 08/04/2021 Date Made Active in Reports: 08/31/2021

Number of Days to Update: 27

Source: Environmental Protection Agency

Telephone: 703-603-8787 Last EDR Contact: 10/01/2021

Next Scheduled EDR Contact: 01/10/2022 Data Release Frequency: Varies

LEAD SMELTER 2: Lead Smelter Sites

A list of several hundred sites in the U.S. where secondary lead smelting was done from 1931and 1964. These sites may pose a threat to public health through ingestion or inhalation of contaminated soil or dust

Date of Government Version: 04/05/2001 Date Data Arrived at EDR: 10/27/2010 Date Made Active in Reports: 12/02/2010

Number of Days to Update: 36

Source: American Journal of Public Health

Telephone: 703-305-6451 Last EDR Contact: 12/02/2009 Next Scheduled EDR Contact: N/A

Data Release Frequency: No Update Planned

US AIRS (AFS): Aerometric Information Retrieval System Facility Subsystem (AFS)

The database is a sub-system of Aerometric Information Retrieval System (AIRS). AFS contains compliance data on air pollution point sources regulated by the U.S. EPA and/or state and local air regulatory agencies. This information comes from source reports by various stationary sources of air pollution, such as electric power plants, steel mills, factories, and universities, and provides information about the air pollutants they produce. Action, air program, air program pollutant, and general level plant data. It is used to track emissions and compliance data from industrial plants.

Date of Government Version: 10/12/2016 Date Data Arrived at EDR: 10/26/2016 Date Made Active in Reports: 02/03/2017

Number of Days to Update: 100

Source: EPA

Telephone: 202-564-2496 Last EDR Contact: 09/26/2017

Next Scheduled EDR Contact: 01/08/2018 Data Release Frequency: Annually

US AIRS MINOR: Air Facility System Data A listing of minor source facilities.

Date of Government Version: 10/12/2016 Date Data Arrived at EDR: 10/26/2016 Date Made Active in Reports: 02/03/2017

Number of Days to Update: 100

Source: EPA

Telephone: 202-564-2496 Last EDR Contact: 09/26/2017

Next Scheduled EDR Contact: 01/08/2018 Data Release Frequency: Annually

US MINES: Mines Master Index File

Contains all mine identification numbers issued for mines active or opened since 1971. The data also includes violation information.

Date of Government Version: 05/03/2021 Date Data Arrived at EDR: 05/25/2021 Date Made Active in Reports: 08/11/2021

Number of Days to Update: 78

Source: Department of Labor, Mine Safety and Health Administration

Telephone: 303-231-5959 Last EDR Contact: 08/24/2021

Next Scheduled EDR Contact: 12/06/2021 Data Release Frequency: Semi-Annually

MINES VIOLATIONS: MSHA Violation Assessment Data

Mines violation and assessment information. Department of Labor, Mine Safety & Health Administration.

Date of Government Version: 06/30/2021 Date Data Arrived at EDR: 07/01/2021 Date Made Active in Reports: 09/28/2021

Number of Days to Update: 89

Source: DOL, Mine Safety & Health Admi

Telephone: 202-693-9424 Last EDR Contact: 09/09/2021

Next Scheduled EDR Contact: 12/13/2021 Data Release Frequency: Quarterly

US MINES 2: Ferrous and Nonferrous Metal Mines Database Listing

This map layer includes ferrous (ferrous metal mines are facilities that extract ferrous metals, such as iron ore or molybdenum) and nonferrous (Nonferrous metal mines are facilities that extract nonferrous metals, such as gold, silver, copper, zinc, and lead) metal mines in the United States.

Date of Government Version: 05/06/2020 Date Data Arrived at EDR: 05/27/2020 Date Made Active in Reports: 08/13/2020

Number of Days to Update: 78

Source: USGS

Telephone: 703-648-7709 Last EDR Contact: 08/26/2021

Next Scheduled EDR Contact: 12/06/2021

Data Release Frequency: Varies

US MINES 3: Active Mines & Mineral Plants Database Listing

Active Mines and Mineral Processing Plant operations for commodities monitored by the Minerals Information Team of the USGS.

Date of Government Version: 04/14/2011 Date Data Arrived at EDR: 06/08/2011 Date Made Active in Reports: 09/13/2011

Number of Days to Update: 97

Source: USGS

Telephone: 703-648-7709 Last EDR Contact: 08/26/2021

Next Scheduled EDR Contact: 12/06/2021 Data Release Frequency: Varies

ABANDONED MINES: Abandoned Mines

An inventory of land and water impacted by past mining (primarily coal mining) is maintained by OSMRE to provide information needed to implement the Surface Mining Control and Reclamation Act of 1977 (SMCRA). The inventory contains information on the location, type, and extent of AML impacts, as well as, information on the cost associated with the reclamation of those problems. The inventory is based upon field surveys by State, Tribal, and OSMRE program officials. It is dynamic to the extent that it is modified as new problems are identified and existing problems are reclaimed.

Date of Government Version: 06/15/2021 Date Data Arrived at EDR: 06/16/2021 Date Made Active in Reports: 08/17/2021

Number of Days to Update: 62

Source: Department of Interior Telephone: 202-208-2609 Last EDR Contact: 09/14/2021

Next Scheduled EDR Contact: 12/20/2021 Data Release Frequency: Quarterly

FINDS: Facility Index System/Facility Registry System

Facility Index System. FINDS contains both facility information and 'pointers' to other sources that contain more detail. EDR includes the following FINDS databases in this report: PCS (Permit Compliance System), AIRS (Aerometric Information Retrieval System), DOCKET (Enforcement Docket used to manage and track information on civil judicial enforcement cases for all environmental statutes), FURS (Federal Underground Injection Control), C-DOCKET (Criminal Docket System used to track criminal enforcement actions for all environmental statutes), FFIS (Federal Facilities Information System), STATE (State Environmental Laws and Statutes), and PADS (PCB Activity Data System).

Date of Government Version: 05/05/2021 Date Data Arrived at EDR: 05/18/2021 Date Made Active in Reports: 08/17/2021

Number of Days to Update: 91

Source: EPA

Telephone: (415) 947-8000 Last EDR Contact: 08/31/2021

Next Scheduled EDR Contact: 12/13/2021 Data Release Frequency: Quarterly

DOCKET HWC: Hazardous Waste Compliance Docket Listing

A complete list of the Federal Agency Hazardous Waste Compliance Docket Facilities.

Date of Government Version: 05/06/2021 Date Data Arrived at EDR: 05/21/2021 Date Made Active in Reports: 08/11/2021

Number of Days to Update: 82

Source: Environmental Protection Agency

Telephone: 202-564-0527 Last EDR Contact: 08/26/2021

Next Scheduled EDR Contact: 12/06/2021 Data Release Frequency: Varies

ECHO: Enforcement & Compliance History Information

ECHO provides integrated compliance and enforcement information for about 800,000 regulated facilities nationwide.

Date of Government Version: 06/26/2021 Date Data Arrived at EDR: 07/01/2021 Date Made Active in Reports: 09/28/2021

Number of Days to Update: 89

Source: Environmental Protection Agency

Telephone: 202-564-2280 Last EDR Contact: 10/05/2021

Next Scheduled EDR Contact: 01/17/2022 Data Release Frequency: Quarterly

UXO: Unexploded Ordnance Sites

A listing of unexploded ordnance site locations

Date of Government Version: 12/31/2018 Date Data Arrived at EDR: 07/02/2020 Date Made Active in Reports: 09/17/2020

Number of Days to Update: 77

Source: Department of Defense Telephone: 703-704-1564 Last EDR Contact: 07/07/2021

Next Scheduled EDR Contact: 10/25/2021 Data Release Frequency: Varies

FUELS PROGRAM: EPA Fuels Program Registered Listing

This listing includes facilities that are registered under the Part 80 (Code of Federal Regulations) EPA Fuels Programs. All companies now are required to submit new and updated registrations.

Date of Government Version: 05/14/2021 Date Data Arrived at EDR: 05/14/2021 Date Made Active in Reports: 08/03/2021

Number of Days to Update: 81

Source: EPA

Telephone: 800-385-6164 Last EDR Contact: 08/13/2021

Next Scheduled EDR Contact: 11/29/2021 Data Release Frequency: Quarterly

CA BOND EXP. PLAN: Bond Expenditure Plan

Department of Health Services developed a site-specific expenditure plan as the basis for an appropriation of Hazardous Substance Cleanup Bond Act funds. It is not updated.

Date of Government Version: 01/01/1989 Date Data Arrived at EDR: 07/27/1994 Date Made Active in Reports: 08/02/1994

Number of Days to Update: 6

Source: Department of Health Services

Telephone: 916-255-2118 Last EDR Contact: 05/31/1994 Next Scheduled EDR Contact: N/A

Data Release Frequency: No Update Planned

CORTESE: "Cortese" Hazardous Waste & Substances Sites List

The sites for the list are designated by the State Water Resource Control Board (LUST), the Integrated Waste Board (SWF/LS), and the Department of Toxic Substances Control (Cal-Sites).

Date of Government Version: 06/17/2021 Date Data Arrived at EDR: 06/17/2021 Date Made Active in Reports: 09/14/2021

Number of Days to Update: 89

Source: CAL EPA/Office of Emergency Information

Telephone: 916-323-3400 Last EDR Contact: 09/21/2021

Next Scheduled EDR Contact: 01/03/2022 Data Release Frequency: Quarterly

CUPA LIVERMORE-PLEASANTON: CUPA Facility Listing

list of facilities associated with the various CUPA programs in Livermore-Pleasanton

Date of Government Version: 05/01/2019 Date Data Arrived at EDR: 05/14/2019 Date Made Active in Reports: 07/17/2019

Number of Days to Update: 64

Source: Livermore-Pleasanton Fire Department

Telephone: 925-454-2361 Last EDR Contact: 08/13/2021

Next Scheduled EDR Contact: 11/22/2021 Data Release Frequency: Varies

DRYCLEAN AVAQMD: Antelope Valley Air Quality Management District Drycleaner Listing A listing of dry cleaners in the Antelope Valley Air Quality Management District.

Date of Government Version: 05/25/2021 Date Data Arrived at EDR: 05/26/2021 Date Made Active in Reports: 08/18/2021

Number of Days to Update: 84

Source: Antelope Valley Air Quality Management District

Telephone: 661-723-8070 Last EDR Contact: 08/24/2021

Next Scheduled EDR Contact: 12/13/2021 Data Release Frequency: Varies

DRYCLEAN SOUTH COAST: South Coast Air Quality Management District Drycleaner Listing

A listing of dry cleaners in the South Coast Air Quality Management District

Date of Government Version: 05/18/2021 Date Data Arrived at EDR: 05/19/2021 Date Made Active in Reports: 08/05/2021

Number of Days to Update: 78

Source: South Coast Air Quality Management District

Telephone: 909-396-3211 Last EDR Contact: 08/17/2021

Next Scheduled EDR Contact: 12/06/2021 Data Release Frequency: Varies

DRYCLEANERS: Cleaner Facilities

A list of drycleaner related facilities that have EPA ID numbers. These are facilities with certain SIC codes: power laundries, family and commercial; garment pressing and cleaner's agents; linen supply; coin-operated laundries and cleaning; drycleaning plants, except rugs; carpet and upholster cleaning; industrial launderers; laundry and garment services.

Date of Government Version: 05/25/2021 Date Data Arrived at EDR: 05/28/2021 Date Made Active in Reports: 08/20/2021

Number of Days to Update: 84

Source: Department of Toxic Substance Control

Telephone: 916-327-4498 Last EDR Contact: 08/24/2021

Next Scheduled EDR Contact: 12/13/2021 Data Release Frequency: Annually

EMI: Emissions Inventory Data

Toxics and criteria pollutant emissions data collected by the ARB and local air pollution agencies.

Date of Government Version: 12/31/2019 Date Data Arrived at EDR: 06/10/2021 Date Made Active in Reports: 08/27/2021

Number of Days to Update: 78

Source: California Air Resources Board

Telephone: 916-322-2990 Last EDR Contact: 09/17/2021

Next Scheduled EDR Contact: 12/27/2021 Data Release Frequency: Varies

ENF: Enforcement Action Listing

A listing of Water Board Enforcement Actions. Formal is everything except Oral/Verbal Communication, Notice of Violation, Expedited Payment Letter, and Staff Enforcement Letter.

Date of Government Version: 04/16/2021 Date Data Arrived at EDR: 04/20/2021 Date Made Active in Reports: 07/07/2021

Number of Days to Update: 78

Source: State Water Resoruces Control Board

Telephone: 916-445-9379 Last EDR Contact: 07/15/2021

Next Scheduled EDR Contact: 11/01/2021 Data Release Frequency: Varies

Financial Assurance 1: Financial Assurance Information Listing

Financial Assurance information

Date of Government Version: 04/14/2021 Date Data Arrived at EDR: 04/15/2021 Date Made Active in Reports: 07/06/2021

Number of Days to Update: 82

Source: Department of Toxic Substances Control

Telephone: 916-255-3628 Last EDR Contact: 07/13/2021

Next Scheduled EDR Contact: 11/01/2021 Data Release Frequency: Varies

Financial Assurance 2: Financial Assurance Information Listing

A listing of financial assurance information for solid waste facilities. Financial assurance is intended to ensure that resources are available to pay for the cost of closure, post-closure care, and corrective measures if the owner or operator of a regulated facility is unable or unwilling to pay.

Date of Government Version: 05/13/2021 Date Data Arrived at EDR: 05/13/2021 Date Made Active in Reports: 07/26/2021

Number of Days to Update: 74

Source: California Integrated Waste Management Board

Telephone: 916-341-6066 Last EDR Contact: 08/04/2021

Next Scheduled EDR Contact: 11/22/2021 Data Release Frequency: Varies

HAZNET: Facility and Manifest Data

Facility and Manifest Data. The data is extracted from the copies of hazardous waste manifests received each year by the DTSC. The annual volume of manifests is typically 700,000 - 1,000,000 annually, representing approximately 350,000 - 500,000 shipments. Data are from the manifests submitted without correction, and therefore many contain some invalid values for data elements such as generator ID, TSD ID, waste category, and disposal method. This database begins with calendar year 1993.

Date of Government Version: 12/31/2019 Date Data Arrived at EDR: 04/15/2020 Date Made Active in Reports: 07/02/2020

Number of Days to Update: 78

Source: California Environmental Protection Agency

Telephone: 916-255-1136 Last EDR Contact: 07/09/2021

Next Scheduled EDR Contact: 10/18/2021 Data Release Frequency: Annually

ICE: ICE

Contains data pertaining to the Permitted Facilities with Inspections / Enforcements sites tracked in Envirostor.

Date of Government Version: 05/14/2021 Date Data Arrived at EDR: 05/14/2021 Date Made Active in Reports: 07/27/2021

Number of Days to Update: 74

Source: Department of Toxic Subsances Control

Telephone: 877-786-9427 Last EDR Contact: 08/13/2021

Next Scheduled EDR Contact: 11/29/2021 Data Release Frequency: Quarterly

HIST CORTESE: Hazardous Waste & Substance Site List

The sites for the list are designated by the State Water Resource Control Board [LUST], the Integrated Waste Board [SWF/LS], and the Department of Toxic Substances Control [CALSITES]. This listing is no longer updated by the state agency.

Date of Government Version: 04/01/2001 Date Data Arrived at EDR: 01/22/2009 Date Made Active in Reports: 04/08/2009

Number of Days to Update: 76

Source: Department of Toxic Substances Control

Telephone: 916-323-3400 Last EDR Contact: 01/22/2009 Next Scheduled EDR Contact: N/A

Data Release Frequency: No Update Planned

HWP: EnviroStor Permitted Facilities Listing

Detailed information on permitted hazardous waste facilities and corrective action ("cleanups") tracked in EnviroStor.

Date of Government Version: 05/14/2021 Date Data Arrived at EDR: 05/14/2021 Date Made Active in Reports: 07/27/2021

Number of Days to Update: 74

Source: Department of Toxic Substances Control

Telephone: 916-323-3400 Last EDR Contact: 08/13/2021

Next Scheduled EDR Contact: 11/29/2021 Data Release Frequency: Quarterly

HWT: Registered Hazardous Waste Transporter Database

A listing of hazardous waste transporters. In California, unless specifically exempted, it is unlawful for any person to transport hazardous wastes unless the person holds a valid registration issued by DTSC. A hazardous waste transporter registration is valid for one year and is assigned a unique registration number.

Date of Government Version: 07/01/2021 Date Data Arrived at EDR: 07/01/2021 Date Made Active in Reports: 09/24/2021

Number of Days to Update: 85

Source: Department of Toxic Substances Control

Telephone: 916-440-7145 Last EDR Contact: 10/05/2021

Next Scheduled EDR Contact: 01/17/2022 Data Release Frequency: Quarterly

MINES: Mines Site Location Listing

A listing of mine site locations from the Office of Mine Reclamation.

Date of Government Version: 06/03/2021 Date Data Arrived at EDR: 06/03/2021 Date Made Active in Reports: 08/24/2021

Number of Days to Update: 82

Source: Department of Conservation

Telephone: 916-322-1080 Last EDR Contact: 09/07/2021

Next Scheduled EDR Contact: 12/20/2021 Data Release Frequency: Quarterly

MWMP: Medical Waste Management Program Listing

The Medical Waste Management Program (MWMP) ensures the proper handling and disposal of medical waste by permitting and inspecting medical waste Offsite Treatment Facilities (PDF) and Transfer Stations (PDF) throughout the state. MWMP also oversees all Medical Waste Transporters.

Date of Government Version: 05/06/2021 Date Data Arrived at EDR: 05/28/2021 Date Made Active in Reports: 08/20/2021

Number of Days to Update: 84

Source: Department of Public Health Telephone: 916-558-1784 Last EDR Contact: 08/31/2021

Next Scheduled EDR Contact: 12/13/2021

Data Release Frequency: Varies

NPDES: NPDES Permits Listing

A listing of NPDES permits, including stormwater.

Date of Government Version: 05/10/2021 Date Data Arrived at EDR: 05/11/2021 Date Made Active in Reports: 07/27/2021

Number of Days to Update: 77

Source: State Water Resources Control Board

Telephone: 916-445-9379 Last EDR Contact: 08/13/2021

Next Scheduled EDR Contact: 11/22/2021 Data Release Frequency: Quarterly

PEST LIC: Pesticide Regulation Licenses Listing

A listing of licenses and certificates issued by the Department of Pesticide Regulation. The DPR issues licenses and/or certificates to: Persons and businesses that apply or sell pesticides; Pest control dealers and brokers; Persons who advise on agricultural pesticide applications.

Date of Government Version: 05/28/2021 Date Data Arrived at EDR: 05/28/2021 Date Made Active in Reports: 08/20/2021

Number of Days to Update: 84

Source: Department of Pesticide Regulation

Telephone: 916-445-4038 Last EDR Contact: 08/31/2021

Next Scheduled EDR Contact: 12/13/2021 Data Release Frequency: Quarterly

PROC: Certified Processors Database A listing of certified processors.

> Date of Government Version: 06/04/2021 Date Data Arrived at EDR: 06/04/2021 Date Made Active in Reports: 08/27/2021

Number of Days to Update: 84

Source: Department of Conservation

Telephone: 916-323-3836 Last EDR Contact: 09/08/2021

Next Scheduled EDR Contact: 12/20/2021 Data Release Frequency: Quarterly

NOTIFY 65: Proposition 65 Records

Listings of all Proposition 65 incidents reported to counties by the State Water Resources Control Board and the Regional Water Quality Control Board. This database is no longer updated by the reporting agency.

Date of Government Version: 03/12/2021 Date Data Arrived at EDR: 03/16/2021 Date Made Active in Reports: 06/01/2021

Number of Days to Update: 77

Source: State Water Resources Control Board

Telephone: 916-445-3846 Last EDR Contact: 08/26/2021

Next Scheduled EDR Contact: 12/27/2021 Data Release Frequency: No Update Planned

UIC: UIC Listing

A listing of wells identified as underground injection wells, in the California Oil and Gas Wells database.

Date of Government Version: 06/03/2021 Date Data Arrived at EDR: 06/03/2021 Date Made Active in Reports: 08/25/2021

Number of Days to Update: 83

Source: Deaprtment of Conservation

Telephone: 916-445-2408 Last EDR Contact: 09/07/2021

Next Scheduled EDR Contact: 12/20/2021 Data Release Frequency: Varies

UIC GEO: Underground Injection Control Sites (GEOTRACKER)

Underground control injection sites

Date of Government Version: 06/03/2021 Date Data Arrived at EDR: 06/03/2021 Date Made Active in Reports: 08/24/2021

Number of Days to Update: 82

Source: State Water Resource Control Board

Telephone: 866-480-1028 Last EDR Contact: 09/07/2021

Next Scheduled EDR Contact: 12/20/2021 Data Release Frequency: Varies

WASTEWATER PITS: Oil Wastewater Pits Listing

Water officials discovered that oil producers have been dumping chemical-laden wastewater into hundreds of unlined pits that are operating without proper permits. Inspections completed by the Central Valley Regional Water Quality Control Board revealed the existence of previously unidentified waste sites. The water boards review found that more than one-third of the region's active disposal pits are operating without permission.

Date of Government Version: 02/11/2021 Date Data Arrived at EDR: 07/01/2021 Date Made Active in Reports: 09/29/2021

Number of Days to Update: 90

Source: RWQCB, Central Valley Region

Telephone: 559-445-5577 Last EDR Contact: 07/01/2021

Next Scheduled EDR Contact: 10/18/2021 Data Release Frequency: Varies

WDS: Waste Discharge System

Sites which have been issued waste discharge requirements.

Date of Government Version: 06/19/2007 Date Data Arrived at EDR: 06/20/2007 Date Made Active in Reports: 06/29/2007

Number of Days to Update: 9

Source: State Water Resources Control Board

Telephone: 916-341-5227 Last EDR Contact: 08/10/2021

Next Scheduled EDR Contact: 11/29/2021 Data Release Frequency: No Update Planned

WIP: Well Investigation Program Case List

Well Investigation Program case in the San Gabriel and San Fernando Valley area.

Date of Government Version: 07/03/2009 Date Data Arrived at EDR: 07/21/2009 Date Made Active in Reports: 08/03/2009

Number of Days to Update: 13

Source: Los Angeles Water Quality Control Board

Telephone: 213-576-6726 Last EDR Contact: 09/14/2021

Next Scheduled EDR Contact: 01/03/2022 Data Release Frequency: No Update Planned

MILITARY PRIV SITES: Military Privatized Sites (GEOTRACKER)

Military privatized sites

Date of Government Version: 06/03/2021 Date Data Arrived at EDR: 06/03/2021 Date Made Active in Reports: 08/24/2021

Number of Days to Update: 82

Source: State Water Resources Control Board

Telephone: 866-480-1028 Last EDR Contact: 09/07/2021

Next Scheduled EDR Contact: 12/20/2021

Data Release Frequency: Varies

PROJECT: Project Sites (GEOTRACKER)

Projects sites

Date of Government Version: 06/03/2021 Date Data Arrived at EDR: 06/03/2021 Date Made Active in Reports: 08/24/2021

Number of Days to Update: 82

Source: State Water Resources Control Board

Telephone: 866-480-1028 Last EDR Contact: 09/07/2021

Next Scheduled EDR Contact: 12/20/2021

Data Release Frequency: Varies

WDR: Waste Discharge Requirements Listing

In general, the Waste Discharge Requirements (WDRs) Program (sometimes also referred to as the "Non Chapter 15 (Non 15) Program") regulates point discharges that are exempt pursuant to Subsection 20090 of Title 27 and not subject to the Federal Water Pollution Control Act. Exemptions from Title 27 may be granted for nine categories of discharges (e.g., sewage, wastewater, etc.) that meet, and continue to meet, the preconditions listed for each specific exemption. The scope of the WDRs Program also includes the discharge of wastes classified as inert, pursuant to section 20230 of Title 27.

Date of Government Version: 06/07/2021 Date Data Arrived at EDR: 06/07/2021 Date Made Active in Reports: 08/27/2021

Number of Days to Update: 81

Source: State Water Resources Control Board

Telephone: 916-341-5810 Last EDR Contact: 09/08/2021

Next Scheduled EDR Contact: 12/20/2021 Data Release Frequency: Quarterly

CIWQS: California Integrated Water Quality System

The California Integrated Water Quality System (CIWQS) is a computer system used by the State and Regional Water Quality Control Boards to track information about places of environmental interest, manage permits and other orders, track inspections, and manage violations and enforcement activities.

Date of Government Version: 05/19/2021 Date Data Arrived at EDR: 05/19/2021 Date Made Active in Reports: 08/12/2021

Number of Days to Update: 85

Source: State Water Resources Control Board

Telephone: 866-794-4977 Last EDR Contact: 08/31/2021

Next Scheduled EDR Contact: 12/13/2021 Data Release Frequency: Varies

CERS: CalEPA Regulated Site Portal Data

The CalEPA Regulated Site Portal database combines data about environmentally regulated sites and facilities in California into a single database. It combines data from a variety of state and federal databases, and provides an overview of regulated activities across the spectrum of environmental programs for any given location in California. These activities include hazardous materials and waste, state and federal cleanups, impacted ground and surface waters, and toxic materials

Date of Government Version: 04/19/2021 Date Data Arrived at EDR: 04/20/2021 Date Made Active in Reports: 07/07/2021

Number of Days to Update: 78

Source: California Environmental Protection Agency

Telephone: 916-323-2514 Last EDR Contact: 07/15/2021

Next Scheduled EDR Contact: 11/01/2021 Data Release Frequency: Varies

NON-CASE INFO: Non-Case Information Sites (GEOTRACKER)

Non-Case Information sites

Date of Government Version: 06/03/2021 Date Data Arrived at EDR: 06/03/2021 Date Made Active in Reports: 08/24/2021

Number of Days to Update: 82

Source: State Water Resources Control Board

Telephone: 866-480-1028 Last EDR Contact: 09/07/2021

Next Scheduled EDR Contact: 12/20/2021 Data Release Frequency: Varies

OTHER OIL GAS: Other Oil & Gas Projects Sites (GEOTRACKER)

Other Oil & Gas Projects sites

Date of Government Version: 06/03/2021 Date Data Arrived at EDR: 06/03/2021 Date Made Active in Reports: 08/24/2021

Number of Days to Update: 82

Source: State Water Resources Control Board

Telephone: 866-480-1028 Last EDR Contact: 09/07/2021

Next Scheduled EDR Contact: 12/20/2021 Data Release Frequency: Varies

PROD WATER PONDS: Produced Water Ponds Sites (GEOTRACKER)

Produced water ponds sites

Date of Government Version: 06/03/2021 Date Data Arrived at EDR: 06/03/2021 Date Made Active in Reports: 08/24/2021

Number of Days to Update: 82

Source: State Water Resources Control Board

Telephone: 866-480-1028 Last EDR Contact: 09/07/2021

Next Scheduled EDR Contact: 12/20/2021 Data Release Frequency: Varies

SAMPLING POINT: Sampling Point? Public Sites (GEOTRACKER)

Sampling point - public sites

Date of Government Version: 06/03/2021 Date Data Arrived at EDR: 06/03/2021 Date Made Active in Reports: 08/24/2021

Number of Days to Update: 82

Source: State Water Resources Control Board

Telephone: 866-480-1028 Last EDR Contact: 09/07/2021

Next Scheduled EDR Contact: 12/20/2021 Data Release Frequency: Varies

WELL STIM PROJ: Well Stimulation Project (GEOTRACKER)

Includes areas of groundwater monitoring plans, a depiction of the monitoring network, and the facilities, boundaries, and subsurface characteristics of the oilfield and the features (oil and gas wells, produced water ponds, UIC wells, water supply wells, etc?) being monitored

Date of Government Version: 06/03/2021 Date Data Arrived at EDR: 06/03/2021 Date Made Active in Reports: 08/25/2021

Number of Days to Update: 83

Source: State Water Resources Control Board

Telephone: 866-480-1028 Last EDR Contact: 09/07/2021

Next Scheduled EDR Contact: 12/20/2021 Data Release Frequency: Varies

HWTS: Hazardous Waste Tracking System

DTSC maintains the Hazardous Waste Tracking System that stores ID number information since the early 1980s and manifest data since 1993. The system collects both manifest copies from the generator and destination facility.

Date of Government Version: 04/08/2021 Date Data Arrived at EDR: 04/09/2021 Date Made Active in Reports: 04/20/2021

Number of Days to Update: 11

Source: Department of Toxic Substances Control

Telephone: 916-324-2444 Last EDR Contact: 09/30/2021

Next Scheduled EDR Contact: 01/17/2022

Data Release Frequency: Varies

MINES MRDS: Mineral Resources Data System

Mineral Resources Data System

Date of Government Version: 04/06/2018 Date Data Arrived at EDR: 10/21/2019 Date Made Active in Reports: 10/24/2019

Number of Days to Update: 3

Source: USGS

Telephone: 703-648-6533 Last EDR Contact: 08/26/2021

Next Scheduled EDR Contact: 12/06/2021 Data Release Frequency: Varies

PCS ENF: Enforcement data

No description is available for this data

Date of Government Version: 12/31/2014 Date Data Arrived at EDR: 02/05/2015 Date Made Active in Reports: 03/06/2015

Number of Days to Update: 29

Source: EPA

Telephone: 202-564-2497 Last EDR Contact: 09/30/2021

Next Scheduled EDR Contact: 01/17/2022 Data Release Frequency: Varies

PCS INACTIVE: Listing of Inactive PCS Permits

An inactive permit is a facility that has shut down or is no longer discharging.

Date of Government Version: 11/05/2014 Date Data Arrived at EDR: 01/06/2015 Date Made Active in Reports: 05/06/2015

Number of Days to Update: 120

Source: EPA

Telephone: 202-564-2496 Last EDR Contact: 09/30/2021

Next Scheduled EDR Contact: 01/17/2022 Data Release Frequency: Semi-Annually

PCS: Permit Compliance System

PCS is a computerized management information system that contains data on National Pollutant Discharge Elimination System (NPDES) permit holding facilities. PCS tracks the permit, compliance, and enforcement status of NPDES facilities.

Date of Government Version: 07/14/2011 Date Data Arrived at EDR: 08/05/2011 Date Made Active in Reports: 09/29/2011

Number of Days to Update: 55

Source: EPA, Office of Water Telephone: 202-564-2496 Last EDR Contact: 09/30/2021

Next Scheduled EDR Contact: 01/17/2022 Data Release Frequency: Semi-Annually

EDR HIGH RISK HISTORICAL RECORDS

EDR Exclusive Records

EDR MGP: EDR Proprietary Manufactured Gas Plants

The EDR Proprietary Manufactured Gas Plant Database includes records of coal gas plants (manufactured gas plants) compiled by EDR's researchers. Manufactured gas sites were used in the United States from the 1800's to 1950's to produce a gas that could be distributed and used as fuel. These plants used whale oil, rosin, coal, or a mixture of coal, oil, and water that also produced a significant amount of waste. Many of the byproducts of the gas production, such as coal tar (oily waste containing volatile and non-volatile chemicals), sludges, oils and other compounds are potentially hazardous to human health and the environment. The byproduct from this process was frequently disposed of directly at the plant site and can remain or spread slowly, serving as a continuous source of soil and groundwater contamination.

Date of Government Version: N/A
Date Data Arrived at EDR: N/A
Date Made Active in Reports: N/A
Number of Days to Update: N/A

Source: EDR, Inc.
Telephone: N/A
Last EDR Contact: N/A

Next Scheduled EDR Contact: N/A

Data Release Frequency: No Update Planned

EDR Hist Auto: EDR Exclusive Historical Auto Stations

EDR has searched selected national collections of business directories and has collected listings of potential gas station/filling station/service station sites that were available to EDR researchers. EDR's review was limited to those categories of sources that might, in EDR's opinion, include gas station/filling station/service station establishments. The categories reviewed included, but were not limited to gas, gas station, gasoline station, filling station, auto, automobile repair, auto service station, service station, etc. This database falls within a category of information EDR classifies as "High Risk Historical Records", or HRHR. EDR's HRHR effort presents unique and sometimes proprietary data about past sites and operations that typically create environmental concerns, but may not show up in current government records searches.

Date of Government Version: N/A Date Data Arrived at EDR: N/A Date Made Active in Reports: N/A Number of Days to Update: N/A Source: EDR, Inc. Telephone: N/A Last EDR Contact: N/A

Next Scheduled EDR Contact: N/A Data Release Frequency: Varies

EDR Hist Cleaner: EDR Exclusive Historical Cleaners

EDR has searched selected national collections of business directories and has collected listings of potential dry cleaner sites that were available to EDR researchers. EDR's review was limited to those categories of sources that might, in EDR's opinion, include dry cleaning establishments. The categories reviewed included, but were not limited to dry cleaners, cleaners, laundry, laundromat, cleaning/laundry, wash & dry etc. This database falls within a category of information EDR classifies as "High Risk Historical Records", or HRHR. EDR's HRHR effort presents unique and sometimes proprietary data about past sites and operations that typically create environmental concerns, but may not show up in current government records searches.

Date of Government Version: N/A Date Data Arrived at EDR: N/A Date Made Active in Reports: N/A Number of Days to Update: N/A Source: EDR, Inc. Telephone: N/A Last EDR Contact: N/A

Next Scheduled EDR Contact: N/A Data Release Frequency: Varies

EDR RECOVERED GOVERNMENT ARCHIVES

Exclusive Recovered Govt. Archives

RGA LF: Recovered Government Archive Solid Waste Facilities List

The EDR Recovered Government Archive Landfill database provides a list of landfills derived from historical databases and includes many records that no longer appear in current government lists. Compiled from Records formerly available from the Department of Resources Recycling and Recovery in California.

Date of Government Version: N/A
Date Data Arrived at EDR: 07/01/2013
Date Made Active in Reports: 01/13/2014
Number of Days to Update: 196

Source: Department of Resources Recycling and Recovery

Telephone: N/A

Last EDR Contact: 06/01/2012 Next Scheduled EDR Contact: N/A Data Release Frequency: Varies

RGA LUST: Recovered Government Archive Leaking Underground Storage Tank

The EDR Recovered Government Archive Leaking Underground Storage Tank database provides a list of LUST incidents derived from historical databases and includes many records that no longer appear in current government lists. Compiled from Records formerly available from the State Water Resources Control Board in California.

Date of Government Version: N/A
Date Data Arrived at EDR: 07/01/2013
Date Made Active in Reports: 12/30/2013
Number of Days to Update: 182

Source: State Water Resources Control Board

Telephone: N/A

Last EDR Contact: 06/01/2012 Next Scheduled EDR Contact: N/A Data Release Frequency: Varies

COUNTY RECORDS

ALAMEDA COUNTY:

CS ALAMEDA: Contaminated Sites

A listing of contaminated sites overseen by the Toxic Release Program (oil and groundwater contamination from chemical releases and spills) and the Leaking Underground Storage Tank Program (soil and ground water contamination

from leaking petroleum USTs).

Date of Government Version: 01/09/2019 Date Data Arrived at EDR: 01/11/2019 Date Made Active in Reports: 03/05/2019

Number of Days to Update: 53

Source: Alameda County Environmental Health Services

Telephone: 510-567-6700 Last EDR Contact: 09/30/2021

Next Scheduled EDR Contact: 01/17/2022 Data Release Frequency: Semi-Annually

UST ALAMEDA: Underground Tanks

Underground storage tank sites located in Alameda county.

Date of Government Version: 06/29/2021 Date Data Arrived at EDR: 06/30/2021 Date Made Active in Reports: 09/22/2021

Number of Days to Update: 84

Source: Alameda County Environmental Health Services

Telephone: 510-567-6700 Last EDR Contact: 09/30/2021

Next Scheduled EDR Contact: 01/17/2022 Data Release Frequency: Semi-Annually

AMADOR COUNTY:

CUPA AMADOR: CUPA Facility List

Cupa Facility List

Date of Government Version: 08/05/2021 Date Data Arrived at EDR: 08/06/2021 Date Made Active in Reports: 09/17/2021

Number of Days to Update: 42

Source: Amador County Environmental Health

Telephone: 209-223-6439 Last EDR Contact: 07/26/2021

Next Scheduled EDR Contact: 11/15/2021

Data Release Frequency: Varies

BUTTE COUNTY:

CUPA BUTTE: CUPA Facility Listing

Cupa facility list.

Date of Government Version: 04/21/2017 Date Data Arrived at EDR: 04/25/2017 Date Made Active in Reports: 08/09/2017

Number of Days to Update: 106

Source: Public Health Department Telephone: 530-538-7149 Last EDR Contact: 09/30/2021

Next Scheduled EDR Contact: 01/17/2022 Data Release Frequency: No Update Planned

CALVERAS COUNTY:

CUPA CALVERAS: CUPA Facility Listing

Cupa Facility Listing

Date of Government Version: 06/15/2021 Date Data Arrived at EDR: 06/16/2021 Date Made Active in Reports: 07/02/2021

Number of Days to Update: 16

Source: Calveras County Environmental Health

Telephone: 209-754-6399 Last EDR Contact: 09/14/2021

Next Scheduled EDR Contact: 01/03/2022 Data Release Frequency: Quarterly

COLUSA COUNTY:

CUPA COLUSA: CUPA Facility List

Cupa facility list.

Date of Government Version: 04/06/2020 Date Data Arrived at EDR: 04/23/2020 Date Made Active in Reports: 07/10/2020

Number of Days to Update: 78

Source: Health & Human Services Telephone: 530-458-0396 Last EDR Contact: 07/26/2021

Next Scheduled EDR Contact: 11/15/2021 Data Release Frequency: Semi-Annually

CONTRA COSTA COUNTY:

SL CONTRA COSTA: Site List

List includes sites from the underground tank, hazardous waste generator and business plan/2185 programs.

Date of Government Version: 04/21/2021 Date Data Arrived at EDR: 04/22/2021 Date Made Active in Reports: 07/12/2021

Number of Days to Update: 81

Source: Contra Costa Health Services Department

Telephone: 925-646-2286 Last EDR Contact: 07/20/2021

Next Scheduled EDR Contact: 11/08/2021 Data Release Frequency: Semi-Annually

DEL NORTE COUNTY:

CUPA DEL NORTE: CUPA Facility List

Cupa Facility list

Date of Government Version: 12/17/2020 Date Data Arrived at EDR: 01/28/2021 Date Made Active in Reports: 04/16/2021

Number of Days to Update: 78

Source: Del Norte County Environmental Health Division

Telephone: 707-465-0426 Last EDR Contact: 07/20/2021

Next Scheduled EDR Contact: 11/08/2021

Data Release Frequency: Varies

EL DORADO COUNTY:

CUPA EL DORADO: CUPA Facility List

CUPA facility list.

Date of Government Version: 05/10/2021 Date Data Arrived at EDR: 05/12/2021 Date Made Active in Reports: 07/26/2021

Number of Days to Update: 75

Source: El Dorado County Environmental Management Department

Telephone: 530-621-6623 Last EDR Contact: 07/20/2021

Next Scheduled EDR Contact: 11/08/2021

Data Release Frequency: Varies

FRESNO COUNTY:

CUPA FRESNO: CUPA Resources List

Certified Unified Program Agency. CUPA's are responsible for implementing a unified hazardous materials and hazardous waste management regulatory program. The agency provides oversight of businesses that deal with hazardous materials, operate underground storage tanks or aboveground storage tanks.

Date of Government Version: 04/09/2021 Date Data Arrived at EDR: 06/23/2021 Date Made Active in Reports: 09/17/2021

Number of Days to Update: 86

Source: Dept. of Community Health Telephone: 559-445-3271 Last EDR Contact: 10/01/2021

Next Scheduled EDR Contact: 01/10/2022 Data Release Frequency: Semi-Annually

GLENN COUNTY:

CUPA GLENN: CUPA Facility List

Cupa facility list

Date of Government Version: 01/22/2018 Date Data Arrived at EDR: 01/24/2018 Date Made Active in Reports: 03/14/2018

Number of Days to Update: 49

Source: Glenn County Air Pollution Control District

Telephone: 830-934-6500 Last EDR Contact: 07/13/2021

Next Scheduled EDR Contact: 11/01/2021 Data Release Frequency: No Update Planned

HUMBOLDT COUNTY:

CUPA HUMBOLDT: CUPA Facility List

CUPA facility list.

Date of Government Version: 05/17/2021 Date Data Arrived at EDR: 05/18/2021 Date Made Active in Reports: 05/20/2021

Number of Days to Update: 2

Source: Humboldt County Environmental Health

Telephone: N/A

Last EDR Contact: 08/10/2021

Next Scheduled EDR Contact: 11/29/2021 Data Release Frequency: Semi-Annually

IMPERIAL COUNTY:

CUPA IMPERIAL: CUPA Facility List

Cupa facility list.

Date of Government Version: 04/14/2021 Date Data Arrived at EDR: 04/15/2021 Date Made Active in Reports: 07/06/2021

Number of Days to Update: 82

Source: San Diego Border Field Office

Telephone: 760-339-2777 Last EDR Contact: 07/13/2021

Next Scheduled EDR Contact: 11/01/2021

Data Release Frequency: Varies

INYO COUNTY:

CUPA INYO: CUPA Facility List

Cupa facility list.

Date of Government Version: 04/02/2018 Date Data Arrived at EDR: 04/03/2018 Date Made Active in Reports: 06/14/2018

Number of Days to Update: 72

Source: Invo County Environmental Health Services

Telephone: 760-878-0238 Last EDR Contact: 08/10/2021

Next Scheduled EDR Contact: 11/29/2021 Data Release Frequency: Varies

KERN COUNTY:

CUPA KERN: CUPA Facility List

A listing of sites included in the Kern County Hazardous Material Business Plan.

Date of Government Version: 04/22/2021 Date Data Arrived at EDR: 04/30/2021 Date Made Active in Reports: 07/19/2021

Number of Days to Update: 80

Source: Kern County Public Health Telephone: 661-321-3000 Last EDR Contact: 08/10/2021

Next Scheduled EDR Contact: 11/15/2021 Data Release Frequency: Varies

UST KERN: Underground Storage Tank Sites & Tank Listing

Kern County Sites and Tanks Listing.

Date of Government Version: 07/06/2021 Date Data Arrived at EDR: 08/12/2021 Date Made Active in Reports: 08/18/2021

Number of Days to Update: 6

Source: Kern County Environment Health Services Department

Telephone: 661-862-8700 Last EDR Contact: 08/10/2021

Next Scheduled EDR Contact: 11/15/2021 Data Release Frequency: Quarterly

KINGS COUNTY:

CUPA KINGS: CUPA Facility List

A listing of sites included in the county's Certified Unified Program Agency database. California's Secretary for Environmental Protection established the unified hazardous materials and hazardous waste regulatory program as required by chapter 6.11 of the California Health and Safety Code. The Unified Program consolidates the administration, permits, inspections, and enforcement activities.

Date of Government Version: 12/03/2020 Date Data Arrived at EDR: 01/26/2021 Date Made Active in Reports: 04/14/2021

Number of Days to Update: 78

Source: Kings County Department of Public Health

Telephone: 559-584-1411 Last EDR Contact: 09/07/2021

Next Scheduled EDR Contact: 11/29/2021 Data Release Frequency: Varies

LAKE COUNTY:

CUPA LAKE: CUPA Facility List

Cupa facility list

Date of Government Version: 05/10/2021 Date Data Arrived at EDR: 05/12/2021 Date Made Active in Reports: 07/26/2021

Number of Days to Update: 75

Source: Lake County Environmental Health

Telephone: 707-263-1164 Last EDR Contact: 07/06/2021

Next Scheduled EDR Contact: 10/25/2021 Data Release Frequency: Varies

LASSEN COUNTY:

CUPA LASSEN: CUPA Facility List

Cupa facility list

Date of Government Version: 07/31/2020 Date Data Arrived at EDR: 08/21/2020 Date Made Active in Reports: 11/09/2020

Number of Days to Update: 80

Source: Lassen County Environmental Health

Telephone: 530-251-8528 Last EDR Contact: 09/09/2021

Next Scheduled EDR Contact: 11/01/2021 Data Release Frequency: Varies

LOS ANGELES COUNTY:

AOCONCERN: Key Areas of Concerns in Los Angeles County

San Gabriel Valley areas where VOC contamination is at or above the MCL as designated by region 9 EPA office. Date of Government Version: 3/30/2009 Exide Site area is a cleanup plan of lead-impacted soil surrounding the former Exide Facility as designated by the DTSC. Date of Government Version: 7/17/2017

Date of Government Version: 03/30/2009 Date Data Arrived at EDR: 03/31/2009 Date Made Active in Reports: 10/23/2009

Number of Days to Update: 206

Source: N/A Telephone: N/A

Last EDR Contact: 09/09/2021

Next Scheduled EDR Contact: 12/27/2021 Data Release Frequency: No Update Planned

HMS LOS ANGELES: HMS: Street Number List

Industrial Waste and Underground Storage Tank Sites.

Date of Government Version: 07/08/2021 Date Data Arrived at EDR: 07/09/2021 Date Made Active in Reports: 09/29/2021

Number of Days to Update: 82

Source: Department of Public Works

Telephone: 626-458-3517 Last EDR Contact: 09/30/2021

Next Scheduled EDR Contact: 01/17/2022 Data Release Frequency: Semi-Annually

LF LOS ANGELES: List of Solid Waste Facilities Solid Waste Facilities in Los Angeles County.

> Date of Government Version: 07/09/2021 Date Data Arrived at EDR: 07/09/2021 Date Made Active in Reports: 09/29/2021

Number of Days to Update: 82

Source: La County Department of Public Works

Telephone: 818-458-5185 Last EDR Contact: 07/09/2021

Next Scheduled EDR Contact: 10/25/2021 Data Release Frequency: Varies

LF LOS ANGELES CITY: City of Los Angeles Landfills

Landfills owned and maintained by the City of Los Angeles.

Date of Government Version: 01/01/2021 Date Data Arrived at EDR: 02/18/2021 Date Made Active in Reports: 05/10/2021

Number of Days to Update: 81

Source: Engineering & Construction Division

Telephone: 213-473-7869 Last EDR Contact: 10/05/2021

Next Scheduled EDR Contact: 01/24/2022

Data Release Frequency: Varies

LOS ANGELES AST: Active & Inactive AST Inventory

A listing of active & inactive above ground petroleum storage tank site locations, located in the City of Los Angeles.

Date of Government Version: 06/01/2019 Date Data Arrived at EDR: 06/25/2019 Date Made Active in Reports: 08/22/2019

Number of Days to Update: 58

Source: Los Angeles Fire Department

Telephone: 213-978-3800 Last EDR Contact: 09/24/2021

Next Scheduled EDR Contact: 01/03/2022 Data Release Frequency: Varies

LOS ANGELES CO LF METHANE: Methane Producing Landfills

This data was created on April 30, 2012 to represent known disposal sites in Los Angeles County that may produce and emanate methane gas. The shapefile contains disposal sites within Los Angeles County that once accepted degradable refuse material. Information used to create this data was extracted from a landfill survey performed by County Engineers (Major Waste System Map, 1973) as well as historical records from CalRecycle, Regional Water Quality Control Board, and Los Angeles County Department of Public Health

Date of Government Version: 02/04/2021 Date Data Arrived at EDR: 04/16/2021 Date Made Active in Reports: 04/21/2021

Number of Days to Update: 5

Source: Los Angeles County Department of Public Works

Telephone: 626-458-6973 Last EDR Contact: 07/12/2021

Next Scheduled EDR Contact: 10/25/2021 Data Release Frequency: No Update Planned

LOS ANGELES HM: Active & Inactive Hazardous Materials Inventory

A listing of active & inactive hazardous materials facility locations, located in the City of Los Angeles.

Date of Government Version: 04/19/2021 Date Data Arrived at EDR: 06/17/2021 Date Made Active in Reports: 06/28/2021

Number of Days to Update: 11

Source: Los Angeles Fire Department Telephone: 213-978-3800 Last EDR Contact: 09/24/2021

Next Scheduled EDR Contact: 01/03/2022

Data Release Frequency: Varies

LOS ANGELES UST: Active & Inactive UST Inventory

A listing of active & inactive underground storage tank site locations and underground storage tank historical

sites, located in the City of Los Angeles.

Date of Government Version: 04/19/2021 Date Data Arrived at EDR: 06/17/2021 Date Made Active in Reports: 09/14/2021

Number of Days to Update: 89

Source: Los Angeles Fire Department

Telephone: 213-978-3800 Last EDR Contact: 09/24/2021

Next Scheduled EDR Contact: 01/03/2022

Data Release Frequency: Varies

SITE MIT LOS ANGELES: Site Mitigation List

Industrial sites that have had some sort of spill or complaint.

Date of Government Version: 05/26/2021 Date Data Arrived at EDR: 07/09/2021 Date Made Active in Reports: 09/29/2021

Number of Days to Update: 82

Source: Community Health Services

Telephone: 323-890-7806 Last EDR Contact: 07/09/2021

Next Scheduled EDR Contact: 10/25/2021 Data Release Frequency: Annually

UST EL SEGUNDO: City of El Segundo Underground Storage Tank

Underground storage tank sites located in El Segundo city.

Date of Government Version: 01/21/2017 Date Data Arrived at EDR: 04/19/2017 Date Made Active in Reports: 05/10/2017

Number of Days to Update: 21

Source: City of El Segundo Fire Department

Telephone: 310-524-2236 Last EDR Contact: 07/06/2021

Next Scheduled EDR Contact: 10/25/2021 Data Release Frequency: No Update Planned

UST LONG BEACH: City of Long Beach Underground Storage Tank

Underground storage tank sites located in the city of Long Beach.

Date of Government Version: 04/22/2019 Date Data Arrived at EDR: 04/23/2019 Date Made Active in Reports: 06/27/2019

Number of Days to Update: 65

Source: City of Long Beach Fire Department

Telephone: 562-570-2563 Last EDR Contact: 07/13/2021

Next Scheduled EDR Contact: 11/01/2021 Data Release Frequency: Varies

UST TORRANCE: City of Torrance Underground Storage Tank
Underground storage tank sites located in the city of Torrance.

Date of Government Version: 02/02/2021 Date Data Arrived at EDR: 04/28/2021 Date Made Active in Reports: 07/13/2021

Number of Days to Update: 76

Source: City of Torrance Fire Department Telephone: 310-618-2973

Last EDR Contact: 07/13/2021

Next Scheduled EDR Contact: 11/01/2021 Data Release Frequency: Semi-Annually

MADERA COUNTY:

CUPA MADERA: CUPA Facility List

A listing of sites included in the county's Certified Unified Program Agency database. California's Secretary for Environmental Protection established the unified hazardous materials and hazardous waste regulatory program as required by chapter 6.11 of the California Health and Safety Code. The Unified Program consolidates the administration, permits, inspections, and enforcement activities.

Date of Government Version: 08/10/2020 Date Data Arrived at EDR: 08/12/2020 Date Made Active in Reports: 10/23/2020

Number of Days to Update: 72

Source: Madera County Environmental Health

Telephone: 559-675-7823 Last EDR Contact: 08/10/2021

Next Scheduled EDR Contact: 11/29/2021 Data Release Frequency: Varies

MARIN COUNTY:

UST MARIN: Underground Storage Tank Sites Currently permitted USTs in Marin County.

> Date of Government Version: 09/26/2018 Date Data Arrived at EDR: 10/04/2018 Date Made Active in Reports: 11/02/2018

Number of Days to Update: 29

Source: Public Works Department Waste Management

Telephone: 415-473-6647 Last EDR Contact: 09/23/2021

Next Scheduled EDR Contact: 01/10/2022 Data Release Frequency: Semi-Annually

MENDOCINO COUNTY:

UST MENDOCINO: Mendocino County UST Database

A listing of underground storage tank locations in Mendocino County.

Date of Government Version: 03/24/2021 Date Data Arrived at EDR: 04/07/2021 Date Made Active in Reports: 06/24/2021

Number of Days to Update: 78

Source: Department of Public Health

Telephone: 707-463-4466 Last EDR Contact: 08/17/2021

Next Scheduled EDR Contact: 12/06/2021 Data Release Frequency: Annually

MERCED COUNTY:

CUPA MERCED: CUPA Facility List

CUPA facility list.

Date of Government Version: 05/13/2021 Date Data Arrived at EDR: 05/14/2021 Date Made Active in Reports: 07/26/2021

Number of Days to Update: 73

Source: Merced County Environmental Health

Telephone: 209-381-1094 Last EDR Contact: 08/09/2021

Next Scheduled EDR Contact: 11/28/2021

Data Release Frequency: Varies

MONO COUNTY:

CUPA MONO: CUPA Facility List

CUPA Facility List

Date of Government Version: 02/22/2021 Date Data Arrived at EDR: 03/02/2021 Date Made Active in Reports: 05/19/2021

Number of Days to Update: 78

Source: Mono County Health Department

Telephone: 760-932-5580 Last EDR Contact: 08/31/2021

Next Scheduled EDR Contact: 12/06/3021 Data Release Frequency: Varies

MONTEREY COUNTY:

CUPA MONTEREY: CUPA Facility Listing

CUPA Program listing from the Environmental Health Division.

Date of Government Version: 06/23/2021 Date Data Arrived at EDR: 06/23/2021 Date Made Active in Reports: 06/24/2021

Number of Days to Update: 1

Source: Monterey County Health Department

Telephone: 831-796-1297 Last EDR Contact: 09/23/2021

Next Scheduled EDR Contact: 01/10/2022

Data Release Frequency: Varies

NAPA COUNTY:

LUST NAPA: Sites With Reported Contamination

A listing of leaking underground storage tank sites located in Napa county.

Date of Government Version: 01/09/2017 Date Data Arrived at EDR: 01/11/2017 Date Made Active in Reports: 03/02/2017

Number of Days to Update: 50

Source: Napa County Department of Environmental Management

Telephone: 707-253-4269 Last EDR Contact: 08/17/2021

Next Scheduled EDR Contact: 12/06/2021 Data Release Frequency: No Update Planned

UST NAPA: Closed and Operating Underground Storage Tank Sites Underground storage tank sites located in Napa county.

Date of Government Version: 09/05/2019

Date Data Arrived at EDR: 09/09/2019
Date Made Active in Reports: 10/31/2019

Number of Days to Update: 52

Source: Napa County Department of Environmental Management

Telephone: 707-253-4269 Last EDR Contact: 08/17/2021

Next Scheduled EDR Contact: 12/06/2021 Data Release Frequency: No Update Planned

NEVADA COUNTY:

CUPA NEVADA: CUPA Facility List

CUPA facility list.

Date of Government Version: 04/28/2021 Date Data Arrived at EDR: 04/29/2021 Date Made Active in Reports: 07/15/2021

Number of Days to Update: 77

Source: Community Development Agency

Telephone: 530-265-1467 Last EDR Contact: 07/20/2021

Next Scheduled EDR Contact: 11/08/2021 Data Release Frequency: Varies

ORANGE COUNTY:

IND_SITE ORANGE: List of Industrial Site Cleanups

Petroleum and non-petroleum spills.

Date of Government Version: 03/01/2021 Date Data Arrived at EDR: 04/30/2021 Date Made Active in Reports: 07/19/2021

Number of Days to Update: 80

Source: Health Care Agency Telephone: 714-834-3446 Last EDR Contact: 07/29/2021

Next Scheduled EDR Contact: 11/15/2021 Data Release Frequency: Annually

LUST ORANGE: List of Underground Storage Tank Cleanups Orange County Underground Storage Tank Cleanups (LUST).

Date of Government Version: 03/01/2021 Date Data Arrived at EDR: 05/03/2021 Date Made Active in Reports: 05/12/2021

Number of Days to Update: 9

Source: Health Care Agency Telephone: 714-834-3446 Last EDR Contact: 04/29/2021

Next Scheduled EDR Contact: 11/15/2021 Data Release Frequency: Quarterly

UST ORANGE: List of Underground Storage Tank Facilities
Orange County Underground Storage Tank Facilities (UST).

Date of Government Version: 04/29/2021 Date Data Arrived at EDR: 04/30/2021 Date Made Active in Reports: 07/19/2021

Number of Days to Update: 80

Source: Health Care Agency Telephone: 714-834-3446 Last EDR Contact: 07/29/2021

Next Scheduled EDR Contact: 11/15/2021 Data Release Frequency: Quarterly

PLACER COUNTY:

MS PLACER: Master List of Facilities

List includes aboveground tanks, underground tanks and cleanup sites.

Date of Government Version: 05/25/2021 Date Data Arrived at EDR: 05/26/2021 Date Made Active in Reports: 06/01/2021

Number of Days to Update: 6

Source: Placer County Health and Human Services

Telephone: 530-745-2363 Last EDR Contact: 08/24/2021

Next Scheduled EDR Contact: 12/13/2021 Data Release Frequency: Semi-Annually

PLUMAS COUNTY:

CUPA PLUMAS: CUPA Facility List

Plumas County CUPA Program facilities.

Date of Government Version: 03/31/2019 Date Data Arrived at EDR: 04/23/2019 Date Made Active in Reports: 06/26/2019

Number of Days to Update: 64

Source: Plumas County Environmental Health

Telephone: 530-283-6355 Last EDR Contact: 07/13/2021

Next Scheduled EDR Contact: 11/01/2021 Data Release Frequency: Varies

RIVERSIDE COUNTY:

LUST RIVERSIDE: Listing of Underground Tank Cleanup Sites

Riverside County Underground Storage Tank Cleanup Sites (LUST).

Date of Government Version: 06/29/2021 Date Data Arrived at EDR: 06/30/2021 Date Made Active in Reports: 07/14/2021

Number of Days to Update: 14

Source: Department of Environmental Health

Telephone: 951-358-5055 Last EDR Contact: 09/09/2021

Next Scheduled EDR Contact: 12/27/2021 Data Release Frequency: Quarterly

UST RIVERSIDE: Underground Storage Tank Tank List

Underground storage tank sites located in Riverside county.

Date of Government Version: 06/29/2021 Date Data Arrived at EDR: 06/30/2021 Date Made Active in Reports: 07/14/2021

Number of Days to Update: 14

Source: Department of Environmental Health

Telephone: 951-358-5055 Last EDR Contact: 09/09/2021

Next Scheduled EDR Contact: 12/27/2021 Data Release Frequency: Quarterly

SACRAMENTO COUNTY:

CS SACRAMENTO: Toxic Site Clean-Up List

List of sites where unauthorized releases of potentially hazardous materials have occurred.

Date of Government Version: 03/30/2021 Date Data Arrived at EDR: 04/01/2021 Date Made Active in Reports: 06/23/2021

Number of Days to Update: 83

Source: Sacramento County Environmental Management

Telephone: 916-875-8406 Last EDR Contact: 09/28/2021

Next Scheduled EDR Contact: 01/10/2022 Data Release Frequency: Quarterly

ML SACRAMENTO: Master Hazardous Materials Facility List

Any business that has hazardous materials on site - hazardous material storage sites, underground storage tanks, waste generators.

Date of Government Version: 03/30/2021 Date Data Arrived at EDR: 04/01/2021 Date Made Active in Reports: 06/25/2021

Number of Days to Update: 85

Source: Sacramento County Environmental Management

Telephone: 916-875-8406 Last EDR Contact: 10/01/2021

Next Scheduled EDR Contact: 01/10/2022 Data Release Frequency: Quarterly

SAN BENITO COUNTY:

CUPA SAN BENITO: CUPA Facility List

Cupa facility list

Date of Government Version: 04/28/2021 Date Data Arrived at EDR: 04/29/2021 Date Made Active in Reports: 05/03/2021

Number of Days to Update: 4

Source: San Benito County Environmental Health

Telephone: N/A

Last EDR Contact: 07/26/2021

Next Scheduled EDR Contact: 11/15/2021 Data Release Frequency: Varies

SAN BERNARDINO COUNTY:

PERMITS SAN BERNARDINO: Hazardous Material Permits

This listing includes underground storage tanks, medical waste handlers/generators, hazardous materials handlers, hazardous waste generators, and waste oil generators/handlers.

Date of Government Version: 05/19/2021 Date Data Arrived at EDR: 05/19/2021 Date Made Active in Reports: 06/07/2021

Number of Days to Update: 19

Source: San Bernardino County Fire Department Hazardous Materials Division

Telephone: 909-387-3041 Last EDR Contact: 07/27/2021

Next Scheduled EDR Contact: 11/15/2021 Data Release Frequency: Quarterly

SAN DIEGO COUNTY:

HMMD SAN DIEGO: Hazardous Materials Management Division Database

The database includes: HE58 - This report contains the business name, site address, business phone number, establishment 'H' permit number, type of permit, and the business status. HE17 - In addition to providing the same information provided in the HE58 listing, HE17 provides inspection dates, violations received by the establishment, hazardous waste generated, the quantity, method of storage, treatment/disposal of waste and the hauler, and information on underground storage tanks. Unauthorized Release List - Includes a summary of environmental contamination cases in San Diego County (underground tank cases, non-tank cases, groundwater contamination, and soil contamination are included.)

Date of Government Version: 05/28/2021 Date Data Arrived at EDR: 05/28/2021 Date Made Active in Reports: 08/20/2021

Number of Days to Update: 84

Source: Hazardous Materials Management Division

Telephone: 619-338-2268 Last EDR Contact: 08/31/2021

Next Scheduled EDR Contact: 12/13/2021 Data Release Frequency: Quarterly

LF SAN DIEGO: Solid Waste Facilities
San Diego County Solid Waste Facilities.

Date of Government Version: 10/01/2020 Date Data Arrived at EDR: 11/23/2020 Date Made Active in Reports: 02/08/2021

Number of Days to Update: 77

Source: Department of Health Services

Telephone: 619-338-2209 Last EDR Contact: 07/27/2021

Next Scheduled EDR Contact: 11/01/2021 Data Release Frequency: Varies

SAN DIEGO CO LOP: Local Oversight Program Listing

A listing of all LOP release sites that are or were under the County of San Diego's jurisdiction. Included are closed or transferred cases, open cases, and cases that did not have a case type indicated. The cases without a case type are mostly complaints; however, some of them could be LOP cases.

Date of Government Version: 07/14/2020 Date Data Arrived at EDR: 07/16/2020 Date Made Active in Reports: 09/29/2020

Number of Days to Update: 75

Source: Department of Environmental Health

Telephone: 858-505-6874 Last EDR Contact: 07/13/2021

Next Scheduled EDR Contact: 11/01/2021

Data Release Frequency: Varies

SAN DIEGO CO SAM: Environmental Case Listing

The listing contains all underground tank release cases and projects pertaining to properties contaminated with hazardous substances that are actively under review by the Site Assessment and Mitigation Program.

Date of Government Version: 03/23/2010 Date Data Arrived at EDR: 06/15/2010 Date Made Active in Reports: 07/09/2010

Number of Days to Update: 24

Source: San Diego County Department of Environmental Health

Telephone: 619-338-2371 Last EDR Contact: 08/24/2021

Next Scheduled EDR Contact: 12/13/2021 Data Release Frequency: No Update Planned

SAN FRANCISCO COUNTY:

CUPA SAN FRANCISCO CO: CUPA Facility Listing

Cupa facilities

Date of Government Version: 05/06/2021 Date Data Arrived at EDR: 05/07/2021 Date Made Active in Reports: 07/23/2021

Number of Days to Update: 77

Source: San Francisco County Department of Environmental Health

Telephone: 415-252-3896 Last EDR Contact: 07/27/2021

Next Scheduled EDR Contact: 11/15/2021 Data Release Frequency: Varies

LUST SAN FRANCISCO: Local Oversite Facilities

A listing of leaking underground storage tank sites located in San Francisco county.

Date of Government Version: 09/19/2008 Date Data Arrived at EDR: 09/19/2008 Date Made Active in Reports: 09/29/2008

Number of Days to Update: 10

Source: Department Of Public Health San Francisco County

Telephone: 415-252-3920 Last EDR Contact: 07/27/2021

Next Scheduled EDR Contact: 11/15/2021 Data Release Frequency: No Update Planned

UST SAN FRANCISCO: Underground Storage Tank Information

Underground storage tank sites located in San Francisco county.

Date of Government Version: 05/06/2021 Date Data Arrived at EDR: 05/07/2021 Date Made Active in Reports: 07/23/2021

Number of Days to Update: 77

Source: Department of Public Health

Telephone: 415-252-3920 Last EDR Contact: 07/27/2021

Next Scheduled EDR Contact: 11/15/2021 Data Release Frequency: Quarterly

SAN JOAQUIN COUNTY:

UST SAN JOAQUIN: San Joaquin Co. UST

A listing of underground storage tank locations in San Joaquin county.

Date of Government Version: 06/22/2018 Date Data Arrived at EDR: 06/26/2018 Date Made Active in Reports: 07/11/2018

Number of Days to Update: 15

Source: Environmental Health Department

Telephone: N/A

Last EDR Contact: 09/09/2021

Next Scheduled EDR Contact: 12/27/2021 Data Release Frequency: Semi-Annually

SAN LUIS OBISPO COUNTY:

CUPA SAN LUIS OBISPO: CUPA Facility List

Cupa Facility List.

Date of Government Version: 05/07/2021 Date Data Arrived at EDR: 05/11/2021 Date Made Active in Reports: 05/14/2021

Number of Days to Update: 3

Source: San Luis Obispo County Public Health Department

Telephone: 805-781-5596 Last EDR Contact: 08/10/2021

Next Scheduled EDR Contact: 11/29/2021 Data Release Frequency: Varies

SAN MATEO COUNTY:

BI SAN MATEO: Business Inventory

List includes Hazardous Materials Business Plan, hazardous waste generators, and underground storage tanks.

Date of Government Version: 02/20/2020 Date Data Arrived at EDR: 02/20/2020 Date Made Active in Reports: 04/24/2020

Number of Days to Update: 64

Source: San Mateo County Environmental Health Services Division

Telephone: 650-363-1921 Last EDR Contact: 09/10/2021

Next Scheduled EDR Contact: 12/20/2021 Data Release Frequency: Annually

LUST SAN MATEO: Fuel Leak List

A listing of leaking underground storage tank sites located in San Mateo county.

Date of Government Version: 03/29/2019 Date Data Arrived at EDR: 03/29/2019 Date Made Active in Reports: 05/29/2019

Number of Days to Update: 61

Source: San Mateo County Environmental Health Services Division

Telephone: 650-363-1921 Last EDR Contact: 08/31/2021

Next Scheduled EDR Contact: 12/20/2021 Data Release Frequency: Semi-Annually

SANTA BARBARA COUNTY:

CUPA SANTA BARBARA: CUPA Facility Listing

CUPA Program Listing from the Environmental Health Services division.

Date of Government Version: 09/08/2011 Date Data Arrived at EDR: 09/09/2011 Date Made Active in Reports: 10/07/2011

Number of Days to Update: 28

Source: Santa Barbara County Public Health Department

Telephone: 805-686-8167 Last EDR Contact: 08/10/2021

Next Scheduled EDR Contact: 11/29/2021 Data Release Frequency: No Update Planned

SANTA CLARA COUNTY:

CUPA SANTA CLARA: Cupa Facility List

Cupa facility list

Date of Government Version: 02/24/2021 Date Data Arrived at EDR: 02/26/2021 Date Made Active in Reports: 05/19/2021

Number of Days to Update: 82

Source: Department of Environmental Health

Telephone: 408-918-1973 Last EDR Contact: 08/04/2021

Next Scheduled EDR Contact: 11/29/2021 Data Release Frequency: Varies

HIST LUST SANTA CLARA: HIST LUST - Fuel Leak Site Activity Report

A listing of open and closed leaking underground storage tanks. This listing is no longer updated by the county.

Leaking underground storage tanks are now handled by the Department of Environmental Health.

Date of Government Version: 03/29/2005 Date Data Arrived at EDR: 03/30/2005 Date Made Active in Reports: 04/21/2005

Number of Days to Update: 22

Source: Santa Clara Valley Water District

Telephone: 408-265-2600 Last EDR Contact: 03/23/2009

Next Scheduled EDR Contact: 06/22/2009 Data Release Frequency: No Update Planned

LUST SANTA CLARA: LOP Listing

A listing of leaking underground storage tanks located in Santa Clara county.

Date of Government Version: 03/03/2014 Date Data Arrived at EDR: 03/05/2014 Date Made Active in Reports: 03/18/2014

Number of Days to Update: 13

Source: Department of Environmental Health

Telephone: 408-918-3417 Last EDR Contact: 08/17/2021

Next Scheduled EDR Contact: 12/06/2021 Data Release Frequency: No Update Planned

SAN JOSE HAZMAT: Hazardous Material Facilities

Hazardous material facilities, including underground storage tank sites.

Date of Government Version: 11/03/2020 Date Data Arrived at EDR: 11/05/2020 Date Made Active in Reports: 01/26/2021

Number of Days to Update: 82

Source: City of San Jose Fire Department

Telephone: 408-535-7694 Last EDR Contact: 07/27/2021

Next Scheduled EDR Contact: 11/15/2021 Data Release Frequency: Annually

SANTA CRUZ COUNTY:

CUPA SANTA CRUZ: CUPA Facility List CUPA facility listing.

Date of Government Version: 01/21/2017 Date Data Arrived at EDR: 02/22/2017 Date Made Active in Reports: 05/23/2017

Number of Days to Update: 90

Source: Santa Cruz County Environmental Health

Telephone: 831-464-2761 Last EDR Contact: 08/10/2021

Next Scheduled EDR Contact: 11/29/2021 Data Release Frequency: Varies

SHASTA COUNTY:

CUPA SHASTA: CUPA Facility List

Cupa Facility List.

Date of Government Version: 06/15/2017 Date Data Arrived at EDR: 06/19/2017 Date Made Active in Reports: 08/09/2017

Number of Days to Update: 51

Source: Shasta County Department of Resource Management

Telephone: 530-225-5789 Last EDR Contact: 08/10/2021

Next Scheduled EDR Contact: 11/29/2021

Data Release Frequency: Varies

SOLANO COUNTY:

LUST SOLANO: Leaking Underground Storage Tanks

A listing of leaking underground storage tank sites located in Solano county.

Date of Government Version: 06/04/2019 Date Data Arrived at EDR: 06/06/2019 Date Made Active in Reports: 08/13/2019

Number of Days to Update: 68

Source: Solano County Department of Environmental Management

Telephone: 707-784-6770 Last EDR Contact: 08/24/2021

Next Scheduled EDR Contact: 12/13/2021 Data Release Frequency: Quarterly

UST SOLANO: Underground Storage Tanks

Underground storage tank sites located in Solano county.

Date of Government Version: 06/22/2021 Date Data Arrived at EDR: 06/23/2021 Date Made Active in Reports: 09/17/2021

Number of Days to Update: 86

Source: Solano County Department of Environmental Management

Telephone: 707-784-6770 Last EDR Contact: 09/09/2021

Next Scheduled EDR Contact: 12/12/2021 Data Release Frequency: Quarterly

SONOMA COUNTY:

CUPA SONOMA: Cupa Facility List

Cupa Facility list

Date of Government Version: 07/02/2021 Date Data Arrived at EDR: 07/06/2021 Date Made Active in Reports: 07/14/2021

Number of Days to Update: 8

Source: County of Sonoma Fire & Emergency Services Department

Telephone: 707-565-1174 Last EDR Contact: 09/14/2021

Next Scheduled EDR Contact: 01/03/2022 Data Release Frequency: Varies

LUST SONOMA: Leaking Underground Storage Tank Sites

A listing of leaking underground storage tank sites located in Sonoma county.

Date of Government Version: 06/30/2021 Date Data Arrived at EDR: 06/30/2021 Date Made Active in Reports: 09/24/2021

Number of Days to Update: 86

Source: Department of Health Services

Telephone: 707-565-6565 Last EDR Contact: 09/14/2021

Next Scheduled EDR Contact: 01/03/2022 Data Release Frequency: Quarterly

STANISLAUS COUNTY:

CUPA STANISLAUS: CUPA Facility List

Cupa facility list

Date of Government Version: 05/14/2021 Date Data Arrived at EDR: 05/17/2021 Date Made Active in Reports: 08/03/2021

Number of Days to Update: 78

Source: Stanislaus County Department of Ennvironmental Protection

Telephone: 209-525-6751 Last EDR Contact: 07/06/2021

Next Scheduled EDR Contact: 10/25/2021

Data Release Frequency: Varies

SUTTER COUNTY:

UST SUTTER: Underground Storage Tanks

Underground storage tank sites located in Sutter county.

Date of Government Version: 05/25/2021 Date Data Arrived at EDR: 05/26/2021 Date Made Active in Reports: 08/18/2021

Number of Days to Update: 84

Source: Sutter County Environmental Health Services

Telephone: 530-822-7500 Last EDR Contact: 08/24/2021

Next Scheduled EDR Contact: 12/13/2021 Data Release Frequency: Semi-Annually

TEHAMA COUNTY:

CUPA TEHAMA: CUPA Facility List

Cupa facilities

Date of Government Version: 01/13/2021 Date Data Arrived at EDR: 01/14/2021 Date Made Active in Reports: 04/06/2021

Number of Days to Update: 82

Source: Tehama County Department of Environmental Health

Telephone: 530-527-8020 Last EDR Contact: 08/24/2021

Next Scheduled EDR Contact: 11/15/2021 Data Release Frequency: Varies

TRINITY COUNTY:

CUPA TRINITY: CUPA Facility List

Cupa facility list

Date of Government Version: 04/14/2021 Date Data Arrived at EDR: 04/15/2021 Date Made Active in Reports: 07/06/2021

Number of Days to Update: 82

Source: Department of Toxic Substances Control

Telephone: 760-352-0381 Last EDR Contact: 07/13/2021

Next Scheduled EDR Contact: 11/01/2021 Data Release Frequency: Varies

TULARE COUNTY:

CUPA TULARE: CUPA Facility List Cupa program facilities

Date of Government Version: 04/26/2021 Date Data Arrived at EDR: 04/28/2021 Date Made Active in Reports: 07/13/2021

Number of Days to Update: 76

Source: Tulare County Environmental Health Services Division

Telephone: 559-624-7400 Last EDR Contact: 08/24/2021

Next Scheduled EDR Contact: 11/15/2021 Data Release Frequency: Varies

TUOLUMNE COUNTY:

CUPA TUOLUMNE: CUPA Facility List

Cupa facility list

Date of Government Version: 04/23/2018 Date Data Arrived at EDR: 04/25/2018 Date Made Active in Reports: 06/25/2018

Number of Days to Update: 61

Source: Divison of Environmental Health

Telephone: 209-533-5633 Last EDR Contact: 07/13/2021

Next Scheduled EDR Contact: 11/01/2021 Data Release Frequency: Varies

VENTURA COUNTY:

BWT VENTURA: Business Plan, Hazardous Waste Producers, and Operating Underground Tanks

The BWT list indicates by site address whether the Environmental Health Division has Business Plan (B), Waste

Producer (W), and/or Underground Tank (T) information.

Date of Government Version: 03/29/2021 Date Data Arrived at EDR: 04/22/2021 Date Made Active in Reports: 07/12/2021

Number of Days to Update: 81

Source: Ventura County Environmental Health Division

Telephone: 805-654-2813 Last EDR Contact: 07/15/2021

Next Scheduled EDR Contact: 11/01/2021 Data Release Frequency: Quarterly

LF VENTURA: Inventory of Illegal Abandoned and Inactive Sites

Ventura County Inventory of Closed, Illegal Abandoned, and Inactive Sites.

Date of Government Version: 12/01/2011 Date Data Arrived at EDR: 12/01/2011 Date Made Active in Reports: 01/19/2012

Number of Days to Update: 49

Source: Environmental Health Division

Telephone: 805-654-2813 Last EDR Contact: 09/23/2021

Next Scheduled EDR Contact: 01/10/2022 Data Release Frequency: No Update Planned

LUST VENTURA: Listing of Underground Tank Cleanup Sites

Ventura County Underground Storage Tank Cleanup Sites (LUST).

Date of Government Version: 05/29/2008 Date Data Arrived at EDR: 06/24/2008 Date Made Active in Reports: 07/31/2008

Number of Days to Update: 37

Source: Environmental Health Division

Telephone: 805-654-2813 Last EDR Contact: 08/04/2021

Next Scheduled EDR Contact: 11/22/2021 Data Release Frequency: No Update Planned

MED WASTE VENTURA: Medical Waste Program List

To protect public health and safety and the environment from potential exposure to disease causing agents, the Environmental Health Division Medical Waste Program regulates the generation, handling, storage, treatment and disposal of medical waste throughout the County.

Date of Government Version: 03/29/2021 Date Data Arrived at EDR: 04/21/2021 Date Made Active in Reports: 04/23/2021

Number of Days to Update: 2

Source: Ventura County Resource Management Agency

Telephone: 805-654-2813 Last EDR Contact: 07/15/2021

Next Scheduled EDR Contact: 11/01/2021 Data Release Frequency: Quarterly

UST VENTURA: Underground Tank Closed Sites List

Ventura County Operating Underground Storage Tank Sites (UST)/Underground Tank Closed Sites List.

Date of Government Version: 05/26/2021 Date Data Arrived at EDR: 06/04/2021 Date Made Active in Reports: 08/27/2021

Number of Days to Update: 84

Source: Environmental Health Division

Telephone: 805-654-2813 Last EDR Contact: 09/08/2021

Next Scheduled EDR Contact: 12/20/2021 Data Release Frequency: Quarterly

YOLO COUNTY:

UST YOLO: Underground Storage Tank Comprehensive Facility Report Underground storage tank sites located in Yolo county.

Date of Government Version: 06/22/2021 Date Data Arrived at EDR: 06/28/2021 Date Made Active in Reports: 09/21/2021

Number of Days to Update: 85

Source: Yolo County Department of Health

Telephone: 530-666-8646 Last EDR Contact: 09/23/2021

Next Scheduled EDR Contact: 01/10/2022 Data Release Frequency: Annually

YUBA COUNTY:

CUPA YUBA: CUPA Facility List

CUPA facility listing for Yuba County.

Date of Government Version: 04/21/2021 Date Data Arrived at EDR: 04/22/2021 Date Made Active in Reports: 05/12/2021

Number of Days to Update: 20

Source: Yuba County Environmental Health Department

Telephone: 530-749-7523 Last EDR Contact: 07/20/2021

Next Scheduled EDR Contact: 11/08/2021

Data Release Frequency: Varies

OTHER DATABASE(S)

Depending on the geographic area covered by this report, the data provided in these specialty databases may or may not be complete. For example, the existence of wetlands information data in a specific report does not mean that all wetlands in the area covered by the report are included. Moreover, the absence of any reported wetlands information does not necessarily mean that wetlands do not exist in the area covered by the report.

CT MANIFEST: Hazardous Waste Manifest Data

Facility and manifest data. Manifest is a document that lists and tracks hazardous waste from the generator through transporters to a tsd facility.

Date of Government Version: 03/24/2021 Date Data Arrived at EDR: 05/11/2021 Date Made Active in Reports: 07/28/2021

Number of Days to Update: 78

Source: Department of Energy & Environmental Protection

Telephone: 860-424-3375 Last EDR Contact: 08/10/2021

Next Scheduled EDR Contact: 11/22/2021 Data Release Frequency: No Update Planned

NJ MANIFEST: Manifest Information Hazardous waste manifest information.

> Date of Government Version: 12/31/2018 Date Data Arrived at EDR: 04/10/2019 Date Made Active in Reports: 05/16/2019

Number of Days to Update: 36

Source: Department of Environmental Protection

Telephone: N/A

Last EDR Contact: 10/05/2021

Next Scheduled EDR Contact: 01/17/2022 Data Release Frequency: Annually

NY MANIFEST: Facility and Manifest Data

Manifest is a document that lists and tracks hazardous waste from the generator through transporters to a TSD

acility.

Date of Government Version: 01/01/2019 Date Data Arrived at EDR: 04/29/2020 Date Made Active in Reports: 07/10/2020

Number of Days to Update: 72

Source: Department of Environmental Conservation

Telephone: 518-402-8651 Last EDR Contact: 07/29/2021

Next Scheduled EDR Contact: 11/08/2021 Data Release Frequency: Quarterly

PA MANIFEST: Manifest Information
Hazardous waste manifest information.

Date of Government Version: 06/30/2018 Date Data Arrived at EDR: 07/19/2019 Date Made Active in Reports: 09/10/2019

Number of Days to Update: 53

Source: Department of Environmental Protection

Telephone: 717-783-8990 Last EDR Contact: 07/07/2021

Next Scheduled EDR Contact: 10/25/2021 Data Release Frequency: Annually

RI MANIFEST: Manifest information Hazardous waste manifest information

> Date of Government Version: 12/31/2019 Date Data Arrived at EDR: 02/11/2021 Date Made Active in Reports: 02/24/2021

Number of Days to Update: 13

Source: Department of Environmental Management

Telephone: 401-222-2797 Last EDR Contact: 08/11/2021

Next Scheduled EDR Contact: 11/29/2021 Data Release Frequency: Annually

WI MANIFEST: Manifest Information
Hazardous waste manifest information.

Date of Government Version: 05/31/2018 Date Data Arrived at EDR: 06/19/2019 Date Made Active in Reports: 09/03/2019

Number of Days to Update: 76

Source: Department of Natural Resources

Telephone: N/A

Last EDR Contact: 09/01/2021

Next Scheduled EDR Contact: 12/20/2021 Data Release Frequency: Annually

Oil/Gas Pipelines

Source: Endeavor Business Media

Petroleum Bundle (Crude Oil, Refined Products, Petrochemicals, Gas Liquids (LPG/NGL), and Specialty Gases (Miscellaneous)) N = Natural Gas Bundle (Natural Gas, Gas Liquids (LPG/NGL), and Specialty Gases (Miscellaneous)). This map includes information copyrighted by Endeavor Business Media. This information is provided on a best effort basis and Endeavor Business Media does not guarantee its accuracy nor warrant its fitness for any particular purpose. Such information has been reprinted with the permission of Endeavor Business Media.

Electric Power Transmission Line Data

Source: Endeavor Business Media

This map includes information copyrighted by Endeavor Business Media. This information is provided on a best effort basis and Endeavor Business Media does not guarantee its accuracy nor warrant its fitness for any particular purpose. Such information has been reprinted with the permission of Endeavor Business Media.

Sensitive Receptors: There are individuals deemed sensitive receptors due to their fragile immune systems and special sensitivity to environmental discharges. These sensitive receptors typically include the elderly, the sick, and children. While the location of all sensitive receptors cannot be determined, EDR indicates those buildings and facilities - schools, daycares, hospitals, medical centers, and nursing homes - where individuals who are sensitive receptors are likely to be located.

AHA Hospitals:

Source: American Hospital Association, Inc.

Telephone: 312-280-5991

The database includes a listing of hospitals based on the American Hospital Association's annual survey of hospitals.

Medical Centers: Provider of Services Listing

Source: Centers for Medicare & Medicaid Services

Telephone: 410-786-3000

A listing of hospitals with Medicare provider number, produced by Centers of Medicare & Medicaid Services,

a federal agency within the U.S. Department of Health and Human Services.

Nursing Homes

Source: National Institutes of Health

Telephone: 301-594-6248

Information on Medicare and Medicaid certified nursing homes in the United States.

Public Schools

Source: National Center for Education Statistics

Telephone: 202-502-7300

The National Center for Education Statistics' primary database on elementary

and secondary public education in the United States. It is a comprehensive, annual, national statistical database of all public elementary and secondary schools and school districts, which contains data that are

comparable across all states.

Private Schools

Source: National Center for Education Statistics

Telephone: 202-502-7300

The National Center for Education Statistics' primary database on private school locations in the United States.

Daycare Centers: Licensed Facilities Source: Department of Social Services

Telephone: 916-657-4041

Flood Zone Data: This data was obtained from the Federal Emergency Management Agency (FEMA). It depicts 100-year and 500-year flood zones as defined by FEMA. It includes the National Flood Hazard Layer (NFHL) which incorporates Flood Insurance Rate Map (FIRM) data and Q3 data from FEMA in areas not covered by NFHL.

Source: FEMA

Telephone: 877-336-2627

Date of Government Version: 2003, 2015

NWI: National Wetlands Inventory. This data, available in select counties across the country, was obtained by EDR in 2002, 2005 and 2010 from the U.S. Fish and Wildlife Service.

State Wetlands Data: Wetland Inventory
Source: Department of Fish and Wildlife

Telephone: 916-445-0411

Current USGS 7.5 Minute Topographic Map Source: U.S. Geological Survey

STREET AND ADDRESS INFORMATION

© 2015 TomTom North America, Inc. All rights reserved. This material is proprietary and the subject of copyright protection and other intellectual property rights owned by or licensed to Tele Atlas North America, Inc. The use of this material is subject to the terms of a license agreement. You will be held liable for any unauthorized copying or disclosure of this material.

GEOCHECK®- PHYSICAL SETTING SOURCE ADDENDUM

TARGET PROPERTY ADDRESS

HEACOCK PARKING LOT HEACOCK ST/PERRIS VALLEY CHANNEL MORENO VALLEY, CA 92551

TARGET PROPERTY COORDINATES

Latitude (North): 33.859783 - 33° 51' 35.22" Longitude (West): 117.2434 - 117° 14' 36.24"

Universal Tranverse Mercator: Zone 11 UTM X (Meters): 477485.2 UTM Y (Meters): 3746441.8

Elevation: 1476 ft. above sea level

USGS TOPOGRAPHIC MAP

Target Property Map: 5641330 PERRIS, CA

Version Date: 2012

Northeast Map: 5641326 SUNNYMEAD, CA

Version Date: 2012

Southwest Map: 5641324 STEELE PEAK, CA

Version Date: 2012

Northwest Map: 5641312 RIVERSIDE EAST, CA

Version Date: 2012

EDR's GeoCheck Physical Setting Source Addendum is provided to assist the environmental professional in forming an opinion about the impact of potential contaminant migration.

Assessment of the impact of contaminant migration generally has two principle investigative components:

- 1. Groundwater flow direction, and
- 2. Groundwater flow velocity.

Groundwater flow direction may be impacted by surface topography, hydrology, hydrogeology, characteristics of the soil, and nearby wells. Groundwater flow velocity is generally impacted by the nature of the geologic strata.

GROUNDWATER FLOW DIRECTION INFORMATION

Groundwater flow direction for a particular site is best determined by a qualified environmental professional using site-specific well data. If such data is not reasonably ascertainable, it may be necessary to rely on other sources of information, such as surface topographic information, hydrologic information, hydrogeologic data collected on nearby properties, and regional groundwater flow information (from deep aquifers).

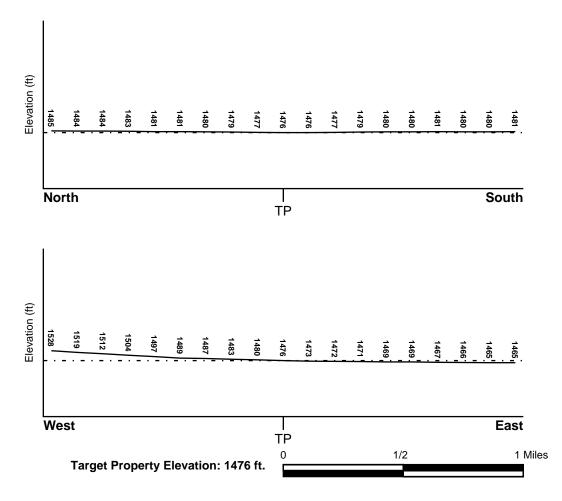
TOPOGRAPHIC INFORMATION

Surface topography may be indicative of the direction of surficial groundwater flow. This information can be used to assist the environmental professional in forming an opinion about the impact of nearby contaminated properties or, should contamination exist on the target property, what downgradient sites might be impacted.

TARGET PROPERTY TOPOGRAPHY

General Topographic Gradient: General East

SURROUNDING TOPOGRAPHY: ELEVATION PROFILES



Source: Topography has been determined from the USGS 7.5' Digital Elevation Model and should be evaluated on a relative (not an absolute) basis. Relative elevation information between sites of close proximity should be field verified.

HYDROLOGIC INFORMATION

Surface water can act as a hydrologic barrier to groundwater flow. Such hydrologic information can be used to assist the environmental professional in forming an opinion about the impact of nearby contaminated properties or, should contamination exist on the target property, what downgradient sites might be impacted.

Refer to the Physical Setting Source Map following this summary for hydrologic information (major waterways and bodies of water).

FEMA FLOOD ZONE

Flood Plain Panel at Target Property FEMA Source Type

06065C1430H FEMA FIRM Flood data

Additional Panels in search area: FEMA Source Type

06065C1410G FEMA FIRM Flood data

NATIONAL WETLAND INVENTORY

NWI Quad at Target Property Data Coverage

NOT AVAILABLE YES - refer to the Overview Map and Detail Map

HYDROGEOLOGIC INFORMATION

Hydrogeologic information obtained by installation of wells on a specific site can often be an indicator of groundwater flow direction in the immediate area. Such hydrogeologic information can be used to assist the environmental professional in forming an opinion about the impact of nearby contaminated properties or, should contamination exist on the target property, what downgradient sites might be impacted.

Site-Specific Hydrogeological Data*:

Search Radius: 1.25 miles Status: Not found

AQUIFLOW®

Search Radius: 1.000 Mile.

EDR has developed the AQUIFLOW Information System to provide data on the general direction of groundwater flow at specific points. EDR has reviewed reports submitted by environmental professionals to regulatory authorities at select sites and has extracted the date of the report, groundwater flow direction as determined hydrogeologically, and the depth to water table.

LOCATION GENERAL DIRECTION

MAP ID FROM TP GROUNDWATER FLOW

Not Reported

GROUNDWATER FLOW VELOCITY INFORMATION

Groundwater flow velocity information for a particular site is best determined by a qualified environmental professional using site specific geologic and soil strata data. If such data are not reasonably ascertainable, it may be necessary to rely on other sources of information, including geologic age identification, rock stratigraphic unit and soil characteristics data collected on nearby properties and regional soil information. In general, contaminant plumes move more quickly through sandy-gravelly types of soils than silty-clayey types of soils.

GEOLOGIC INFORMATION IN GENERAL AREA OF TARGET PROPERTY

Geologic information can be used by the environmental professional in forming an opinion about the relative speed at which contaminant migration may be occurring.

ROCK STRATIGRAPHIC UNIT

GEOLOGIC AGE IDENTIFICATION

Era: Mesozoic Category: Plutonic and Intrusive Rocks

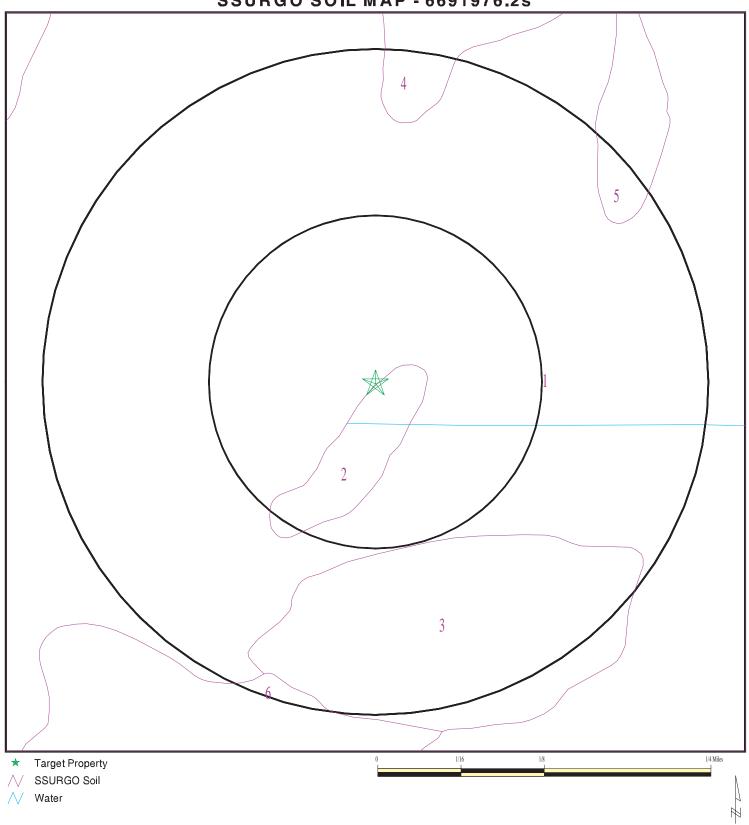
System: Cretaceous

Series: Cretaceous granitic rocks

Code: Kg (decoded above as Era, System & Series)

Geologic Age and Rock Stratigraphic Unit Source: P.G. Schruben, R.E. Arndt and W.J. Bawiec, Geology of the Conterminous U.S. at 1:2,500,000 Scale - a digital representation of the 1974 P.B. King and H.M. Beikman Map, USGS Digital Data Series DDS - 11 (1994).

SSURGO SOIL MAP - 6691976.2s



SITE NAME: Heacock Parking Lot
ADDRESS: Heacock St/Perris Valley Channel
Moreno Valley CA 92551
LAT/LONG: 33.859783 / 117.2434

CLIENT: CASC Engineering and Consulting CONTACT: Chris Sidor INQUIRY#: 6691976.2s

DATE: October 06, 2021 1:50 pm

Copyright © 2021 EDR, Inc. © 2015 TomTom Rel. 2015.

DOMINANT SOIL COMPOSITION IN GENERAL AREA OF TARGET PROPERTY

The U.S. Department of Agriculture's (USDA) Soil Conservation Service (SCS) leads the National Cooperative Soil Survey (NCSS) and is responsible for collecting, storing, maintaining and distributing soil survey information for privately owned lands in the United States. A soil map in a soil survey is a representation of soil patterns in a landscape. The following information is based on Soil Conservation Service SSURGO data.

Soil Map ID: 1

Soil Component Name: RAMONA

Soil Surface Texture: sandy loam

Hydrologic Group: Class B - Moderate infiltration rates. Deep and moderately deep,

moderately well and well drained soils with moderately coarse

textures.

Soil Drainage Class: Well drained

Hydric Status: Not hydric

Corrosion Potential - Uncoated Steel: Moderate

Depth to Bedrock Min: > 0 inches

	Soil Layer Information						
	Воц	ındary		Classit	fication	Saturated hydraulic	
Layer	Upper	Lower	Soil Texture Class	AASHTO Group	Unified Soil	conductivity micro m/sec	Soil Reaction (pH)
1	0 inches	14 inches	sandy loam	Granular materials (35 pct. or less passing No. 200), Silty, or Clayey Gravel and Sand.	COARSE-GRAINED SOILS, Sands, Sands with fines, Clayey sand. COARSE-GRAINED SOILS, Sands, Sands with fines, Silty Sand.	Max: 4 Min: 1.4	Max: 8.4 Min: 6.6
2	14 inches	22 inches	fine sandy loam	Granular materials (35 pct. or less passing No. 200), Silty, or Clayey Gravel and Sand.	COARSE-GRAINED SOILS, Sands, Sands with fines, Clayey sand. COARSE-GRAINED SOILS, Sands, Sands with fines, Silty Sand.	Max: 4 Min: 1.4	Max: 8.4 Min: 6.6
3	22 inches	68 inches	sandy clay loam	Granular materials (35 pct. or less passing No. 200), Silty, or Clayey Gravel and Sand.	COARSE-GRAINED SOILS, Sands, Sands with fines, Clayey sand. COARSE-GRAINED SOILS, Sands, Sands with fines, Silty Sand.	Max: 4 Min: 1.4	Max: 8.4 Min: 6.6

	Soil Layer Information						
	Bou	ndary		Classification		Saturated hydraulic	
Layer	Upper	Lower	Soil Texture Class	AASHTO Group	Unified Soil	conductivity micro m/sec	
4	68 inches	74 inches	gravelly sandy loam	Granular materials (35 pct. or less passing No. 200), Silty, or Clayey Gravel and Sand.	COARSE-GRAINED SOILS, Sands, Sands with fines, Clayey sand. COARSE-GRAINED SOILS, Sands, Sands with fines, Silty Sand.	Max: 4 Min: 1.4	Max: 8.4 Min: 6.6

Soil Map ID: 2

Soil Component Name: GREENFIELD

Soil Surface Texture: sandy loam

Hydrologic Group: Class B - Moderate infiltration rates. Deep and moderately deep,

moderately well and well drained soils with moderately coarse

textures.

Soil Drainage Class: Well drained

Hydric Status: Not hydric

Corrosion Potential - Uncoated Steel: Low

Depth to Bedrock Min: > 0 inches

Depth to Watertable Min: > 0 inches

	Soil Layer Information						
	Bou	ındary		Classification Saturated hydraulic conductivity so micro m/sec (pt			
Layer	Upper	Lower	Soil Texture Class			Soil Reaction (pH)	
1	0 inches	25 inches	sandy loam	Granular materials (35 pct. or less passing No. 200), Silty, or Clayey Gravel and Sand.	COARSE-GRAINED SOILS, Sands, Sands with fines, Silty Sand.	Max: 42 Min: 14	Max: 8.4 Min: 6.6

	Soil Layer Information						
	Bou	ındary		Classification		Saturated hydraulic	
Layer	Upper	Lower	Soil Texture Class	AASHTO Group	Unified Soil	conductivity micro m/sec	Soil Reaction (pH)
2	25 inches	42 inches	fine sandy loam	Granular materials (35 pct. or less passing No. 200), Silty, or Clayey Gravel and Sand.	COARSE-GRAINED SOILS, Sands, Sands with fines, Silty Sand.	Max: 42 Min: 14	Max: 8.4 Min: 6.6
3	42 inches	59 inches	loam	Granular materials (35 pct. or less passing No. 200), Silty, or Clayey Gravel and Sand.	COARSE-GRAINED SOILS, Sands, Sands with fines, Silty Sand.	Max: 42 Min: 14	Max: 8.4 Min: 6.6
4	59 inches	72 inches	stratified loamy sand to sandy loam	Granular materials (35 pct. or less passing No. 200), Silty, or Clayey Gravel and Sand.	COARSE-GRAINED SOILS, Sands, Sands with fines, Silty Sand.	Max: 42 Min: 14	Max: 8.4 Min: 6.6

Soil Map ID: 3

Soil Component Name: EXETER

Soil Surface Texture: sandy loam

Hydrologic Group: Class B - Moderate infiltration rates. Deep and moderately deep,

moderately well and well drained soils with moderately coarse

textures.

Soil Drainage Class: Well drained

Hydric Status: Not hydric

Corrosion Potential - Uncoated Steel: High

Depth to Bedrock Min: > 0 inches

	Soil Layer Information						
	Bou	ındary		Classification		Saturated hydraulic	
Layer	Upper	Lower	Soil Texture Class	AASHTO Group	Unified Soil	conductivity	Soil Reaction (pH)
1	0 inches	16 inches	sandy loam	Silt-Clay Materials (more than 35 pct. passing No. 200), Silty Soils.	FINE-GRAINED SOILS, Silts and Clays (liquid limit less than 50%), silt.	Max: 4 Min: 1.4	Max: 8.4 Min: 7.4
2	16 inches	37 inches	sandy clay loam	Silt-Clay Materials (more than 35 pct. passing No. 200), Silty Soils.	FINE-GRAINED SOILS, Silts and Clays (liquid limit less than 50%), silt.	Max: 4 Min: 1.4	Max: 8.4 Min: 7.4
3	37 inches	50 inches	indurated	Silt-Clay Materials (more than 35 pct. passing No. 200), Silty Soils.	FINE-GRAINED SOILS, Silts and Clays (liquid limit less than 50%), silt.	Max: 4 Min: 1.4	Max: 8.4 Min: 7.4
4	50 inches	59 inches	stratified sandy loam to silt loam	Silt-Clay Materials (more than 35 pct. passing No. 200), Silty Soils.	FINE-GRAINED SOILS, Silts and Clays (liquid limit less than 50%), silt.	Max: 4 Min: 1.4	Max: 8.4 Min: 7.4

Soil Map ID: 4

Soil Component Name: EXETER

Soil Surface Texture: sandy loam

Hydrologic Group: Class C - Slow infiltration rates. Soils with layers impeding downward

movement of water, or soils with moderately fine or fine textures.

Soil Drainage Class: Well drained

Hydric Status: Not hydric

Corrosion Potential - Uncoated Steel: High

Depth to Bedrock Min: > 0 inches

			Soil Layer	Information			
	Bou	ındary		Classification		Saturated hydraulic	
Layer	Upper	Lower	Soil Texture Class	AASHTO Group	Unified Soil	conductivity micro m/sec	Soil Reaction (pH)
1	0 inches	16 inches	sandy loam	Silt-Clay Materials (more than 35 pct. passing No. 200), Silty Soils.	FINE-GRAINED SOILS, Silts and Clays (liquid limit less than 50%), silt.	Max: 4 Min: 1.4	Max: 8.4 Min: 7.4
2	16 inches	37 inches	sandy clay loam	Silt-Clay Materials (more than 35 pct. passing No. 200), Silty Soils.	FINE-GRAINED SOILS, Silts and Clays (liquid limit less than 50%), silt.	Max: 4 Min: 1.4	Max: 8.4 Min: 7.4
3	37 inches	50 inches	indurated	Silt-Clay Materials (more than 35 pct. passing No. 200), Silty Soils.	FINE-GRAINED SOILS, Silts and Clays (liquid limit less than 50%), silt.	Max: 4 Min: 1.4	Max: 8.4 Min: 7.4
4	50 inches	59 inches	stratified sandy loam to silt loam	Silt-Clay Materials (more than 35 pct. passing No. 200), Silty Soils.	FINE-GRAINED SOILS, Silts and Clays (liquid limit less than 50%), silt.	Max: 4 Min: 1.4	Max: 8.4 Min: 7.4

Soil Map ID: 5

Soil Component Name: HANFORD

Soil Surface Texture: coarse sandy loam

Hydrologic Group: Class B - Moderate infiltration rates. Deep and moderately deep,

moderately well and well drained soils with moderately coarse

textures.

Soil Drainage Class: Somewhat excessively drained

Hydric Status: Not hydric

Corrosion Potential - Uncoated Steel: Low

Depth to Bedrock Min: > 0 inches

	Soil Layer Information						
	Воц	ındary		Classi	fication	Saturated hydraulic	
Layer	Upper	Lower	Soil Texture Class	AASHTO Group	Unified Soil	conductivity micro m/sec	Soil Reaction (pH)
1	0 inches	7 inches	coarse sandy loam	Silt-Clay Materials (more than 35 pct. passing No. 200), Silty Soils.	COARSE-GRAINED SOILS, Sands, Sands with fines, Silty Sand.	Max: 141 Min: 42	Max: 7.8 Min: 5.6
2	7 inches	40 inches	fine sandy loam	Silt-Clay Materials (more than 35 pct. passing No. 200), Silty Soils.	COARSE-GRAINED SOILS, Sands, Sands with fines, Silty Sand.	Max: 141 Min: 42	Max: 7.8 Min: 5.6
3	40 inches	59 inches	stratified loamy sand to coarse sandy loam	Silt-Clay Materials (more than 35 pct. passing No. 200), Silty Soils.	COARSE-GRAINED SOILS, Sands, Sands with fines, Silty Sand.	Max: 141 Min: 42	Max: 7.8 Min: 5.6

Soil Map ID: 6

Soil Component Name: **PACHAPPA**

Soil Surface Texture: fine sandy loam

Class B - Moderate infiltration rates. Deep and moderately deep, moderately well and well drained soils with moderately coarse Hydrologic Group:

textures.

Soil Drainage Class: Well drained

Hydric Status: Not hydric

Corrosion Potential - Uncoated Steel: Low

Depth to Bedrock Min: > 0 inches

	Soil Layer Information						
	Bou	ındary		Classification		Saturated hydraulic	
Layer	Upper	Lower	Soil Texture Class	AASHTO Group	Unified Soil	conductivity micro m/sec	
1	0 inches	20 inches	fine sandy loam	Silt-Clay Materials (more than 35 pct. passing No. 200), Silty Soils.	FINE-GRAINED SOILS, Silts and Clays (liquid limit less than 50%), Lean Clay	Max: 14 Min: 4	Max: 7.8 Min: 6.6
2	20 inches	62 inches	loam	Silt-Clay Materials (more than 35 pct. passing No. 200), Silty Soils.	FINE-GRAINED SOILS, Silts and Clays (liquid limit less than 50%), Lean Clay	Max: 14 Min: 4	Max: 7.8 Min: 6.6

LOCAL / REGIONAL WATER AGENCY RECORDS

EDR Local/Regional Water Agency records provide water well information to assist the environmental professional in assessing sources that may impact ground water flow direction, and in forming an opinion about the impact of contaminant migration on nearby drinking water wells.

WELL SEARCH DISTANCE INFORMATION

DATABASE SEARCH DISTANCE (miles)

Federal USGS 1.000

Federal FRDS PWS Nearest PWS within 1 mile

State Database 1.000

FEDERAL USGS WELL INFORMATION

MAP ID	WELL ID	LOCATION FROM TP
A1	USGS40000138620	1/4 - 1/2 Mile SW
C7	USGS40000138614	1/4 - 1/2 Mile SW
D11	USGS40000138615	1/2 - 1 Mile ESE
E18	USGS40000138695	1/2 - 1 Mile NE
19	USGS40000138621	1/2 - 1 Mile East

FEDERAL FRDS PUBLIC WATER SUPPLY SYSTEM INFORMATION

MAP ID WELL ID LOCATION FROM TP

FEDERAL FRDS PUBLIC WATER SUPPLY SYSTEM INFORMATION

MAP ID WELL ID LOCATION FROM TP

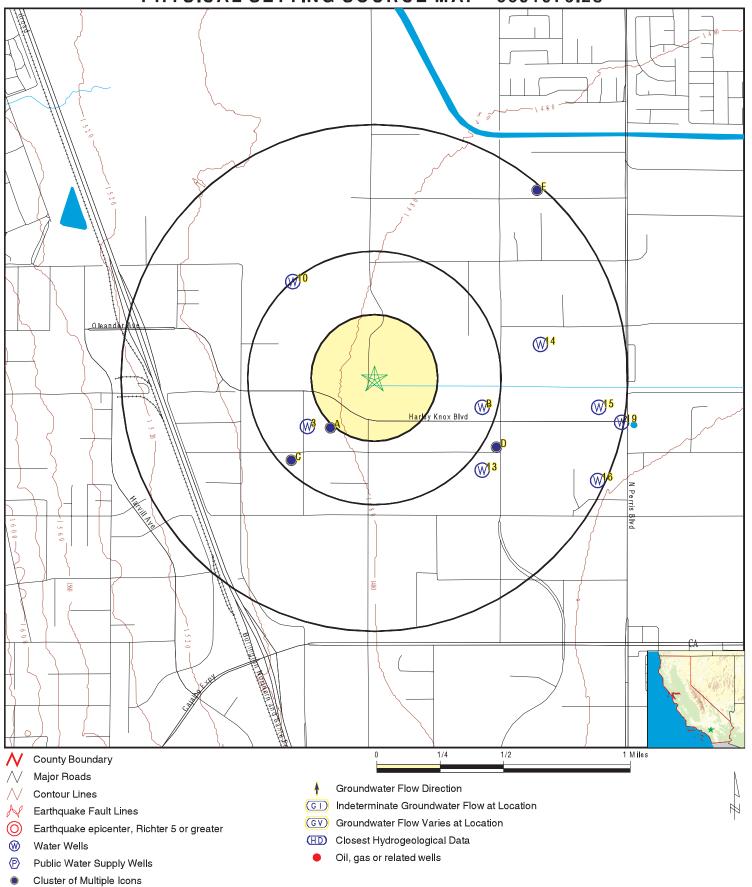
No PWS System Found

Note: PWS System location is not always the same as well location.

STATE DATABASE WELL INFORMATION

MAP ID	WELL ID	LOCATION FROM TP
	CAUSGSN00003468	1/4 - 1/2 Mile SW
3	CADWR900005915	1/4 - 1/2 Mile SW
B4	CADWR0000025427	1/4 - 1/2 Mile ESE
B5	CADWR0000017765	1/4 - 1/2 Mile ESE
C6	CADWR900005902	1/4 - 1/2 Mile SW
C8	CAUSGSN00002987	1/4 - 1/2 Mile SW
C9	CADWR0000037413	1/4 - 1/2 Mile SW
10	CADWR0000027443	1/4 - 1/2 Mile NW
D12	CAUSGSN00010020	1/2 - 1 Mile ESE
13	CADWR0000029072	1/2 - 1 Mile SE
14	CADWR0000035309	1/2 - 1 Mile ENE
15	CADWR0000026893	1/2 - 1 Mile East
16	4814	1/2 - 1 Mile ESE
E17	CAUSGSN00010109	1/2 - 1 Mile NE

PHYSICAL SETTING SOURCE MAP - 6691976.2s



SITE NAME: Heacock Parking Lot
ADDRESS: Heacock St/Perris Valley Channel
Moreno Valley CA 92551

LAT/LONG: 33.859783 / 117.2434 CLIENT: CASC Engineering and Consulting CONTACT: Chris Sidor

INQUIRY#: 6691976.2s

October 06, 2021 1:50 pm DATE:

GEOCHECK®- PHYSICAL SETTING SOURCE MAP FINDINGS

Map ID Direction Distance

Elevation Database EDR ID Number

A1 SW

FED USGS USGS40000138620

1/4 - 1/2 Mile Higher

Organization ID: USGS-CA

Organization Name: USGS California Water Science Center

Monitor Location: 004S004W01A001S Well Type: 18070202 Description: Not Reported HUC: Drainage Area: Not Reported Drainage Area Units: Not Reported Contrib Drainage Area: Not Reported Contrib Drainage Area Unts: Not Reported

Aquifer: California Coastal Basin aquifers

Formation Type: Not Reported Aquifer Type: Not Reported Construction Date: Not Reported Well Depth: Not Reported Well Depth Units: Not Reported Well Hole Depth: Not Reported

Well Hole Depth Units: Not Reported

A2 SW CA WELLS CAUSGSN00003468

1/4 - 1/2 Mile Higher

1/4 - 1/2 Mile Higher

State Well #:Not ReportedStation ID:48246Well Name:EMWD12471Basin Name:San JacintoWell Use:IrrigationWell Type:Single WellWell Depth:0Well Completion Rpt #:Not Reported

well Depth. 0 Well Completion Kpt #. Not Reported

B4 ESE

1/4 - 1/2 Mile Lower

Lower

C6 SW CA WELLS CADWR900005902

1/4 - 1/2 Mile Higher

> State Well #: Not Reported 48247 Station ID: Well Name: EMWD12474 Basin Name: San Jacinto Well Use: Irrigation Well Type: Single Well Well Depth: 0 Well Completion Rpt #: Not Reported

CA WELLS

CADWR0000025427

GEOCHECK®- PHYSICAL SETTING SOURCE MAP FINDINGS

Map ID Direction Distance

Elevation Database EDR ID Number

C7 SW

FED USGS USGS40000138614

1/4 - 1/2 Mile Higher

Organization ID: USGS-CA

Organization Name: USGS California Water Science Center

Monitor Location: 004S004W01G001S Well Type: 18070202 Description: Not Reported HUC: Drainage Area: Not Reported Drainage Area Units: Not Reported Contrib Drainage Area: Not Reported Contrib Drainage Area Unts: Not Reported

Aquifer: California Coastal Basin aquifers

Formation Type: Not Reported Aquifer Type: Not Reported Construction Date: Not Reported Well Depth: Not Reported Well Depth Units: Not Reported Well Hole Depth: Not Reported

Well Hole Depth Units: Not Reported

C8
SW
CA WELLS CAUSGSN00002987

1/4 - 1/2 Mile Higher

C9
SW
CA WELLS CADWR0000037413

SW 1/4 - 1/2 Mile Higher

10
NW
CA WELLS CADWR0000027443
1/4 - 1/2 Mile

Higher

Contrib Drainage Area Unts:

1/2 - 1 Mile Lower

Organization ID: USGS-CA

 Organization Name:
 USGS California Water Science Center

 Monitor Location:
 004S003W06C001S
 Type:
 Well

 Description:
 Not Reported
 HUC:
 18070202

 Drainage Area:
 Not Reported
 Drainage Area Units:
 Not Reported

Contrib Drainage Area: Not Reported

Aquifer:California Coastal Basin aquifersFormation Type:Not ReportedAquifer Type:Not ReportedConstruction Date:Not ReportedWell Depth:Not ReportedWell Depth Units:Not ReportedWell Hole Depth:Not Reported

Well Hole Depth Units: Not Reported

Not Reported

GEOCHECK®-PHYSICAL SETTING SOURCE MAP FINDINGS

Distance Elevation			Database	EDR ID Number
012 ESE /2 - 1 Mile .ower			CA WELLS	CAUSGSN00010020
3 SE //2 - 1 Mile Lower			CA WELLS	CADWR0000029072
4 :NE /2 - 1 Mile .ower			CA WELLS	CADWR0000035309
15 East 1/2 - 1 Mile Lower			CA WELLS	CADWR0000026893
6 SSE /2 - 1 Mile .ower			CA WELLS	4814
Seq: Frds no: District: System no: Source nam: Latitude: Precision: Comment 1: Comment 3: Comment 5: Comment 7:	4814 3310700002 14 3310700 WELL 06 - ABANDONED 335114.0 2 Not Reported Not Reported Not Reported Not Reported Not Reported Not Reported	Prim sta c: County: User id: Water type: Station ty: Longitude: Status: Comment 2: Comment 4: Comment 6:	04S/03W-0 33 WAT G WELL/AME 1171338.0 AB Not Reporte Not Reporte	NT ed ed
System no: Hqname: City: Zip: Pop serv: Area serve:	3310700 MARCH AFB MARCH AFB 92518 8186 MARCH AFB	System nam: Address: State: Zip ext: Connection:	March Afb 722 CES/C CA Not Reporte 2348	C 840 MACDILL,BLD250

E17
NE
1/2 - 1 Mile
Higher

CA WELLS
CAUSGSN00010109

GEOCHECK®-PHYSICAL SETTING SOURCE MAP FINDINGS

Map ID Direction Distance

Elevation Database EDR ID Number

E18
NE
1/2 - 1 Mile
FED USGS USGS40000138695

1/2 - 1 Mile Higher

Organization ID: USGS-CA

USGS California Water Science Center Organization Name: Monitor Location: 003S003W31B001S Well Type: HUC: 18070202 Description: Not Reported Drainage Area: Not Reported Drainage Area Units: Not Reported Contrib Drainage Area: Not Reported Contrib Drainage Area Unts: Not Reported

Aquifer: California Coastal Basin aquifers

Formation Type: Not Reported Aquifer Type: Not Reported

Construction Date: Not Reported Well Depth: 350

Well Depth Units: ft Well Hole Depth: Not Reported

Well Hole Depth Units: Not Reported

19
East FED USGS USGS40000138621
1/2 - 1 Mile

Lower

Organization ID: USGS-CA

USGS California Water Science Center Organization Name: Monitor Location: 004S003W06A003S Type: Well Description: HUC: 18070202 Not Reported Drainage Area: Not Reported Drainage Area Units: Not Reported Contrib Drainage Area: Not Reported Contrib Drainage Area Unts: Not Reported

Aquifer: California Coastal Basin aquifers

Formation Type: Not Reported Aquifer Type: Not Reported Construction Date: Not Reported Well Depth: Not Reported Well Depth Units: Not Reported Well Hole Depth: Not Reported

Well Hole Depth Units: Not Reported

GEOCHECK®- PHYSICAL SETTING SOURCE MAP FINDINGS RADON

AREA RADON INFORMATION

State Database: CA Radon

Radon Test Results

Zipcode	Num Tests	> 4 pCi/L
92551	4	0

Federal EPA Radon Zone for RIVERSIDE County: 2

Note: Zone 1 indoor average level > 4 pCi/L.

: Zone 2 indoor average level >= 2 pCi/L and <= 4 pCi/L.

: Zone 3 indoor average level < 2 pCi/L.

Federal Area Radon Information for RIVERSIDE COUNTY, CA

Number of sites tested: 12

Area	Average Activity	% <4 pCi/L	% 4-20 pCi/L	% >20 pCi/L
Living Area - 1st Floor	0.117 pCi/L	100%	0%	0%
Living Area - 2nd Floor Basement	0.450 pCi/L 1.700 pCi/L	100% 100%	0% 0%	0% 0%

PHYSICAL SETTING SOURCE RECORDS SEARCHED

TOPOGRAPHIC INFORMATION

USGS 7.5' Digital Elevation Model (DEM)

Source: United States Geologic Survey

EDR acquired the USGS 7.5' Digital Elevation Model in 2002 and updated it in 2006. The 7.5 minute DEM corresponds to the USGS 1:24,000- and 1:25,000-scale topographic quadrangle maps. The DEM provides elevation data with consistent elevation units and projection.

Current USGS 7.5 Minute Topographic Map Source: U.S. Geological Survey

HYDROLOGIC INFORMATION

Flood Zone Data: This data was obtained from the Federal Emergency Management Agency (FEMA). It depicts 100-year and 500-year flood zones as defined by FEMA. It includes the National Flood Hazard Layer (NFHL) which incorporates Flood Insurance Rate Map (FIRM) data and Q3 data from FEMA in areas not covered by NFHL.

Source: FEMA

Telephone: 877-336-2627

Date of Government Version: 2003, 2015

NWI: National Wetlands Inventory. This data, available in select counties across the country, was obtained by EDR in 2002, 2005 and 2010 from the U.S. Fish and Wildlife Service.

State Wetlands Data: Wetland Inventory Source: Department of Fish and Wildlife

Telephone: 916-445-0411

HYDROGEOLOGIC INFORMATION

AQUIFLOW^R Information System

Source: EDR proprietary database of groundwater flow information

EDR has developed the AQUIFLOW Information System (AIS) to provide data on the general direction of groundwater flow at specific points. EDR has reviewed reports submitted to regulatory authorities at select sites and has extracted the date of the report, hydrogeologically determined groundwater flow direction and depth to water table information.

GEOLOGIC INFORMATION

Geologic Age and Rock Stratigraphic Unit

Source: P.G. Schruben, R.E. Arndt and W.J. Bawiec, Geology of the Conterminous U.S. at 1:2,500,000 Scale - A digital representation of the 1974 P.B. King and H.M. Beikman Map, USGS Digital Data Series DDS - 11 (1994).

STATSGO: State Soil Geographic Database

Source: Department of Agriculture, Natural Resources Conservation Service (NRCS)

The U.S. Department of Agriculture's (USDA) Natural Resources Conservation Service (NRCS) leads the national Conservation Soil Survey (NCSS) and is responsible for collecting, storing, maintaining and distributing soil survey information for privately owned lands in the United States. A soil map in a soil survey is a representation of soil patterns in a landscape. Soil maps for STATSGO are compiled by generalizing more detailed (SSURGO) soil survey maps.

SSURGO: Soil Survey Geographic Database

Source: Department of Agriculture, Natural Resources Conservation Service (NRCS)

Telephone: 800-672-5559

SSURGO is the most detailed level of mapping done by the Natural Resources Conservation Service, mapping scales generally range from 1:12,000 to 1:63,360. Field mapping methods using national standards are used to construct the soil maps in the Soil Survey Geographic (SSURGO) database. SSURGO digitizing duplicates the original soil survey maps. This level of mapping is designed for use by landowners, townships and county natural resource planning and management.

PHYSICAL SETTING SOURCE RECORDS SEARCHED

LOCAL / REGIONAL WATER AGENCY RECORDS

FEDERAL WATER WELLS

PWS: Public Water Systems

Source: EPA/Office of Drinking Water

Telephone: 202-564-3750

Public Water System data from the Federal Reporting Data System. A PWS is any water system which provides water to at least 25 people for at least 60 days annually. PWSs provide water from wells, rivers and other sources.

PWS ENF: Public Water Systems Violation and Enforcement Data

Source: EPA/Office of Drinking Water

Telephone: 202-564-3750

Violation and Enforcement data for Public Water Systems from the Safe Drinking Water Information System (SDWIS) after August 1995. Prior to August 1995, the data came from the Federal Reporting Data System (FRDS).

USGS Water Wells: USGS National Water Inventory System (NWIS)

This database contains descriptive information on sites where the USGS collects or has collected data on surface water and/or groundwater. The groundwater data includes information on wells, springs, and other sources of groundwater.

OTHER STATE DATABASE INFORMATION

Groundwater Ambient Monitoring & Assessment Program

State Water Resources Control Board

Telephone: 916-341-5577

The GAMA Program is Californias comprehensive groundwater quality monitoring program. GAMA collects data by testing the untreated, raw water in different types of wells for naturally-occurring and man-made chemicals. The GAMA data includes Domestic, Monitoring and Municipal well types from the following sources, Department of Water Resources, Department of Heath Services, EDF, Agricultural Lands, Lawrence Livermore National Laboratory, Department of Pesticide Regulation, United States Geological Survey, Groundwater Ambient Monitoring and Assessment Program and Local Groundwater Projects.

Water Well Database

Source: Department of Water Resources

Telephone: 916-651-9648

California Drinking Water Quality Database Source: Department of Public Health

Telephone: 916-324-2319

The database includes all drinking water compliance and special studies monitoring for the state of California since 1984. It consists of over 3,200,000 individual analyses along with well and water system information.

California Oil and Gas Well Locations

Source: Dept of Conservation, Geologic Energy Management Division

Telephone: 916-323-1779

Oil and Gas well locations in the state.

California Earthquake Fault Lines

Source: California Division of Mines and Geology

The fault lines displayed on EDR's Topographic map are digitized quaternary fault lines prepared in 1975 by the United State Geological Survey. Additional information (also from 1975) regarding activity at specific fault lines comes from California's Preliminary Fault Activity Map prepared by the California Division of Mines and Geology.

RADON

State Database: CA Radon

Source: Department of Public Health

Telephone: 916-210-8558 Radon Database for California

PHYSICAL SETTING SOURCE RECORDS SEARCHED

Area Radon Information

Source: USGS

Telephone: 703-356-4020

The National Radon Database has been developed by the U.S. Environmental Protection Agency

(USEPA) and is a compilation of the EPA/State Residential Radon Survey and the National Residential Radon Survey. The study covers the years 1986 - 1992. Where necessary data has been supplemented by information collected at

private sources such as universities and research institutions.

EPA Radon Zones Source: EPA

Telephone: 703-356-4020

Sections 307 & 309 of IRAA directed EPA to list and identify areas of U.S. with the potential for elevated indoor

radon levels.

OTHER

Airport Landing Facilities: Private and public use landing facilities

Source: Federal Aviation Administration, 800-457-6656

Epicenters: World earthquake epicenters, Richter 5 or greater

Source: Department of Commerce, National Oceanic and Atmospheric Administration

California Earthquake Fault Lines: The fault lines displayed on EDR's Topographic map are digitized quaternary fault lines, prepared in 1975 by the United State Geological Survey. Additional information (also from 1975) regarding activity at specific fault lines comes from California's Preliminary Fault Activity Map prepared by the California Division of Mines and Geology.

STREET AND ADDRESS INFORMATION

© 2015 TomTom North America, Inc. All rights reserved. This material is proprietary and the subject of copyright protection and other intellectual property rights owned by or licensed to Tele Atlas North America, Inc. The use of this material is subject to the terms of a license agreement. You will be held liable for any unauthorized copying or disclosure of this material.